

Attachments Booklet

Part 1

Ordinary Meeting of Council Monday 21 August 2017

Includes PE1, PE2, PE3 and PE4

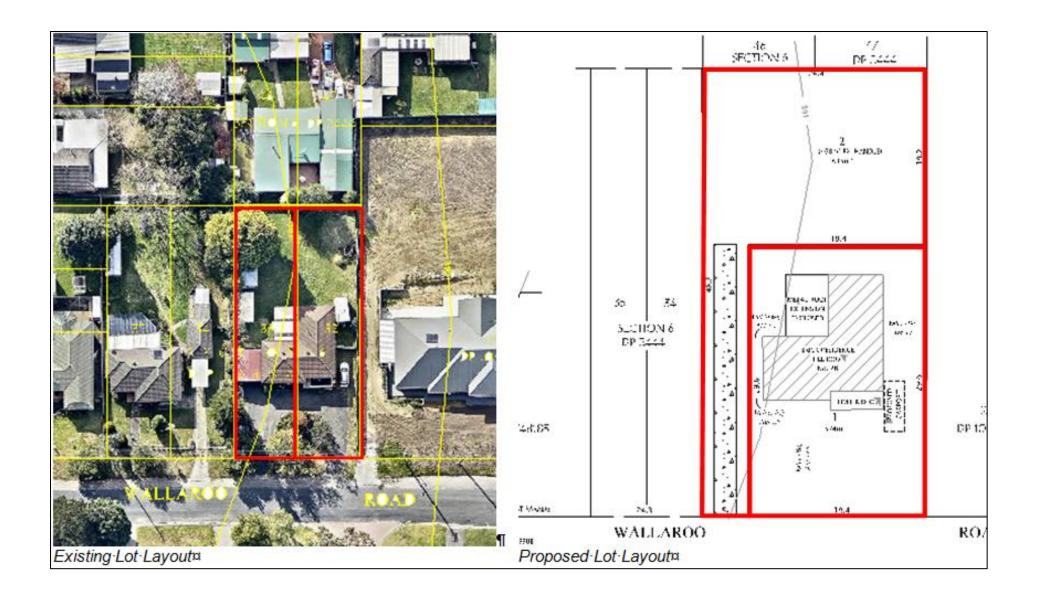


PE1 Attachments

1. Existing and proposed Lot layout.

Monday 21 August 2017

PE1 – Development Application No. 010.2016.00000323.001 Two (2) lot subdivision at 26 Wallaroo Road Buxton



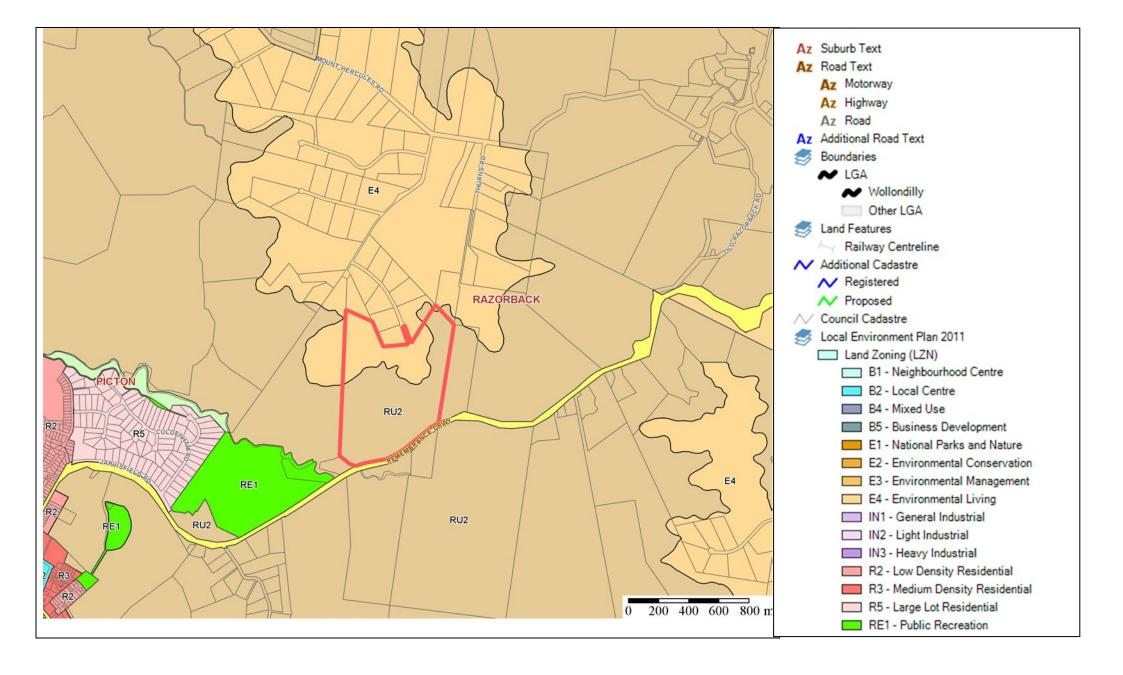


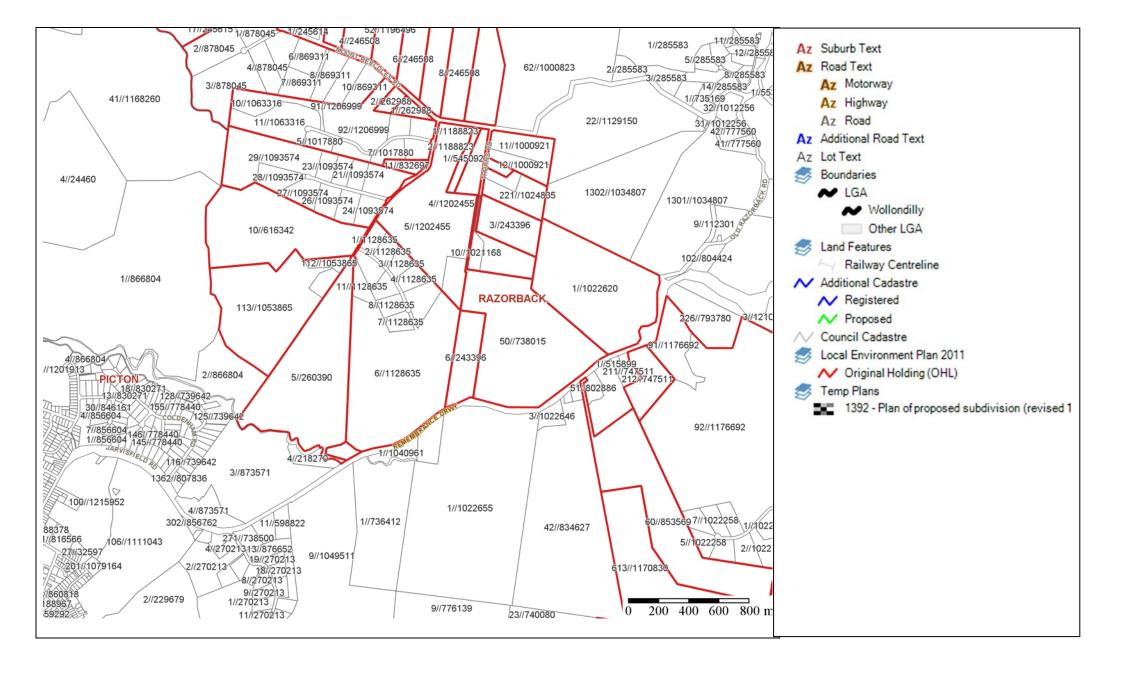
PE2 Attachments

- 1. Map showing zoning of subject land
- 2. Map showing Original Holding Lot outlined in red
- 3. Assessment of the proposal against Wollondilly Growth Management Strategy 2011
- 4. Letter from the Proponent dated 30 May 2017

Monday 21 August 2017

PE2 – Request for Council to prepare a Planning Proposal – 11 Westminster Place, Razorback





Vou Baliau Birastian			
Key Policy Direction	Comment al Policies		
P1 All land use proposals need to be consistent with the key Policy Directions and Assessment Criteria contained within the GMS in order to be supported by Council.	The proposal would not be consistent with the key policy directions in the GMS, in particular the policy directions 5, 10, 19 and 22.		
P2 All land use proposals need to be compatible with the concept and vision of "Rural Living" (defined in Chapter 2 of the GMS).	The proposal is to enable a five lot subdivision. The minimum lot size for the site is 4ha, so future lots will appear rural in nature; however it will not achieve the desired density and planned character of the locality.		
P3 All Council decisions on land use proposals shall consider the outcomes of community engagement.	The community has not yet been consulted with in regards to the Proposal to include a specific local provision to enable the subdivision of the site. Consultation would be undertaken in accordance with the Act if Council decided to pursue the Planning Proposal.		
	It should be noted that all landowners were consulted with on the previous LEP Amendment which corrected the original holding mapping errors which ultimately led to the subdivision application being refused and no responses were received.		
P4 The personal financial circumstances of landowners are not relevant planning considerations for Council in making decisions on land use proposals.	g landowner has not been given consideration in		
P5 Council is committed to the principle of appropriate growth for each of our towns and villages. Each of our settlements has differing characteristics and differing capacities to accommodate different levels and types of growth (due to locational	further five lot subdivision in this lot would be contrary to this policy direction and would be inconsistent with the desired character of the area that was identified in rural lands study.		
attributes, infrastructure limitations, geophysical constraints, market forces etc.).	, i		
Housir	ng Policies		
P6 Council will plan for adequate housing			

Rey Policy Directions P11, P12, P13 and P14 are not applicable to this planning proposal. The subject land is not with the Macarthur South area. Macarthur South Policies Key Policy Directions P11, P12, P13 and P14 are not applicable to this planning proposal. The subject land is not with the Macarthur South area. Employment P06 deliver positive local and regional employment lands to be in different types of employment lands to be in different types of employment lands so rouse in a time the subject in a timely manner without imposing unsustainable burdens on Council or the services and infrastructure more efficient and valued our existing population centres. The proposal would result in an increase in dwelling density than is desired in the area. The proposal would result in an increase in dwelling density than is desired in the area. The proposal would result in an increase in dwelling density than is desired in the area. The proposal would result in an increase in dwelling density than is desired in the area. The proposal would result in an increase in dwelling density on the site than what is currently enabled by the LEP controls. The proposal would result in the desired density on the site than what is currently enabled by the LEP controls. The proposal would result in the desired density for the site potentially being exceeded by 50%. As this growth would not be located adjacent to any town centre or village the proposal would result in the desired density for the site potentially being exceeded by 50%. As this growth would not be located adjacent to any town centre or village the proposal would result in the desired density for the site potentially being exceeded by 50%. As this growth would not be located adjacent to any town centre or village the proposal would result in the desired density for the site potentially being exceeded by 50%. As this growth would not		
Industry Loss of assist housing diversity and affordability so that Wollondilly can better accommodate the housing needs of its different community members and household types. P9 Dwelling densities, where possible and environmentally acceptable, should be higher in proximity to centres and lower on the edges of towns (on the "rural fringe"). P10 Council will focus on the majority of new housing being located within or immediately adjacent to its existing towns and villages. P10 Council will focus on the majority of new housing being located within or immediately adjacent to its existing towns and villages. Macarthur South Policies Macarthur South Policies		
affordability so that Wollondilly can better accommodate the housing needs of its different community members and household types. P9 Dwelling densities, where possible and environmentally acceptable, should be higher in proximity to centres and lower on the edges of towns (on the "rural fringe"). P10 Council will focus on the majority of new housing being located within or immediately adjacent to its existing towns and villages. Macarthur South Policies Macarthur South Policies Macarthur South Policies Melling the proposal would result in an increase in dwelling density than is desired in the area, however it would not occur within a town centre as desired by this policy direction. The proposal would result in an increase in housing density on the site than what is currently enabled by the LEP controls. The proposal would result in an increase in housing density on the site than what is currently enabled by the LEP controls. The proposal would result in an increase in housing density on the site than what is currently enabled by the LEP controls. The proposal would result in an increase in housing density than is desired in the area, however it would not occur within a town centre as desired by this policy direction. The proposal would result in an increase in the area, however it would not occur within a town centre as desired by this policy direction. The proposal would result in an increase in housing density on the site than what is currently enabled by the LEP controls. The proposal would result in an increase in housing density on the site than what is currently enabled by the LEP controls. The proposal would result in an increase in housing density density on the site than what is currently enabled by the LEP controls. The proposal would result in an increase in housing density on the site than what is currently enabled by the LEP controls. The proposal would result in an increase in housing density on the site than what is currently enabled by the LEP controls. The proposal would result in an i	P8 Council will support the delivery of a mix of	The proposal would contribute to housing
commodate the housing needs of its different community members and household types. P9 Dwelling densities, where possible and environmentally acceptable, should be higher in proximity to centres and lower on the edges of towns (on the "rural fringe"). P10 Council will focus on the majority of new housing being located within or immediately adjacent to its existing towns and villages. P10 Council will focus on the majority of new housing being located within or immediately adjacent to its existing towns and villages. P10 Council will plan for new employment and the remployment and is not with the Macarthur South Policies Wacarthur South Policies Key Policy Directions P11, P12, P13 and P14 are not applicable to this planning proposal. The subject land is not with the Macarthur South area. Employment Policies Not applicable. P15 Council will plan for new employment lands and other employment generating initiatives in order to deliver positive local and regional employment lands or be in different locations in recognition of the need to create employment opportunities in different sectors of the economy in appropriate areas. Integrating Growth and Infrastructure P17 Council will not support residential and employment lands growth unless increased infrastructure and servicing demands can be clearly demonstrated as being able to be delivered in a timely manner without imposing unsustainable burdens on Council or the Shire's existing and future community. P18 Council will encourage sustainable growth which supports our existing towns and villages, and makes the provision of services and infrastructure more efficient and viable — this means a greater emphasis on concentrating new housing in and around our existing population centres. P19 Dispersed population growth will be discouraged in favour of growth in, or adjacent to any towold result in an increase in the area. The proposal would result in an increase in housing density of thesi steure is desired by this policy direction. The proposal would result	housing types to assist housing diversity and	variety but only on a small scale. The
P9 Dwelling densities, where possible and environmentally acceptable, should be higher in proximity to centres and lower on the edges of towns (on the "trual fringe"). P10 Council will focus on the majority of new housing being located within or immediately adjacent to its existing towns and villages. P10 Council will focus on the majority of new housing being located within or immediately adjacent to its existing towns and villages. P10 Council will plan for majority of new housing being located within or immediately adjacent to its existing towns and villages. Macarthur South Policies Macarthur South Policies Macarthur South Policies Key Policy Directions P11, P12, P13 and P14 are not applicable to this planning proposal. The subject land is not with the Macarthur South area. Employment Policies Key Policy Directions P11, P12, P13 and P14 are not applicable to this planning proposal. The subject land is not with the Macarthur South area. Employment Policies Not applicable. Not applicable. P15 Council will plan for new employment lands and other employment generating initiatives in order to deliver positive local and regional employment outcomes. P16 Council will plan for different types of employment lands to be in different locations in recognition of the need to create employment appropriate areas. Integrating Growth and Infrastructure P17 Council will not support residential and employment lands growth unless increased infrastructure and servicing demands can be clearly demonstrated as being able to be delivered in a timely manner without imposing unsustainable burdens on Council or the Shire's existing and future community. P18 Council will encourage sustainable growth which supports our existing towns and villages, and makes the provision of services and infrastructure more efficient and viable — this means a greater emphasis on concentrating new housing in and around our existing population centres. P19 Dispersed population growth will be discouraged in favour of growth in, or adjacent	affordability so that Wollondilly can better	possible provision of housing variety would
P9 Dwelling densities, where possible and environmentally acceptable, should be higher in proximity to centres and lower on the edges of towns (on the "tural fringe"). P10 Council will focus on the majority of new housing being located within or immediately adjacent to its existing towns and villages. P10 Council will focus on the majority of new housing being located within or immediately adjacent to its existing towns and villages. P10 Council will sexisting towns and villages. P10 Council will plan for new employment and to the consistent with this policy direction. P10 Council will plan for new employment lands and other employment generating initiatives in order to deliver positive local and regional employment lands to be in different locations in recognition of the need to create employment appropriate areas. P16 Council will plan for different types of employment lands to be in different locations in recognition of the need to create employment appropriate areas. P17 Council will not support residential and employment lands to be in different locations in recognition of the need to create employment opportunities in different sectors of the economy in appropriate areas. P17 Council will not support residential and employment lands to be in different tocations in recognition of the need to create employment opportunities in different sectors of the economy in appropriate areas. P17 Council will not support residential and employment lands to be indifferent tocations in recognition of the need to create employment lands to be indifferent sectors of the economy in appropriate areas. P18 Council will not support residential and employment lands to be indifferent types of employment lands to be indifferent lypes of support so the economy in a threat tructure. P18 Council will encourage sustainable growth which supports our existing towns and villages, and makes the provision of services and infrastructure more efficient and viable – this means a greater emphasis on concentrating new housing in and	accommodate the housing needs of its different	not overcome the impact on rural character
P9 Dwelling densities, where possible and environmentally acceptable, should be higher in proximity to centres and lower on the edges of towns (on the "tural fringe"). P10 Council will focus on the majority of new housing being located within or immediately adjacent to its existing towns and villages. P10 Council will focus on the majority of new housing being located within or immediately adjacent to its existing towns and villages. P10 Council will sexisting towns and villages. P10 Council will plan for new employment and to the consistent with this policy direction. P10 Council will plan for new employment lands and other employment generating initiatives in order to deliver positive local and regional employment lands to be in different locations in recognition of the need to create employment appropriate areas. P16 Council will plan for different types of employment lands to be in different locations in recognition of the need to create employment appropriate areas. P17 Council will not support residential and employment lands to be in different locations in recognition of the need to create employment opportunities in different sectors of the economy in appropriate areas. P17 Council will not support residential and employment lands to be in different tocations in recognition of the need to create employment opportunities in different sectors of the economy in appropriate areas. P17 Council will not support residential and employment lands to be indifferent tocations in recognition of the need to create employment lands to be indifferent sectors of the economy in appropriate areas. P18 Council will not support residential and employment lands to be indifferent types of employment lands to be indifferent lypes of support so the economy in a threat tructure. P18 Council will encourage sustainable growth which supports our existing towns and villages, and makes the provision of services and infrastructure more efficient and viable – this means a greater emphasis on concentrating new housing in and	community members and household types.	in the area.
environmentally acceptable, should be higher in proximity to centres and lower on the edges of towns (on the "rural fringe"). P10 Council will focus on the majority of new housing being located within or immediately adjacent to its existing towns and villages. P10 Council will place within or immediately adjacent to its existing towns and villages. P11 P12 P13 and P14 are not applicable to this planning proposal. The subject land is not with the Macarthur South area. P15 Council will plan for new employment lands and other employment generating initiatives in order to deliver positive local and regional employment ands to be in different locations in recognition of the need to create employment opportunities in different sectors of the economy in appropriate areas. Integrating Growth and employment lands growth unless increased infrastructure and servicing demands can be clearly demonstrated as being able to be delivered in a timely manner without imposing unsustainable burdens on Council or the Shire's existing and future community. P18 Council will encourage sustainable growth which supports our existing towns and villages, and makes the provision of services and infrastructure more efficient and viable – this means a greater emphasis on concentrating new housing in and around our existing population centres. P19 Dispersed population growth will be discouraged in favour of growth in, or adjacent to eccurring on a dispersed basis and not occur within a to accurate and not existing towns and villageen.		The proposal would result in an increase in
proximity to centres and lower on the edges of however it would not occur within a town towns (on the "rural fringe"). P10 Council will focus on the majority of new housing being located within or immediately adjacent to its existing towns and villages. P10 Council will plan for new employment lands and other employment generating initiatives in order to deliver positive local and regional employment outcomes. P16 Council will plan for different types of employment lands to be in different locations in recognition of the need to create employment opportunities in different sectors of the economy in appropriate areas. Integrating Growth and Employment lands and employment lands of the need to create employment opportunities in different sectors of the economy in appropriate areas. Integrating Growth and Infrastructure P17 Council will not support residential and employment lands growth unless increased infrastructure and servicing demands can be delivered in a timely manner without imposing unsustainable burdens on Council or the Shire's existing and future community. P18 Council will encourage sustainable growth which supports our existing towns and villages, and makes the provision of services and infrastructure more efficient and viable – this means a greater emphasis on concentrating new housing in and around our existing population centres. P19 Dispersed population growth will be discouraged in favour of growth in, or adjacent of the proposal would result in the growth occurring on a dispersed basis and not occurring occurring on a dispersed basis and not occurring on a disperse		
P10 Council will focus on the majority of new housing being located within or immediately adjacent to its existing towns and villages. Macarthur South Policies Macarthur South Policies		
P10 Council will focus on the majority of new housing being located within or immediately adjacent to its existing towns and villages. Macarthur South	i i	centre as desired by this policy direction.
housing being located within or immediately adjacent to its existing towns and villages. Application of the mediate of the subject land is not with the Macarthur South area. Applicable to this planning proposal. The subject land is not with the Macarthur South area. Applicable to this planning proposal. The subject land is not with the Macarthur South area. Applicable to this planning proposal. The subject land is not with the Macarthur South area. Applicable to this planning proposal. The subject land is not with the Macarthur South area. Applicable to this planning proposal. The subject land is not with the Macarthur South area. Applicable to this planning proposal. The subject land is not with the Macarthur South area. Applicable to this planning proposal. The subject land is not with the Macarthur South area. Applicable to this planning proposal. The subject land is not with the Macarthur South area. Applicable to this planning proposal. The subject land is not with the Macarthur South area. Applicable to the proposal would result in the desired density for the site potentially being exceeded by 50%. As this growth would not be located adjacent to any town to be located adjacent to any town the site potentially being exceeded by 50%. As this growth would not be located adjacent to any town the this policy direction. Applicable to proposal would result in the desired density for the site potentially being exceeded by 50%. As this growth would not be located danjacent to applicable to be delivered in a timely manner without imposing unsustainable burdens on Council or the Shire's existing and future community. Applicable to be delivered in a timely manner without imposing unsustainable burdens on Council or the Shire's existing and future community. Applicable to be delivered in a timely manner without imposing unsustainable burdens on Council or the Shire's existing and future community. Applicable to be delivered in a timely manner without imposing unsustainable burdens on Cou		
adjacent to its existing towns and villages. Currently enabled by the LEP controls. The proposal would result in the desired density for the site potentially being exceeded by 50%. As this growth would not be located adjacent to any town centre or village the proposal would not be consistent with this policy direction. Macarthur South Policies Key Policy Directions P11, P12, P13 and P14 are not applicable to this planning proposal. The subject land is not with the Macarthur South area. Employment Policies P15 Council will plan for new employment lands and other employment generating initiatives in order to deliver positive local and regional employment outcomes. P16 Council will plan for different types of employment lands to be in different types of employment lands to be in different locations in recognition of the need to create employment opportunities in different sectors of the economy in appropriate areas. Integrating Growth and Infrastructure P17 Council will not support residential and employment lands growth unless increased infrastructure and servicing demands can be clearly demonstrated as being able to be delivered in a timely manner without imposing unsustainable burdens on Council or the Shire's existing and future community. P18 Council will encourage sustainable growth which supports our existing towns and villages, and makes the provision of services and infrastructure more efficient and viable — this means a greater emphasis on concentrating new housing in and around our existing population centre. The proposal would result in the desired density for the site potentially being exceded by 50%. As this growth would not be located adjacent to any town centres or illage the proposal would result in the growth occurring on a dispersed basis and not		
macarthur South Policies Macarthur South Policies Key Policy Directions P11, P12, P13 and P14 are not applicable to this planning proposal. The subject land is not with the Macarthur South area. Employment Policies Key Policy Directions P11, P12, P13 and P14 are not applicable to this planning proposal. The subject land is not with the Macarthur South area. Employment Policies Not applicable. Not applicable. Not applicable. Not applicable. Not applicable. Not applicable. In degrating Growth and Infrastructure P16 Council will plan for different types of employment lands to be in different locations in recognition of the need to create employment appropriate areas. Integrating Growth and Infrastructure P17 Council will not support residential and employment lands growth unless increased infrastructure and servicing demands can be clearly demonstrated as being able to be delivered in a timely manner without imposing unsustainable burdens on Council or the Shire's existing and future community. P18 Council will encourage sustainable growth which supports our existing towns and villages, and makes the provision of services and infrastructure more efficient and viable — this means a greater emphasis on concentrating new housing in and around our existing population centres. P19 Dispersed population growth will be discouraged in favour of growth in, or adjacent or villagers and infrastructure in the growth occurring on a dispersed basis and not occurring on a dispe		
density for the site potentially being exceeded by 50%. As this growth would not be located adjacent to any town centre or village the proposal would not be consistent with this policy direction. Macarthur South Policies	dajacent to he existing towns and villages.	
exceeded by 50%. As this growth would not be located adjacent to any town centre or village the proposal would not be consistent with this policy direction. Macarthur South Policies Key Policy Directions P11, P12, P13 and P14 are not applicable to this planning proposal. The subject land is not with the Macarthur South area. Employment Policies P15 Council will plan for new employment lands and other employment generating initiatives in order to deliver positive local and regional employment outcomes. P16 Council will plan for different types of employment lands to be in different types of employment lands to be in different tocations in recognition of the need to create employment opportunities in different sectors of the economy in appropriate areas. Integrating Growth and Infrastructure It is likely that infrastructure and servicing demands can be clearly demonstrated as being able to be delivered in a timely manner without imposing unsustainable burdens on Council or the Shire's existing and future community. P18 Council will encourage sustainable growth which supports our existing towns and villages, and makes the provision of services and infrastructure more efficient and viable – this means a greater emphasis on concentrating new housing in and around our existing population centres. P19 Dispersed population growth will be discouraged in favour of growth in, or adjacent		
Macarthur South Policies Key Policy Directions P11, P12, P13 and P14 are not applicable to this planning proposal. The subject land is not with the Macarthur South area. Employment Policies P15 Council will plan for new employment lands and other employment generating initiatives in order to deliver positive local and regional employment outcomes. P16 Council will plan for different types of employment lands to be in different locations in recognition of the need to create employment opportunities in different sectors of the economy in appropriate areas. Integrating Growth and Infrastructure P17 Council will not support residential and employment lands growth unless increased infrastructure and servicing demands can be clearly demonstrated as being able to be delivered in a timely manner without imposing unsustainable burdens on Council or the Shire's existing and future community. P18 Council will encourage sustainable growth which supports our existing towns and villages, and makes the provision of services and infrastructure more efficient and viable – this means a greater emphasis on concentrating new housing in and around our existing population centres. P19 Dispersed population growth will be discouraged in favour of growth in, or adjacent		
Macarthur South Policies Key Policy Directions P11, P12, P13 and P14 are not applicable to this planning proposal. The subject land is not with the Macarthur South area. Employment Policies P15 Council will plan for new employment lands and other employment generating initiatives in order to deliver positive local and regional employment outcomes. P16 Council will plan for different types of employment lands to be in different locations in recognition of the need to create employment opportunities in different sectors of the economy in appropriate areas. Integrating Growth and Infrastructure P17 Council will not support residential and employment lands growth unless increased infrastructure and servicing demands can be clearly demonstrated as being able to be delivered in a timely manner without imposing unsustainable burdens on Council or the Shire's existing and future community. P18 Council will encourage sustainable growth which supports our existing towns and villages, and makes the provision of services and infrastructure more efficient and viable – this means a greater emphasis on concentrating new housing in and around our existing population centres. P19 Dispersed population growth will be discouraged in favour of growth in, or adjacent		,
Macarthur South Policies Key Policy Directions P11, P12, P13 and P14 are not applicable to this planning proposal. The subject land is not with the Macarthur South area. Employment Policies P15 Council will plan for new employment lands and other employment generating initiatives in order to deliver positive local and regional employment outcomes. P16 Council will plan for different types of employment lands to be in different locations in recognition of the need to create employment opportunities in different sectors of the economy in appropriate areas. Integrating Growth and Infrastructure P17 Council will not support residential and employment lands growth unless increased infrastructure and servicing demands can be clearly demonstrated as being able to be delivered in a timely manner without imposing unsustainable burdens on Council or the Shire's existing and future community. P18 Council will encourage sustainable growth which supports our existing towns and villages, and makes the provision of services and infrastructure more efficient and viable – this means a greater emphasis on concentrating new housing in and around our existing population centres. The proposal would result in the growth occurring on a dispersed basis and not occurring on a dispersed basis and not		
Key Policy Directions P11, P12, P13 and P14 are not applicable to this planning proposal. The subject land is not with the Macarthur South area. Employment Policies P15 Council will plan for new employment lands and other employment generating initiatives in order to deliver positive local and regional employment outcomes. P16 Council will plan for different types of employment lands to be in different locations in recognition of the need to create employment opportunities in different sectors of the economy in appropriate areas. Integrating Growth and Infrastructure Not applicable. Not applicable. Not applicable. Integrating Growth and Infrastructure It is likely that infrastructure and servicing demands can be clearly demonstrated as being able to be delivered in a timely manner without imposing unsustainable burdens on Council or the Shire's existing and future community. P18 Council will encourage sustainable growth which supports our existing towns and villages, and makes the provision of services and infrastructure more efficient and viable — this means a greater emphasis on concentrating new housing in and around our existing population centres. The proposal would result in the growth occurring on a dispersed basis and not occurring on a dispersed basis and not		
Key Policy Directions P11, P12, P13 and P14 are not applicable to this planning proposal. The subject land is not with the Macarthur South area. Employment Policies P15 Council will plan for new employment lands and other employment generating initiatives in order to deliver positive local and regional employment outcomes. P16 Council will plan for different types of employment lands to be in different locations in recognition of the need to create employment opportunities in different sectors of the economy in appropriate areas. Integrating Growth and Infrastructure P17 Council will not support residential and employment lands growth unless increased infrastructure and servicing demands can be clearly demonstrated as being able to be delivered in a timely manner without imposing unsustainable burdens on Council or the Shire's existing and future community. P18 Council will encourage sustainable growth which supports our existing towns and villages, and makes the provision of services and infrastructure more efficient and viable — this means a greater emphasis on concentrating new housing in and around our existing population centres. P19 Dispersed population growth will be discouraged in favour of growth in, or adjacent	Magarithur Court	
root applicable to this planning proposal. The subject land is not with the Macarthur South area. Employment Policies P15 Council will plan for new employment lands and other employment generating initiatives in order to deliver positive local and regional employment outcomes. P16 Council will plan for different types of employment lands to be in different locations in recognition of the need to create employment opportunities in different sectors of the economy in appropriate areas. Integrating Growth and Infrastructure P17 Council will not support residential and employment lands growth unless increased infrastructure and servicing demands can be clearly demonstrated as being able to be delivered in a timely manner without imposing unsustainable burdens on Council or the Shire's existing and future community. P18 Council will encourage sustainable growth which supports our existing towns and villages, and makes the provision of services and infrastructure more efficient and viable – this means a greater emphasis on concentrating new housing in and around our existing population centre. P19 Dispersed population growth will be discouraged in favour of growth in, or adjacent		
Employment Policies P15 Council will plan for new employment lands and other employment generating initiatives in order to deliver positive local and regional employment outcomes. P16 Council will plan for different types of employment lands to be in different locations in recognition of the need to create employment opportunities in different sectors of the economy in appropriate areas. Integrating Growth and Infrastructure P17 Council will not support residential and employment lands growth unless increased infrastructure and servicing demands can be clearly demonstrated as being able to be delivered in a timely manner without imposing unsustainable burdens on Council or the Shire's existing and future community. P18 Council will encourage sustainable growth which supports our existing towns and villages, and makes the provision of services and infrastructure more efficient and viable – this means a greater emphasis on concentrating new housing in and around our existing population centres. P19 Dispersed population growth will be discouraged in favour of growth in, or adjacent		Not applicable.
Employment Policies P15 Council will plan for new employment lands and other employment generating initiatives in order to deliver positive local and regional employment outcomes. P16 Council will plan for different types of employment lands to be in different locations in recognition of the need to create employment opportunities in different sectors of the economy in appropriate areas. Integrating Growth and Infrastructure P17 Council will not support residential and employment lands growth unless increased infrastructure and servicing demands can be clearly demonstrated as being able to be delivered in a timely manner without imposing unsustainable burdens on Council or the Shire's existing and future community. P18 Council will encourage sustainable growth which supports our existing towns and villages, and makes the provision of services and infrastructure more efficient and viable – this means a greater emphasis on concentrating new housing in and around our existing population centres. P19 Dispersed population growth will be discouraged in favour of growth in, or adjacent The proposal would result in the growth occurring on a dispersed basis and not		
P15 Council will plan for new employment lands and other employment generating initiatives in order to deliver positive local and regional employment outcomes. P16 Council will plan for different types of employment lands to be in different locations in recognition of the need to create employment opportunities in different sectors of the economy in appropriate areas. Integrating Growth and Infrastructure P17 Council will not support residential and employment lands growth unless increased infrastructure and servicing demands can be clearly demonstrated as being able to be delivered in a timely manner without imposing unsustainable burdens on Council or the Shire's existing and future community. P18 Council will encourage sustainable growth which supports our existing towns and villages, and makes the provision of services and infrastructure more efficient and viable — this means a greater emphasis on concentrating new housing in and around our existing population centres. P19 Dispersed population growth in, or adjacent The proposal would result in the growth occurring on a dispersed basis and not	•	
P15 Council will plan for new employment lands and other employment generating initiatives in order to deliver positive local and regional employment outcomes. P16 Council will plan for different types of employment lands to be in different locations in recognition of the need to create employment opportunities in different sectors of the economy in appropriate areas. Integrating Growth and Infrastructure P17 Council will not support residential and employment lands growth unless increased infrastructure and servicing demands can be clearly demonstrated as being able to be delivered in a timely manner without imposing unsustainable burdens on Council or the Shire's existing and future community. P18 Council will encourage sustainable growth which supports our existing towns and villages, and makes the provision of services and infrastructure more efficient and viable – this means a greater emphasis on concentrating new housing in and around our existing population centres. P19 Dispersed population growth will be discouraged in favour of growth in, or adjacent		D. I'. '
and other employment generating initiatives in order to deliver positive local and regional employment outcomes. P16 Council will plan for different types of employment lands to be in different locations in recognition of the need to create employment opportunities in different sectors of the economy in appropriate areas. Integrating Growth and Infrastructure P17 Council will not support residential and employment lands growth unless increased infrastructure and servicing demands can be clearly demonstrated as being able to be delivered in a timely manner without imposing unsustainable burdens on Council or the Shire's existing and future community. P18 Council will encourage sustainable growth which supports our existing towns and villages, and makes the provision of services and infrastructure more efficient and viable — this means a greater emphasis on concentrating new housing in and around our existing population centres. P19 Dispersed population growth will be discouraged in favour of growth in, or adjacent Total pplicable. Not applicable. Statistically that infrastructure and servicing demands at the site could support 5 additional lots. The proposal is not located near any existing population centre. The proposal would result in the growth occurring on a dispersed basis and not		
order to deliver positive local and regional employment outcomes. P16 Council will plan for different types of employment lands to be in different locations in recognition of the need to create employment opportunities in different sectors of the economy in appropriate areas. Integrating Growth and Infrastructure P17 Council will not support residential and employment lands growth unless increased infrastructure and servicing demands can be clearly demonstrated as being able to be delivered in a timely manner without imposing unsustainable burdens on Council or the Shire's existing and future community. P18 Council will encourage sustainable growth which supports our existing towns and villages, and makes the provision of services and infrastructure more efficient and viable — this means a greater emphasis on concentrating new housing in and around our existing population centre. P19 Dispersed population growth will be discouraged in favour of growth in, or adjacent of the proposal would result in the growth occurring on a dispersed basis and not	•	Not applicable.
P16 Council will plan for different types of employment lands to be in different locations in recognition of the need to create employment opportunities in different sectors of the economy in appropriate areas. Integrating Growth and Infrastructure P17 Council will not support residential and employment lands growth unless increased infrastructure and servicing demands can be clearly demonstrated as being able to be delivered in a timely manner without imposing unsustainable burdens on Council or the Shire's existing and future community. P18 Council will encourage sustainable growth which supports our existing towns and villages, and makes the provision of services and infrastructure more efficient and viable – this means a greater emphasis on concentrating new housing in and around our existing population centres. P19 Dispersed population growth will be discouraged in favour of growth in, or adjacent		
P16 Council will plan for different types of employment lands to be in different locations in recognition of the need to create employment opportunities in different sectors of the economy in appropriate areas. Integrating Growth and Infrastructure P17 Council will not support residential and employment lands growth unless increased infrastructure and servicing demands can be clearly demonstrated as being able to be delivered in a timely manner without imposing unsustainable burdens on Council or the Shire's existing and future community. P18 Council will encourage sustainable growth which supports our existing towns and villages, and makes the provision of services and infrastructure more efficient and viable — this means a greater emphasis on concentrating new housing in and around our existing population centres. P19 Dispersed population growth will be discouraged in favour of growth in, or adjacent Not applicable.	•	
employment lands to be in different locations in recognition of the need to create employment opportunities in different sectors of the economy in appropriate areas. Integrating Growth and Infrastructure P17 Council will not support residential and employment lands growth unless increased infrastructure and servicing demands can be clearly demonstrated as being able to be delivered in a timely manner without imposing unsustainable burdens on Council or the Shire's existing and future community. P18 Council will encourage sustainable growth which supports our existing towns and villages, and makes the provision of services and infrastructure more efficient and viable — this means a greater emphasis on concentrating new housing in and around our existing population centres. P19 Dispersed population growth will be discouraged in favour of growth in, or adjacent The proposal would result in the growth occurring on a dispersed basis and not		
recognition of the need to create employment opportunities in different sectors of the economy in appropriate areas. Integrating Growth and Infrastructure P17 Council will not support residential and employment lands growth unless increased infrastructure and servicing demands can be clearly demonstrated as being able to be delivered in a timely manner without imposing unsustainable burdens on Council or the Shire's existing and future community. P18 Council will encourage sustainable growth which supports our existing towns and villages, and makes the provision of services and infrastructure more efficient and viable — this means a greater emphasis on concentrating new housing in and around our existing population centres. P19 Dispersed population growth will be discouraged in favour of growth in, or adjacent Tto proposal would result in the growth occurring on a dispersed basis and not	•	Not applicable.
Integrating Growth and Infrastructure P17 Council will not support residential and employment lands growth unless increased infrastructure and servicing demands can be clearly demonstrated as being able to be delivered in a timely manner without imposing unsustainable burdens on Council or the Shire's existing and future community. P18 Council will encourage sustainable growth which supports our existing towns and villages, and makes the provision of services and infrastructure more efficient and viable — this means a greater emphasis on concentrating new housing in and around our existing population centres. P19 Dispersed population growth will be discouraged in favour of growth in, or adjacent Tt is likely that infrastructure and servicing demands at the site could support 5 additional lots. The proposal is not located near any existing population centre. The proposal would result in the growth occurring on a dispersed basis and not		
Integrating Growth and Infrastructure P17 Council will not support residential and employment lands growth unless increased infrastructure and servicing demands can be clearly demonstrated as being able to be delivered in a timely manner without imposing unsustainable burdens on Council or the Shire's existing and future community. P18 Council will encourage sustainable growth which supports our existing towns and villages, and makes the provision of services and infrastructure more efficient and viable — this means a greater emphasis on concentrating new housing in and around our existing population centres. P19 Dispersed population growth in, or adjacent The proposal would result in the growth occurring on a dispersed basis and not	· · ·	
P17 Council will not support residential and employment lands growth unless increased infrastructure and servicing demands can be clearly demonstrated as being able to be delivered in a timely manner without imposing unsustainable burdens on Council or the Shire's existing and future community. P18 Council will encourage sustainable growth which supports our existing towns and villages, and makes the provision of services and infrastructure more efficient and viable – this means a greater emphasis on concentrating new housing in and around our existing population centres. P19 Dispersed population growth in, or adjacent It is likely that infrastructure and servicing demands at the site could support 5 additional lots. The proposal is not located near any existing population centre.	• •	
P17 Council will not support residential and employment lands growth unless increased infrastructure and servicing demands can be clearly demonstrated as being able to be delivered in a timely manner without imposing unsustainable burdens on Council or the Shire's existing and future community. P18 Council will encourage sustainable growth which supports our existing towns and villages, and makes the provision of services and infrastructure more efficient and viable – this means a greater emphasis on concentrating new housing in and around our existing population centres. P19 Dispersed population growth will be discouraged in favour of growth in, or adjacent		
employment lands growth unless increased infrastructure and servicing demands can be clearly demonstrated as being able to be delivered in a timely manner without imposing unsustainable burdens on Council or the Shire's existing and future community. P18 Council will encourage sustainable growth which supports our existing towns and villages, and makes the provision of services and infrastructure more efficient and viable – this means a greater emphasis on concentrating new housing in and around our existing population centres. P19 Dispersed population growth will be discouraged in favour of growth in, or adjacent		
infrastructure and servicing demands can be clearly demonstrated as being able to be delivered in a timely manner without imposing unsustainable burdens on Council or the Shire's existing and future community. P18 Council will encourage sustainable growth which supports our existing towns and villages, and makes the provision of services and infrastructure more efficient and viable – this means a greater emphasis on concentrating new housing in and around our existing population centres. P19 Dispersed population growth will be discouraged in favour of growth in, or adjacent	· ·	
clearly demonstrated as being able to be delivered in a timely manner without imposing unsustainable burdens on Council or the Shire's existing and future community. P18 Council will encourage sustainable growth which supports our existing towns and villages, and makes the provision of services and infrastructure more efficient and viable – this means a greater emphasis on concentrating new housing in and around our existing population centres. P19 Dispersed population growth will be discouraged in favour of growth in, or adjacent	• • •	
delivered in a timely manner without imposing unsustainable burdens on Council or the Shire's existing and future community. P18 Council will encourage sustainable growth which supports our existing towns and villages, and makes the provision of services and infrastructure more efficient and viable — this means a greater emphasis on concentrating new housing in and around our existing population centres. P19 Dispersed population growth will be discouraged in favour of growth in, or adjacent		additional lots.
unsustainable burdens on Council or the Shire's existing and future community. P18 Council will encourage sustainable growth which supports our existing towns and villages, and makes the provision of services and infrastructure more efficient and viable — this means a greater emphasis on concentrating new housing in and around our existing population centres. P19 Dispersed population growth will be discouraged in favour of growth in, or adjacent The proposal is not located near any existing population centre. The proposal would result in the growth occurring on a dispersed basis and not	clearly demonstrated as being able to be	
existing and future community. P18 Council will encourage sustainable growth which supports our existing towns and villages, and makes the provision of services and infrastructure more efficient and viable – this means a greater emphasis on concentrating new housing in and around our existing population centres. P19 Dispersed population growth will be discouraged in favour of growth in, or adjacent The proposal is not located near any existing population centre. The proposal would result in the growth occurring on a dispersed basis and not		
P18 Council will encourage sustainable growth which supports our existing towns and villages, and makes the provision of services and infrastructure more efficient and viable — this means a greater emphasis on concentrating new housing in and around our existing population centres. P19 Dispersed population growth will be discouraged in favour of growth in, or adjacent	unsustainable burdens on Council or the Shire's	
which supports our existing towns and villages, and makes the provision of services and infrastructure more efficient and viable – this means a greater emphasis on concentrating new housing in and around our existing population centres. P19 Dispersed population growth will be discouraged in favour of growth in, or adjacent existing population centre. The proposal would result in the growth occurring on a dispersed basis and not	existing and future community.	
which supports our existing towns and villages, and makes the provision of services and infrastructure more efficient and viable – this means a greater emphasis on concentrating new housing in and around our existing population centres. P19 Dispersed population growth will be discouraged in favour of growth in, or adjacent existing population centre. The proposal would result in the growth occurring on a dispersed basis and not	P18 Council will encourage sustainable growth	The proposal is not located near any
and makes the provision of services and infrastructure more efficient and viable – this means a greater emphasis on concentrating new housing in and around our existing population centres. P19 Dispersed population growth will be discouraged in favour of growth in, or adjacent occurring on a dispersed basis and not		l · · ·
infrastructure more efficient and viable – this means a greater emphasis on concentrating new housing in and around our existing population centres. P19 Dispersed population growth will be discouraged in favour of growth in, or adjacent occurring on a dispersed basis and not		
housing in and around our existing population centres. P19 Dispersed population growth will be discouraged in favour of growth in, or adjacent occurring on a dispersed basis and not		
housing in and around our existing population centres. P19 Dispersed population growth will be discouraged in favour of growth in, or adjacent occurring on a dispersed basis and not	means a greater emphasis on concentrating new	
centres. P19 Dispersed population growth will be discouraged in favour of growth in, or adjacent occurring on a dispersed basis and not	·	
P19 Dispersed population growth will be discouraged in favour of growth in, or adjacent occurring on a dispersed basis and not	• • • • • • • • • • • • • • • • • • • •	
discouraged in favour of growth in, or adjacent occurring on a dispersed basis and not		The proposal would result in the growth
TO CANOLINA DODANGUOLI COLLUCTION IN THE PROPERTY OF THE PROPE	to, existing population centres.	within any population centre.

Key Policy Direction	Comment
P20 The focus for population growth will be in	Not applicable.
two key growth centres, being the	
Picton/Thirlmere/Tahmoor Area (PTT) area and	
the Bargo Area. Appropriate smaller growth	
opportunities are identified for other towns.	
Rural and Resou	
P21 Council acknowledges and seeks to protect the special economic, environmental and cultural values of the Shire's lands which comprise waterways, drinking water catchments, biodiversity, mineral resources, agricultural lands, aboriginal heritage and European rural landscapes.	The Rural Lands report acknowledges that land within the environmental zones across the shire including razorback are within a sensitive environment and that their character would be determined by the land being developed at a density of 1 lot per 4 hectares with a range of lot sizes to be provided.
P22 Council does not support incremental growth involving increased dwelling entitlements and/or rural lands fragmentation in dispersed rural areas. Council is however committed to maintaining where possible practicable, existing dwelling and subdivision entitlements in rural	The proposal would lead to incremental growth in the area which would be contrary to this policy objective.

areas.

30 May 2017 Our Ref: 1372

The General Manager Wollondilly Council PO Box 21 PICTON NSW 2571

Dear Mr Johnson

Item PE4 – withdrawn from business paper for Council meeting 15 May 2017 11 Westminster Place Razorback

We refer to the above matter, which we understand was withdrawn from the business paper for the Council meeting last Monday 15 May 2017 at our request.

The report prepared by Council staff for this matter recommended that Council not proceed with the preparation of a Planning Proposal to enable the site to be subdivided into five (5) lots.

It is our view that, in the particular circumstances of this case, the request to proceed with the preparation of the Planning Proposal is reasonable and are requesting that Council review its recommendation.

It is noted that we met on two occasions with Council staff (including one meeting with the Regional Director of Department of Planning & Environment ('DPE')) to discuss options to deal fairly and equitably with this matter. There are two relevant issues for Council to consider in this matter. Firstly, there are the planning considerations, which will be addressed below. Secondly, there is the matter of Council's actions that, whilst most likely unintentional, have resulted in an outcome that is procedurally unfair for the landowner and is a denial of natural justice.

The following is a timeline of events in this situation.

Date	Action	Comment
19 October 2015	Integrated DA 10.2015.775.1	The proposed subdivision was
	submitted to Council for a 5 lot	lawful at the time of lodgment and
	subdivision	

Date	Action	Comment
		required no variations to the LEP or DCP
22 October 2015	Flora and fauna assessment forwarded to Council which was missing from the original DA	
23 October 2015	bundle Request for additional information received from Council by applicant	
18 November 2015	Council commenced public exhibition of Amendment 21 to WLEP 2011	DA 10.2015.775.1 had been lodged with Council for one month before any notice was given to the public regarding proposed changes to the LEP.
16 December 2015	Public exhibition of Amendment 21 completed	
16 December 2015	Applicant satisfied request for additional information to Council	
1 February 2016	Council referred the integrated development application to RFS	Despite cl.66(2) EPA Regs requiring Council to refer the application to integrated approval bodies within 14 days , it took Council 104 days to refer this application to RFS
5 February 2016	Original LEC ruling in the <i>De</i> Angelis v Wingecarribee Council	The judgment confirmed that clause 1.8A WLEP could be applied to protect development applications from amendments to LEPs and not solely to the LEP commencement date
4 April 2016	Request for additional information received from Council by applicant (regarding RFS requirements)	
12 April 2016	Request for additional information received from Council by applicant (regarding MSB approval)	Council was required to refer the application to MSB within 14 days of receipt, but failed to do so
28 April 2016	Applicant's bushfire consultant re- issued report, revised to address RFS concerns	
16 May 2016	Council referred the integrated development to MSB	Despite cl.66(2) EPA Regs requiring Council to refer the application to integrated approval bodies within 14 days, it took Council 209 days to refer this application to MSB
27 May 2016	Amendment 21 to Wollondilly LEP 2011 was made	The making of Amendment 21 on this date, without a specific savings provision, effectively prohibited the proposed subdivision
1 August 2016	NSW Court of Appeal decision in De Angelis v Wingecarribee Council	This decision reversed the LEC decision and held that savings provisions "deal with a precise point in time, namely the point at which a new legal instrument

Date	Action	Comment
		commences" and did not change over time with subsequent LEP amendments
8 August 2016	Request for additional information from Council (regarding RFS requirements)	
12 August 2016	Applicant's bushfire consultant spoke directly with RFS to resolve outstanding issues	
30 August 2016	Applicant's bushfire consultant emailed further revised report to Council (Daniel Lukic)	
8 December 2016	Notice of determination issued - refusal	

TABLE 1 — Timeline of events

PLANNING CONSIDERATIONS

The aforementioned report prepared by Council staff for Councillors to consider recommends that Council not proceed to prepare a Planning Proposal to enable the proposed subdivision. The Executive Summary identifies three (3) justifications for the proposed recommendation:

Unreasonable impact on the rural landscape character

Westminster Place is a short culdesac road, running off Mount View Close. The entirely of Westminster Place, on both sides of the road, is characterized by 4ha lots. The only larger lot fronting Westminster Place is the subject lot, which extends down the escarpment to Remembrance Driveway. The rural landscape character of the area is largely characterized by clusters of 4ha lots and then a large residue. This characterization would remain if the proposed subdivision were to proceed.

The proposed subdivision simply utilizes part of the flat land at the top of the escarpment, whilst still retaining a large residue extending to Remembrance Driveway. Given the significant number of 4ha lots in the immediate vicinity and along the Razorback ridgeline, it is submitted that an additional four (4) x 4ha lots would be completely consistent with the rural landscape character of the area and would have no unreasonable impact on the rural landscape character.

It is also relevant to note that the Council planning officer's original assessment report for the DA recommended approval. It was not until the draft report was submitted to the team leader that it was discovered there was no savings provision applicable. The original assessment report considered the merits of the proposal (including '...impact on landscape

character') and concluded that such impacts were acceptable. The letter of refusal from Council refers **only** to non-compliance with cl.4.1B WLEP 2011. It is rather nonsensical to proffer that the proposal satisfied a merit assessment when the assessing officer assumed the savings provision would allow the subdivision to be approved, then claim it does not satisfy a merit assessment when it is discovered that the savings provision does not permit the subdivision, given that the savings provision is a legal device only and has nothing to do with a merit assessment.

Unreasonable density of development on the site

It must be remembered that, at the time this application was lodged, the proposal was compliant in all respects with the LEP and DCP. It is completely unreasonable for Council to effectively claim retrospectively that the proposed subdivision would result in an unreasonable density of development. This claim is based on the density controls contained in the previous LEP 1991, which was repealed in 2011. In the normal course of the assessment of a DA, it would be incorrect for Council to apply controls from a repealed LEP. Whilst it is acknowledged that density controls approximating those contained in WLEP 1991 were carried over into cl.4.1B of the WLEP 2011, the applicability of this clause relied on the subject land being identified on the original holdings map annexed to the WLEP 2011. The subject land was only included on the original holdings map over seven (7) months after the DA was lodged.

The statement in the Council report relating to the Review of Rural Lands Report, that it "...was also the foundation of the density control which is currently applied in WLEP 2011" is misleading insofar as the density control in question came into force on 27 May 2016, over 7 months after the subject DA was lodged with Council. Prior to this, at the time the DA was lodged, there was no specific density control that needed to be complied with.

Previous comments above referring to the Council planning officer's original development application report are valid in relation to the density of development, therefore we will not repeat them here.

Adverse precedent of a way to get around planning rules

It is difficult to imagine what 'adverse precedent' Council is referring to here, because the subject DA was the only application lodged but not determined at the time of the making of Amendment 21. Therefore, it is only this subject application that was affected by Council's actions. No precedent is created in this situation. This matter was considered in some detail in our original submission to Council and the report to Councillors appears to have largely ignored the uniqueness of the context of this proposal.

It is offensive for Council's report to suggest this request is being made as '...a way to get around planning rules'. Council can be absolutely assured that there has never been any attempt by the proponent to '....get around planning rules'. It is reiterated that the

application, at the time it was lodged, was fully compliant with the planning rules. This request (for Council to prepare a Planning Proposal to enable the subdivision to proceed) is simply a mechanism to reverse an injustice that has occurred. This was made clear at the meetings held with Council staff prior to the request being submitted. It is inappropriate and unethical for the Council to read a duplicitous motive into this situation. If any party's motives are dubious in this case it would be Council, who failed to determine the DA until after it had become prohibited despite having some 220 days before the legislation changed.

It is also noted that Council's report attempts to undermine the strategic merit justification for the request by stating that '....further subdivision of the land was only permissible through errors in the original holdings maps'. Assuming that Council is correct in its assertion that the permissibility to subdivide the subject land arose through error, it should be noted that the supposed 'error' occurred in 2011 and Council (and DPE) would have been aware of it since that time. It took Council almost five (5) years to act to correct the supposed error. During that five (5) year period Council amended the LEP 18 times and at no point did it prioritise this matter. At any time during that period, the landowner would have been within his rights to lodge the same application and , based on the outcome of the recent application, it is likely it would have been approved. Indeed, at the time the application was lodged with Council the planning proposal to correct the supposed error was unknown outside of Council because it had not been placed on public exhibition and had no status in the development assessment process.

Council has not in any way acted with urgency to correct this supposed error, and this lack of urgency has resulted in landowner expectations that the omission of the subject land from the original holdings map was intentional, rather than an error. There was certainly no public campaign, to our knowledge, at any time during that five (5) years period of non-action by Council to draw the error to the attention of the landowners. It simply cannot be argued that that Council did not contribute, through its lack of urgency in dealing with this matter, to the landowner's expectation that he could subdivide lawfully and that this was the strategic intent of the LEP as it was written.

COUNCIL'S HANDLING OF THE DEVELOPMENT APPLICATION

Council's assessment of the DA was far slower than industry best practice as reflected in the appeal provisions of the Act and the expectations of the NSW Department of Planning and Environment. The application was lodged on 19 October 2015, four (4) weeks prior to Amendment 21 being publicly exhibited.

The following observations/comments are made in this regard:

1) The Council officer handling Amendment 21 has confirmed verbally to the writer and in the aforementioned meetings that he was not aware the subject DA had been lodged with Council, either prior to the public exhibition of Amendment 21 or at any

time during the management and making of Amendment 21 in late May 2016. Logically, this means that the impact of Amendment 21 on the landowner's [lawfully lodged] DA was never given due consideration by Council. Further, Council is obliged to advise DPE if any DAs are lodged but not determined, prior to the matter being publicly exhibited. This was obviously not done by Council and therefore DPE did not have the appropriate information from Council in order to make its determination in relation to Amendment 21. This omission results in the Amendment 21 process being defective.

- 2) Council's report notes that the owner of the subject land was notified in relation to Amendment 21 and therefore he should have raised the issue during the exhibition period. This is a fallacious argument, for 5 reasons:
- a) The notification was a general notification and did not spell out to the owner the implication of Amendment 21 would be that his current DA would be adversely affected; and
- b) Even if the owner was aware of the general implications, it would have been reasonable for him to assume that the existing savings provision would have been sufficient to allow his DA to survive.
- c) The owner would have reasonably expected his well advanced DA to be determined long before the amendment would be published.
- d) The onus was on Council, and not the land owner, to advise the DPE of the outstanding DA that would be impacted by the proposal. Council had a responsibility to turn its mind to this question and had all of the necessary information at hand to form the view that DPE needed to be aware of this situation.
- e) If the arguments in the Council report are reasonable (and we contend they are not) then even if the owner had raised the issue in the exhibition period Council would still have proceed with the proposal as it now stands. If Council contends that a submission in the exhibition period could have changed the outcome then why is a submission after the exhibition period not able to have the same effect.
- 3) The development application was lodged as integrated development. Pursuant to cl.66(2) EPA Reg's, Council is required to forward the application to relevant approval bodies within fourteen (14) days after the application is lodged. In this instance, the application was required to be referred to Mine Subsidence Board ('MSB') and Rural Fire Service ('RFS'). As noted in Table 1, Council held the application for 104 days before it referred it to RFS and 209 days before it referred it to MSB. These inexplicable delays contributed to the overall assessment time for the application being pushed beyond both the making of Amendment 21 (27 May 2016) and the Court of Appeal judgment in the De Angelis case (1 August 2016). Until the judgment in the De Angelis case, despite Amendment 21, Council could still have approved the DA, on the basis of the previous LEC judgment of the same case. Effectively, this means there was a window of about nine (9) months from the time

the DA was lodged with Council, where Council could have lawfully issued consent to the subdivision.

4) We accept the reality is simply that there was no internal cross-communication at Council between the development assessment planners and the strategic planners in relation to the subject land, the current DA and Amendment 21. We do not believe that there was any deliberate attempt by any Council staff to derail our lawful and meritorious development application. That being the case, it is perplexing that the Council staff are now unwilling to correct this situation through a planning proposal that has in principle support from DPE.

THE REQUEST FOR COUNCIL TO PREPARE A PLANNING PROPOSAL

This request to Council is about fairness. A strategic merit argument has been made to Council. However, we believe Council should agree to prepare the planning proposal not just on planning merit alone, but to do the right thing by this landowner, who has been denied procedural fairness in this instance.

The request involves the inclusion of the land in Schedule 1 of WLEP 2011, to exclude it from the operation of cl.4.1B, which would enable the subdivision that has been denied the landowner. It does not seek to change the zone, or indeed the minimum lot size. It is unique to this landowner, for the reasons explained previously. In our view, the Council report appears to have been written without a full awareness of the background to our request. It ultimately suggests that this is an attempt to subvert proper planning principles and will set a precedent. This is demonstrably false in the light of a detailed understanding of its history. As outlined throughout this submission, we contend that its justifications for recommending refusal are weak, contradictory and ultimately misinformed. We are now requesting Council review its report with full consideration of the history of the site and change its recommendation to support the request.

We look forward to Council's response.

PRECISE PLANNING	<u>3</u>
Jeff Bulfin	

Yours faithfully



PE3 Attachments

- 1. Table summarising proposed Housekeeping changes to DCP 2016
- 2. Amended table outlining development that does not require neighbour notification.
- 3. Table outlining when an application to modify consent should be notified to adjoining landowners.
- 4. Amended list of development controls for Secondary Dwellings.
- 5. DCP variation statistics (May, 2016 to May, 2017).
- 6. Community Engagement Strategy.
- 7. Updated planning controls for Bingara Gorge.
- 8. East Tahmoor Structure Plan.

Monday 21 August 2017

PE3 – Review of Wollondilly Development Control Plan 2016 – Housekeeping Amendments

SUMMARY OF INTENDED CHANGES

Volume 1 General

DCP Clause	Current Control	Proposed Amendment	Reason for Proposed Amendment
Part 1.3 Interpretation	N/A	Add definition of building setback as follows: Means the horizontal distance between the relevant boundary of the lot and the building line. Setback area means the area between the building line and the relevant boundary of the lot.	There is currently no definition which outlines how to determine a front setback.
Part 3 Variations to the Plan (Control 1)	This part set out the requirements that an applicant needs to satisfy if submitting a development application which does not comply with a control in the Plan and also sets out requirements for Council in supporting an application which does not comply with the control. This Part currently states the following: 1. In cases where a variation to a control in this plan is sought, the applicant (or person acting on behalf of the applicant) must include in the development application a written request for Council to consider a variation to that control. The written request to vary a control in this plan must:	Amend this part to state the following (with changes coloured in red): 1. In cases where a variation to a control in this plan is sought, the applicant (or person acting on behalf of the applicant) should provide as part of a written request which outlines:	It may not always be necessary for the applicant to provide a written request to vary a control. The proposed amendment to this control would also negate the need for the applicant to provide variation requests for controls that do not apply which would improve the efficiency of the assessment process.

DCP Clause	Current Control	Proposed Amendment	Reason for Proposed Amendment
	 Identify the control being varied Outline the non-compliance with the relevant control Include reasons and justification for the non-compliance Outline why compliance with the control is unreasonable or unnecessary in the case of their development 	 Outline why compliance with the control is unreasonable or unnecessary in the case of their development How the variation will not adversely affect impact on local amenity Council may require additional supporting 	
	Council may require additional supporting information to justify the request for variation.	information to justify the request for variation. It is in the applicant's best interest to provide Council with a written request.	
Part 4.1 Development Applications to be Notified.	This clause sets out criteria which make certain types of development exempt from neighbour notification.	It is proposed to add a variety of development types to the control which don't require neighbour notification should they meet a certain criteria. The development types to be added include: • Home Occupations; • Internal alterations to an existing building that do not affect the height, footprint or external appearance of the building; • Minor commercial building alterations/additions (other than buildings which are a Heritage Item or within a Heritage Conservation Area); • Change of use of an existing building from one type of commercial use to another type of commercial use within a business zone; • Change of use from one type of light	These types of development would often have minimal impact on adjoining landowners provided that they meet the criteria set out in attachment 2 and should be able to be determined without neighbour notification.

DCP Clause	Current Control	Proposed Amendment	Reason for Proposed Amendment
		 industry to another type of light industry within an industrial zone provided that the land does not adjoin any residential, rural, environmental or open space zone; Secondary dwellings in rural and environmental zones (on lots greater than 2ha in area); Minor environmental protection works; Signage Works that are required in response to an emergency situation (such as a natural disaster event, e.g. a flood). 	
4.1 Development Applications to be Notified	The control currently requires development on land which constitutes any of the following to be carried out, regardless of the type of development: On land within a heritage conservation area; Development on land which contains a heritage item; Development on land that immediately adjoins a heritage item Development on flood prone land; Development that is inconsistent with any restriction on the title of the lot.	It is proposed to delete this part of the control. Certain types of development (for example single storey dwellings) would still require neighbour notification if within a heritage conservation area or on a lot containing a heritage item and this has been incorporated into the revised notification table in attachment 2 which sets out criteria that a development needs to meet in order to be exempt from notification.	In many cases, development in the area specified would not require notification if the development is minor and of minimal impact. There is no reason for minor development on flood prone land to trigger the need for neighbour notification.
		Some other types of development (for example rainwater tanks and home occupations) should not require neighbour notification regardless of the land based	

DCP Clause	Current Control	Proposed Amendment	Reason for Proposed Amendment
		criteria in the left column.	
Part 4.1 Development Applications	N/A (it is proposed to insert a control).	Insert the following control in relation to development applications to be notified:	There may be occasions where a type of development requiring advertising under this plan may
to be Notified		"2. Neighbour notification may not be required for a development application where, in Council's considered opinion, the potential for adjoining or nearby land to be adversely impacted by the development is considered minimal in terms of the following:	require notification, but is of a very minor scale and nature and will have no impact on adjoining landowners and in these cases, Council should be capable of using its discretion as to whether neighbour notification is required.
		 Amenity (including noise, odour, hours of use); Suitability of the land for the proposed development; The siting of the proposed building in relation to the development of the site boundaries; The scale and bulk of the proposed development. Likewise, Council may require an application which would not require notification under the section above to be notified." 	Alternatively, there may be occasions where a development not required to be advertised under this volume could have an impact on adjoining landowners and the relevant staff member will have the capacity under this clause to notify such an application.
Part 4.2 Requirements for Notification	This section outlines the procedural requirements for Council when undertaking notification of development applications.	It is proposed to insert the following control at the end of this section: Where, in Council's opinion, an application may detrimentally affect property owners or	The current DCP provides no procedures for notifying properties outside of the Local Government Area which adjoin or will be impacted by a development within

DCP Clause	Current Control	Proposed Amendment	Reason for Proposed Amendment
		occupants of land outside Wollondilly Shire Council's Local Government Area (LGA),	Wollondilly Local Government Area.
		Council will contact the neighbouring Council to provide them with sufficient information to enable them to adequately inform such property owners.	This may improve efficiency when notifying development applications as there will be a clearer process.
		The notification of property owners outside Wollondilly Shire Local Government Area regarding any application is at the discretion of the neighbouring Council.	
Part 4.3 Development to be Advertised	The current control denotes types of development requiring advertising including: • Subdivision creating 5 or more lots (except for subdivision described in an exemption in Clause 4.1 in this plan)	Subdivision resulting in 5 or more lots (except for subdivision described in clause 4.1 or 4.2 of this plan).	Clarify the number of lots within a subdivision which triggers the need for advertising.
4.3 Development to be Advertised	This section provides the types of development requiring advertising (i.e. in a local newspaper).	It is proposed to delete the following from development types to be advertised: • Function centres; • Sewerage systems servicing or intending to service more than 2 dwellings	Function centres should not be advertised development as they are only permitted in the business zones and the development would quite often be consistent with the area character.
			The current requirement to advertise sewerage systems only relates to sewerage systems for residential development and does not capture sewerage systems for

DCP Clause	Current Control	Proposed Amendment	Reason for Proposed Amendment
			commercial development. it is
			considered that sewerage systems
			(unless Designated Development)
			should not require advertising.
Part 4.3	This section provides the types of development	Add the following control in respect of	The current control requires
Development	requiring advertising (i.e. in a local newspaper).	development applications requiring	development for the purposes of
to be		advertising:	any of the types listed to be
Advertised			advertised in accordance with the
		'In circumstances where a minor development	plan (regardless of whether the use
		(such as an awning) is proposed to an existing lawful and established facility listed above,	is existing or proposed).
		Council may use its discretion not to advertise	In many cases, if the facility is
		the application provided that it is of minimal	existing and a minor development is
		impact'.	proposed (such as alterations to a
		mpace:	building or an awning) then in most
			cases it should not require
			advertising and the addition of this
			clause will allow some flexibility in
			this area.
Part 4.5	This part outlines procedures for notification of	It is proposed to amend the control as follows:	The current control is too narrow
Development	development applications which are amended prior		and does not enable enough
Applications	to determination (but after they have initially been	Where a development application is altered	flexibility in establishing whether
Altered Prior	subject to notification).	prior to being determined (but after	applications need to be re-notified if
to		notification has been carried out), it must be	changed prior to determination.
Determination	The control currently states:	re-notified where in Council's opinion, the	
		amended development would have a greater	
	Where a development application is altered prior to	impact as a result of the changes and it is in	
	being determined, any community engagement	the public interest to do so.	
	required by this plan (be it notification or		

DCP Clause	Current Control	Proposed Amendment	Reason for Proposed Amendment
	advertising) must be undertaken again prior to any	Where re-notification is required it must	
	granting of development consent unless the	include writing to any prior submitters on the	
	alterations are minor only. The notification of any	application.	
	such development must include writing to any prior		
	submitters on the application. Minor changes involve		
	changes that meet the following:		
	☐do not increase the size or height of any building		
	associated with the development;		
	\square do not reduce the setbacks of any buildings		
	associated with the development;		
	\square do not impact on solar access achieved by		
	adjoining lands;		
	\square do not result in the change of location of any		
	access driveway or proposed public road;		
	\square In the case of a subdivision of land, where the		
	building envelope is not being moved closer to a		
	boundary that adjoins the development site;		
	Do not result in any additional structures or uses		
	that would form part of the development;		
	☐Would not significantly change the appearance or		
	nature of the development;		
	NOTE: Council may undertake re-notification where		
	changes are made where Council considers that		
	notification of the changes is necessary and in the		
	public interest to do so.		
Part 4.6	The control currently states:	It is proposed to retain the requirement	It is an unreasonable for Council to
Applications		which enables notification of any kind not	have to notify all s96(2) applications
to Modify a	Any person may lodge an application to modify a	to be carried out for a s96(1) application;	to adjoining landowners, as all

DCP Clause	Current Control	Proposed Amendment	Reason for Proposed Amendment
Development	development consent under Section 96 of the	It is proposed to retain the requirement to	applications to modify a consent
Consent	Environmental Planning and Assessment Act, 1979	notify previous submitters for a s96(1a),	need to be substantially the same
	provided that the changes would result in	s96(2) or s96(AB) application, however,	development.
	substantially the same development as that	the requirement to notify adjoining	
	originally approved. Council's requirements in	landowners of a modification under s96(2)	A clause has been added to enable
	relation to notification of an application to modify a	has been removed.	Council not to notify to previous
	development consent are as follows:		submitters where the change is
		It is proposed to retain the following control:	minor and does not affect issues
	 Any application to modify a consent under 		raised in previous submissions. This
	section 96(1) of the Act (which involves the	Council may determine to carry out additional	would enable modifications such as
	correction of minor errors, misdescriptions and	, , , , , , , , , , , , , , , , , , , ,	re-staging or minor changes to a
	miscalculations) does not require any	under 96(1A), 96(2) or 96(AB) depending on	façade of a building to be processed without notification.
	notification to be carried out; • An application to modify a consent under	the nature of the changes and whether Council sees it in the public interest to do so.	without notification.
	section 96(1A) of the Act (which involves	sees it in the public interest to do so.	The control has been retained which
	changes that would have only a minimal	However, it is proposed to also add the	enables Council to undertake
	environmental impact) would require as a	following additional control:	additional notification (such as to
	minimum notification to any previous	Tollowing additional control.	adjoining landowners if necessary).
	submitters;	Council may also determine not to notify	
	 An application to modify a consent under 	· — ·	
	Section 96(2) of the Act (which involves other	1,	
	changes) would require as a minimum	of the issues originally raised in their	
	notification to adjoining landowners and	submission.	
	previous submitters;		
	 An application to modify a consent under 	Please see the table in attachment 3 which is	
	Section 96(AB) of the Act (which involves	proposed to be added to the Draft DCP which	
	modifications to development consents issued	1 ·	
	by the Land and Environment Court) would	what form neighbour notification must be	
	require as a minimum notification to adjoining	carried out for an application to modify	

DCP Clause	Current Control	Proposed Amendment	Reason for Proposed Amendment
	landowners and previous submitters;	consent.	
	NOTE: Council may determine to carry out additional		
	notification or advertising of any application under		
	96(1A), 96(2) or 96(AB) depending on the nature of		
	the changes and whether Council sees it in the public		
	interest to do so.		
Part 9	The control establishes that any development	It is proposed to add the following text to the	There have been sites where the
Environmental	application on a site that includes sensitive land	end of the control:	watercourse is insufficiently defined
Protection	mapped on the Natural Resources – Water Map		to include a detailed survey of the
(Control 9.3)	under Wollondilly Local Environmental Plan 2011	In circumstances where the applicant can	riparian buffer distances and a
	with a riparian buffer distance, must include an	provide evidence to the satisfaction of Council,	variation to this control has been
	accurate survey of riparian buffer distances to	e.g. advice from the NSW Office of Water or a	required.
	determine the exact location of the buffer which is	Hydrological Report detailing that the	
	to be measured from the top of bank of each side of	waterway is insufficiently defined this control	
	the watercourse.	will not apply.	

Volume 2 – Urban Release Areas

DCP Clause	Current Control	Proposed Amendment				Reason for Proposed Amendment
Part 2.1	2. Prior to determining any application	Amend	the table within t	he map to state	e the following	The maximum number of lots within
(Bingara	for subdivision the consent authority	(amend	dments shown in re	ed):		each precinct was revised as a result
Gorge) Control	must be satisfied that the ultimate					of the NSW Land and Environment
2	development of each precinct is carried		Precinct Yield			Court Proceedings in 2016.
	out in accordance with the lot yields	No.	Name	Minimum	Maximum	
	identified in Map 2: Precinct Allotment			Yield	Yield	
	Allocation will ultimately result in a	1	Rural	335	390	
	number of residential lots that is	2	Fairways West	160	195	

DCP Clause		Currer	nt Control			Propos	ed Amendmer	nt	Reason for Proposed Amendment
	betw	een the maxi	mum and i	minimum	3	Fairways East	235	250	
	yields (inclusive) tabulated on that			4	Highlands	180	190		
	тар.				5	Greenbridge	210	225	
					6	Pembroke	160	180	
	The n	umber of lot	s currently	tabulated	7	Bushland	140	175	
	on M	ap 2 are as fo	ollows:		8	Golftown	140	175	
					9	Greenbridge	210	225	
		Precinct	Yi	eld		0.00			
	No.	Name	Minimum Yield	Maximum Yield					
	1	Rural	100	170					
	2	Fairways West	50	80					
	3	Fairways East	230	250					
	4	Highlands	170	190					
	5	Greenbridge	180	200					
	6	Pembroke	160	180					
	7	Bushland	50	80					
	8	Golftown	50	80					
	9 Total	Greenbridge Yield: 1165 Lot	70	125					
Part 2.1		or to determi		nnlication	Amond	the control to sta	to the followin	α.	The total number of lots in the
(Bingara		or to determi Ibdivision the			Amenu	the control to Sta	te the following	5.	Urban Release Area was revised
, ·	•	be satisfied t		•	Drior to	determining any o	application for	subdivision the	from 1165 to 1800 as a result of the
Gorge) Control		-							
3		opment of th				t authority must b	-		NSW Land and Environment Court
		will not resul	t in more t	nan <u>1165</u>		oment of this Urba		i wiii not resuit in	Proceedings in 2016.
2 . 2 . 4	residential lots.				han <u>1800</u> residenti			TI 20461 1 15 1	
Part 2.1	10. The ecologically sensitive land			,	•	•	recinct must ensure	The 2016 Land and Environment	
(Bingara		ined in precii	=	-		•		gybark creek must	Court Judgement enabled the
Gorge) Control	map .	2 of this volui	me) must k	pe retained	be suite	ably treated to ma	tch pre-develo _l	oment flows.	removal of some vegetation through

DCP Clause	Current Control	Proposed Amendment	Reason for Proposed Amendment
10	and any development within this		the Ecologically Sensitive Land
	precinct must ensure that any		through the construction of fire trails
	stormwater that drains to Stringybark		and pedestrian walkways and so the
	creek must be suitably treated to match		control needs to be modified to
	pre-development flows.		reflect the judgement. The ESL is
			suitably protected through the
			Biodiversity Layer within Council's
			LEP.
Part 2.1	Not applicable	Update section in the DCP relating to Bingara Gorge to	To ensure that Controls are
		reflect recent Court Case	consistent with Land & Environment
			Court Judgment and prevent
			unnecessary variation requests.
Part 2.5	Contains numerous controls for	Delete whole part.	The Clearview Planning Proposal was
Clearview (all	Clearview Planning Proposal site.		refused by the NSW Greater Sydney
controls)			Commission and will not be
			proceeding.

Volume 3 – Subdivision

DCP Clause	Current Control	Proposed Amendment	Reason for Proposed Amendment
N/A	This volume does not currently	Include a section in the DCP volume that relates	The subdivision of an existing dual
	contain a section specifically relating	specifically to the subdivision of an existing dual occupancy	occupancy development is currently
	to the subdivision of an existing dual	development.	assessed under the general
	occupancy development.		subdivision volume. This means that
			the subdivision of an existing dual
			occupancy is often required to
			comply with a number of controls
			which should not apply.

DCP Clause	Current Control	Proposed Amendment	Reason for Proposed Amendment
3.6 Tahmoor East (Control 1)	This section of the DCP relates to a large residential release area in East Tahmoor.	· ·	The amended structure plan will reflect current approved subdivision applications and provide a more integrated road network.
	The current control includes a structure plan with an indicative layout for roads, drainage etc which future subdivision applications must adhere to.		The revised plan will result in less variation requests as the road locations in future subdivision applications will be able to connect with the roads already approved in previous subdivision applications and have greater regard for the constraints of the land.

Volume 4 – Residential Development

DCP Clause	Current Control	Proposed Amendment	Reason for Proposed Amendment
Contents	N/A	The table at the front of the volume which describes	Improve useability.
Section		certain lot types relating to various size ranges should be	
		included in the contents page.	
1.2 Objectives	Objective 1.1:	Amend wording to state the following:	Improve wording and useability of
			objective.
	1.1 To ensure that in-fill development is	1.1 to ensure that infill development does not detract from	

DCP Clause	Current Control	Proposed Amendment	Reason for Proposed Amendment
	compatible with existing landscape characters.	the existing landscape character.	
1.2 Objectives	Objective 1.2:	Amend wording to state the following:	Improve wording and useability of objective.
	1.2 To establish an aesthetically pleasing landscape character for residential areas.	1.2 to enhance the landscape and streetscape character through considerate and attractive design.	
1.2 Objectives	Objective 1.3:	Amend wording to state the following:	Improve wording and useability of control.
	1.3 To create attractive streetscapes and	1.3 to create attractive streetscapes and landscapes	
	ensure that development does not	through quality built form and by ensuring that	
	dominate the landscape by excess bulk,	development does not dominate through excessive bulk,	
	height or inappropriate scale.	height or inappropriate scale.	
1.2 Objectives	Objective 2.1:	Amend wording to state the following:	The current objective is unclear as to what is meant by practical for
	2.1 To ensure that dwellings have access	2.1 To ensure a clear path of travel between parking	occupants.
	to car parking that is practical for occupants.	spaces and the dwelling.	
1.2 Objectives	Objective 14.1:	Amend to state the following:	Several controls (particularly those relating to Secondary Dwellings in
	14.1 to ensure that this plan is consistent	14.1 to ensure that this plan is consistent with the	residential zones and boarding
	with the framework established by State	framework established by State Environmental Planning	houses) have been amended to
	Environmental Planning Policy (Exempt	Policy (Exempt and Complying Development Codes) 2008	improve consistency with the
	and Complying Development Codes) 2008	and the State Environmental Planning Policy (Affordable	Affordable Housing SEPP and this
		Rental Housing) 2009.	should be reflected in the objective.
Part 2.2	2. Attached dual occupancies (including	Attached and detached dual occupancies (including	There is an error in the current
Residential	ancillary developments) in the B4 Mixed	ancillary developments) in the B4 Mixed Use Zone shall be	control. It only states attached dual
Development	Use Zone shall be assessed as though it	assessed as though it were undertaken in the R2 Low	occupancies in the B4 zone are to be
in the B4	were undertaken in the R2 Low Density	Density Residential Zone.	assessed as though they are in the
Mixed Use	Residential Zone.		R2 zone, which means that there are

DCP Clause	Current Control	Proposed Amendment	Reason for Proposed Amendment
Development			no controls for detached dual
Zone (Control			occupancies in the B4 zone.
2)			
Part 2.9 Non-	2.9 Non-Residential Development	2.9 Land Use Conflict	The control has been re-worded so
Residential			that its intent is clearer.
Development	Objectives	Objective	
	1. To ensure that residential developments	1. To reduce potential land use conflict with an existing	
	are undertaken with due regard to other	adjoining land use.	
	forms of development in the vicinity.		
		Controls	
	Controls	1.Residential development shall not impede the operation	
	1. Development subject to this volume	of existing non-residential development in the vicinity	
	must demonstrate that it will not result in	including (without limitation):	
	unreasonable impacts on existing non-	a. Agriculture	
	residential development in the vicinity	b. Education Facilities	
	including (without limitation):	c. Recreation Facilities	
	a. Agriculture	d. Industries	
	b. Education Facilities	e. Business Undertakings.	
	c. Recreation Facilities		
	d. Industries		
	e. Business Undertakings.		
2.10 Special	1. Where a door is provided which has	Delete Control	There are several reasons for this
Requirements	direct access (within 3 metres) to a		control being deleted as follows:
for Parking	parking area, the door shall be consistent		
Areas near	with the following requirements:		There is no requirement for a
Dwellings			dwelling that is completed as
_	a) The door leaf shall swing into the		complying development under
	dwelling and not into the garage or		the Exempt and Complying Code
	parking area; and		to meet such a requirement;

DCP Clause	Current Control	Proposed Amendment	Reason for Proposed Amendment
	b) No sliding or concertina door of any type shall be used; and c) The door leaf shall be fitted with a hydraulic self-closing fixture that is a minimum size 2 spring strength in accordance with AS4145.5. Note: In the case of unusually high or heavy doors, windy or draughty conditions, or special installations a larger power size of door closer should be used; and d) Any door latch or passage set shall be installed at a minimum of 1500mm above finished floor level; and e) Any bolt or function that could, in normal usage, render a door leaf non-self-latching shall not be incorporated. Note: A non-self-latching bolt (e.g. a dead bolt) will prevent the door from closing if left protruding while the door is open. Any electrically operated locking devices or bolts shall be self-latching in the event of power failure and any activation switches installed 1500mm above finished floor level; and f) If pairs of doors are used both leaves are to be self-closing and self-latching and shall include a selective sequence closing device.		The Building Code of Australia has not included any requirements for child latches to residential development. The BCA does include child restriction devices for first floor windows, so there are conditions in there relating to child safety issues but no such requirement for a front door. The control is unreasonable for a person building a house where children are not currently, or are unlikely to ever live in the house. The control places an unreasonable cost and time constraint in people constructing a single dwelling on a site.

DCP Clause	Current Control	Proposed Amendment	Reason for Proposed Amendment
	Note : For the purpose of this control a parking area includes, but is not limited to an attached or detached garage, car port or an open hardstand car parking space.		
3.7 Ancillary Buildings (Town Centre Residential Lots, Residential Small Lots and Standard Residential Lots) Control 5.	Control 5: Any façade visible from any public road must have no stretch of straight wall greater than 10.0 metres in length.	Delete Control.	The maximum floor area for an ancillary building on a town centre residential, residential small lot or standard residential lot is 120m². It would be unreasonable in many cases to require articulation in the wall for a wall of around this length. A straight wall of this length would likely have minimal impact in residential zones.
3.7 Ancillary Buildings (Town Centre Residential Lots, Residential Small Lots and Standard Residential Lots) Control 10.	Control 10 states the following: Ancillary buildings shall be located no less than 1.0m behind the front building line of the dwelling on primary road frontages and the secondary front building line for secondary frontages.	Amend to state the following: Ancillary buildings shall be located no less than 1.0m behind the front building line of the dwelling on the primary road frontage. Ancillary buildings shall be setback no less than 1.0 on the secondary street frontage on corner lots.	On smaller residential lots it is unreasonable in many cases to require a shed to be behind the frontage of the dwelling on the secondary street of a corner lot. Particularly in situations where the dwelling may be setback may be setback a substantial distance from the secondary street frontage.
3.7 Ancillary Buildings	Control 11 states the following:	Amend to state the following:	This control is amended to make it clear that the control applies to rear

DCP Clause	Current Control	Proposed Amendment	Reason for Proposed Amendment
(Town Centre Residential Lots, Residential Small Lots and Standard Residential Lots) Control 11.	Ancillary buildings shall be set back in accordance with the requirements of the Building Code of Australia.	Ancillary buildings shall be achieve a side and rear set back in accordance with the requirements of the Building Code of Australia.	and side setbacks only and not front setbacks.
3.7, 3.8 and 3.8 Ancillary Buildings on all lots (Maximum permissible floor area control).	Each of these sections contains a control prescribing a maximum floor area.	It is proposed to amend this to roof area.	The current application of floor area only applies to the enclosed area of a structure, which has resulted in applications proposing large awnings attached to the shed by which there are no controls. The floor area captures mezzanine areas within the shed, which is not the intent of the control. The intent of the control is to protect the appearance and visual impact of the structure.
Part 3.8 Ancillary Buildings (Large Lot Residential Lots) Control 5.	Control 5 currently states: Any façade visible from any public road must have no stretch of straight wall greater than 10.0 metres in length.	Delete Control.	The length of walls will likely be determined by the maximum floor area control. The likely length of the wall of an ancillary building that complies with the maximum floor area would be unlikely to require a break in the wall.

DCP Clause	Current Control	Proposed Amendment	Reason for Proposed Amendment
Part 3.9 (Rural	Control 7:	Amend to state the following:	On rural lifestyle and rural lots, the
Lifestyle and			dwelling is often located a
Rural Lots)	Ancillary buildings shall be located no less	Ancillary buildings shall be setback no less than 1.0m	substantially distance from a
Control 7.	than 5.0m behind the front building line of	behind the front building line of the main dwelling on the	Secondary Street boundary (and in
	the dwelling on primary road frontages.	primary road frontage.	many cases a primary street
			boundary as well). The requirement
			for an ancillary building (particularly
			a detached garage or minor
			structure) to be located behind both
			street frontages on a corner lot is
			too onerous.
3.9 (Rural	Control 8:	Replace with the following:	The control requiring the secondary
Lifestyle and			frontage setback on corner lots to be
Rural Lots)	Ancillary buildings shall be located no less	Ancillary buildings shall be located no less than 5.0m from	behind the building line of the
Control 8	than 1.0m behind the front building line	the secondary street frontage on Rural Lifestyle Lots and	dwelling is onerous, particularly in
	of the secondary street frontage on	10.0m from the secondary street frontage on Rural Lots on	cases where the building line of the
	corner lots.	corner lots.	dwelling is a large distance.
3.9 (Rural	Control 9:	Amend to state the following:	There are some lots in rural zones
Lifestyle and			(particularly a section of rural zoned
Rural Lots)	This control states the following:	Ancillary buildings shall be set back no less than 5.0m from	land in Douglas park) which
Control 9		side and rear boundaries. A side setback of 2.5m will be	incorporates long and narrow lots
	Ancillary buildings shall be set back no	considered for narrow lots which are 25.0m or less in	and a reduced setback for ancillary
	less than 5.0m from side and rear	width.	buildings on these sites is considered
	boundaries.		appropriate.
Part 3.10	Control 8 currently states the following in	It is recommended that it be re-worded as follows:	Provide greater clarity of the control.
(Single	regards to single dwellings on battle-axe		
Dwellings on	lots:	The minimum setback to the front and rear boundaries	
Battle axe		shall be 3.0m.	
allotments)	The minimum setback to the front and		

DCP Clause	Current Control	Proposed Amendment	Reason for Proposed Amendment
Control 8.	rear boundaries shall be 3.0 metres.	In this control the front boundary refers to the rear boundary of the lot immediately forward of the subject lot in a battle axe style subdivision.	
Part 3.12 Car Ports Control 5	Control 5 states the following: Car Ports shall be setback a minimum of 1 metre behind the front building line of the dwelling or 5.5 metres from the front street boundary, whichever is greater.	It is proposed to amend the control to state the following: Car Ports shall be setback a minimum of 1 metre behind the front building line of the dwelling.	On smaller lots (for example town centre residential lots where the minimum setback for a dwelling is 3.0m), the 5.5m setback requirement for a carport is unreasonable. The car port still needs to be at least 1m behind the front building line of the house
Part 3.14 Secondary Dwellings (Whole Part)	Whole Section	See attachment 3	under the amended control. The following amendments have been made to the section relating to Secondary Dwellings: It has been split into two sections (one section for residential zones other than R5 and the other for
			rural, environmental and R5 zoned land); • The residential section has been made consistent with the State Environmental Planning Policy (Exempt and Complying Development Code) (with the exception of levels of cut that are allowed); • Several onerous controls have

DCP Clause	Current Control	Proposed Amendment	Reason for Proposed Amendment
			been removed.
			These amendments have been reflected in two new sections (Secondary Dwellings in Residential Zones other than R5 zones, and Secondary Dwellings in Rural and Environmental Zones) which are outlined in attachment 3.
Part 3.15 (Dual Occupancy Development	The control currently states: For proposed dual occupancy dwellings in	It is proposed to add the following additional text to the control:	Provide greater clarity of control and when it applies.
in R2 and R3	which the configuration of the two	" so that each dwelling shall be on a subdivided lot which	
zones) Control	dwellings would be side by side, the minimum frontage of the original lot shall be no less than 24 metres.	has a minimum frontage of 12m".	
Part 3.15 (Dual Occupancy	No more than 50% of the front façade shall be garage doors.	Amend to state as follows:	Provide greater clarity of the control.
Development in R2 and R3 zones) Control 17		No more than 50% of the front façade for each dwelling shall be garage doors.	
3.15 (Dual Occupancies in	Control 18 currently states the following:	Amend to state the following:	Provide greater clarity of whether the control applies to each individual
R2 and R3 zones) Control 18	The number of garage doors visible to the street shall be limited to 3. In this control a double garage door shall be counted as 2 doors.	The number of garage doors visible to the street from the total development shall be limited to 3. In this control a double garage door shall be counted as 2 doors.	dual occupancy dwelling or the total development.

DCP Clause	Current Control	Proposed Amendment	Reason for Proposed Amendment
		This control does not apply to corner lots where each	
		dwelling is facing onto alternate streets.	
3.17 Medium Density	Control 16 states the following:	It is proposed to amend the control to the following:	It may be reasonable for some dwellings in large medium density
Development (Control 16)	16. Medium Density Developments must not:	16. Medium Density Developments must not:	developments to have some dwellings with the same or a similar
	 Have a repeated façade; 	Have a repeated façade;	design provided that these do not face the street.
	Trave a repeated juguae,	In medium density developments involving a large number	rade the street.
		of dwellings, repeated facades may be considered throughout the development provided that there are no	
		repeated facades in a row of dwellings which face a public road.	
Part 3.17	Controls 18 through to 20 state the	It is proposed to replace these controls with the following:	Medium Density Development in
Medium	following:		only permitted in the R3 Medium
Density		The minimum front setback for the dwelling closest to the	Density Zones across the Shire and
Development (Controls 18 -	18. Where there is a dwelling on each adjoining lot, the setback for the	street in a medium density development is 6.5 metres.	most of these are located around existing, established townships.
20)	dwelling(s) fronting the primary road	Minor ancillary structures such as bin storage enclosures,	
	shall be the average setback of the	postal box facilities etc may be located within the front	The front setbacks of existing
	existing adjoining dwellings plus or	setback treatment. Council may require such structures to	dwellings in these areas are typically
	minus 10%. Such a setback shall be no	be screened through suitable landscape planting or other	quite deep, and if the front dwelling
	less than 4.5m.	means.	of a new medium density
			development is located within +/-
	19. Where there is a dwelling on one		10% of the existing dwellings on
	adjoining lot the front setback for the		adjoining lots then the additional
	dwelling(s) fronting the primary road shall		dwellings in the medium density
	be plus or minus 10% of the setback of the		development in many cases would
	adjoining dwelling. Such a setback shall be		not be possible, which would be

DCP Clause	Current Control	Proposed Amendment	Reason for Proposed Amendment
	no less than 4.5m.		contrary to the objectives of the R3
			zone.
	20. Where there is no dwelling on an		
	adjoining lot the front setback for the		
	dwelling(s) facing the primary road shall		
	be 4.5m for a lot with an area less than		
	900m2 and 6.5m for other residential lots.		
Part 3.20 (Control 6)	The control currently states:	Amend the word "with" to say "within".	Amend grammatical error.
	Shop top housing must only be provided		
	with 400m of an area of eligible public		
	open space. In this clause eligible public		
	open spaces means an area of public		
	park with an area no less than 3,000m2		
	and with children's play equipment and		
	restrooms. Nothing in this control		
	prevents an applicant from proposing		
	works to enhance a public park to make		
	it an eligible public open space.		
	it an eligible public open space.		

Volume 5 – Commercial and Community Uses

DCP Clause	Current Control	Proposed Amendment	Reason for Proposed Amendment
Part 2.3	The current control states the	It is proposed to amend the minimum glazing requirement	The requirement for such a large
(Control 7)	following:	to 50%.	portion of the front of a building to
			provide glazing is quite onerous and
	Commercial developments must have		limits the ability for a façade to be

active frontages for the majority of the	treated or activated by other
total frontage of the development to	measures. The requirement for 75%
public spaces including roads and	of a building frontage to be glazed is
reserves. An active frontage must have	difficult to achieve for small
a minimum of 75% glazing area which	commercial buildings and has been
must be transparent.	varied numerous times. 50% is
	considered more appropriate.

Volume 6 – Tourism and Events

DCP Clause	Current Control	Proposed Amendment	Reason for Proposed Amendment
Part 3.5 Events	This objective states the following:	It is proposed to delete the word "market" and replace	Appears to be a typographical error.
(Objective 2)		with the word "event".	
	2. To ensure markets don't have		
	environmental impacts.		

Volume 7 – Industry and Infrastructure Uses

No amendments proposed.

Volume 8 – Primary Agricultural and Rural Uses

DCP Clause	Current Control	Proposed Amendment	Reason for Proposed Amendment
Part 3.3	The current control states:	It is proposed to amend the control to state the following:	There is currently no Blue Book Code
Intensive			of Practice for animal care. DPI has
Livestock	Development must be in accordance	"Development must be in accordance with the relevant	advised that they previously had a
Agriculture	with the "Blue Book" Code of Practice	NSW Department of Primary Industry Codes of Practice."	blue book called Animal Care that
(Section 3.3.1)	for animal care produced by the NSW		related to standard operating
Control 2	Department of Primary Industries.		procedures for Departmental

Officers using animals in research. It	
was never intended to use for	
general animal welfare matters.	

Proposed new Types of Development not requiring notification shown in RED.

The purpose of this part is to ensure that members of the public potentially affected by a proposed development are informed and have an opportunity to input into the assessment process before a final decision is made on a development application. It outlines Council's notification and advertising procedure for development applications.

4.1 Development Applications to be notified

Notification of development applications will be required except where Council consider that the potential for adjoining and nearby land to be adversely affected by the development is minimal.

Notification is not required for the development types listed in Table 1 below so long as the criteria in the right hand column is met.

Development types where notification is not required:

Type of Development	Criteria which excludes the development from requiring
	notification
Single Storey Dwelling House (including alterations and additions	 No other Dwelling House located on the same allotment Finished floor levels no greater than 1m above or below the natural ground level Complies with Council's building line setbacks prescribed in this plan For single storey dwellings - No walls less than a metre from the boundary For two storey dwellings - be setback at least 10.0m from side boundaries. Total floor area of less than 430m² No more than 2 garage doors visible from the street Have no other dwelling house located on the same allotment Not located on a lot containing a Heritage Item or within a Heritage Conservation Area.
Carports (residential) Awnings and Pergolas (residential)	 Relates to a residential use of the land; Complies with Council's building line setbacks in this plan Setback from side boundaries is no less than 1.0m No taller than 4m above ground level (existing) Not located on a lot containing a Heritage Item or within a Heritage Conservation Area. Relates to a residential use of the land Complies with Council's building line setbacks in this plan Setbacks from side boundaries are no less than 1m No taller than 4m above existing ground level
	Not located on a lot containing a Heritage Item or within a Heritage Conservation Area.
Gazebos (residential)	 Relates to a residential use of the land Complies with Council's building line setbacks in this plan Setback from side boundaries no less than 1m

	No taller than 4m above existing ground level
	Not located on a lot containing a Heritage Item or within
	a Heritage Conservation Area.
Retaining Walls (residential)	Relates to a residential use of the land
	No more than 0.6m high
	Setback from side and rear boundaries is no less than
	2.5m
	Located behind or beside the dwelling.
Swimming Pools	Relates to a residential use of the land
(Residential)	Setback from side and rear boundaries no less than 1m
	Located in the rear yard or on a corner lot, behind the
	front and secondary street setbacks of the dwelling
	No coping or decking more than 0.5m above ground level
	(existing).
Decks and Balconies	Relates to a residential use of the land
(Residential)	No more than 0.5m above ground level (existing)
	Setback at least 10.0m from any boundary
Residential Outbuildings	Relates to a residential use of the land
	Complies with the building line setbacks in this plan
	Located in a residential zone (other than R5 Large Lot
	Residential)
	Setback from any boundary is no less than 900mm
	No higher than 3.5 metres above the natural ground level
	Can accommodate a maximum of two car parking spaces
	Floor area less than 50m ²
Rural Outbuildings	Relates to a residential use of the land
_	Located on land zoned R5, RU1, RU2, RU4 or E4
	Complies with the building line setbacks contained within
	this plan
	Setback from any boundary is no less than 10.0m
	No higher than 5.0m above natural ground level
	Floor area less than 100m²
Telecommunications	Low impact facilities as defined by the legislation of the
Facilities	Commonwealth
Tree Removal (residential)	Removal of 10 trees or less
	Located in Residential zoned land
Tree Removal (Rural)	Removal of less than 10m² of vegetation
	Located on rural zoned land
Tree Removal (Agricultural)	Located on RU1 or RU2 zoned land
	Removal required for the purposes of agriculture
Demolition	Demolition of a building or structure that would have
	been subject to another exemption in this clause if it
	were being proposed as a new building.
Septic Tanks	No notification required.
Rainwater Tanks	No notification required.
Strata Subdivision of Existing	Existing building is lawful and complies with the Building
Buildings	Code of Australia.
Subdivision of existing dual	On land zoned R2, R3 or B4
occupancy	Existing building(s) is/are lawful
	3 30,7,

T	
Health Services Facility	On land zoned B1, B2 or B5 and
	Wholly located within an existing commercial building
Kiosk	On land zoned B1, B2 or RE2
Internal works to an existing	Does not affect the height, footprint or external
building	appearance of the building
Home Occupations	Where in the responsible Council Officer's opinion the
	proposed new use is unlikely to result in land use conflict
	due to noise, hours of operation or traffic generation
Minor Commercial external	Works are not proposed to a Heritage Item or to a
building Alterations (Additions	building within a Heritage Conservation Area.
Alterations/Additions	Does not increase the height of the building.
Channe of one of an eviction	Does not create additional shops/units.
Change of use of an existing	Proposed use is permissible in the zone
building from one type of commercial use	Adequate car parking is provided
commercial use	Where in the responsible Council Officer's opinion the
	proposed new use is unlikely to result in land use conflict
	due to noise, hours of operation or traffic generation
	In a business zone Contained within an existing building
Change of use from one type	Contained within an existing building
of light industry to another	Proposed use is permissible in the zone Adamysts connection is provided.
type of light industry	Adequate car parking is provided Where in the responsible Council Officer's oninion the
type of light industry	 Where in the responsible Council Officer's opinion the proposed new use is unlikely to result in land use conflict
	due to noise, hours of operation or traffic generation
	In an industrial zone
	Contained within an existing building
	 The land does not adjoin any residential, rural,
	environmental or open space zone;
Secondary Dwellings	The lot is within a rural or environmental zone and is
	greater than 2 hectares
	Will not result in any more dwellings than the principal
	dwelling and the secondary dwelling on the site.
	 Is consistent with the setback requirements for
	Secondary Dwellings in rural zones contained in Volume 4
	of this Plan.
Minor Environmental	No notification required.
Protection Works	
Signage	Within a business or industrial zone
	 Does not require advertising under SEPP 64
	Is not illuminated
	• Is not attached to a heritage item, on a lot containing a
	heritage item or within a heritage conservation area
	Is not in association with a restricted premises
Works that are required in	No notification requirements.
response to an emergency	
situation (such as a natural	
disaster event, e.g. a flood).	

Any person may lodge an application to modify a <u>development</u> consent under Section 96 of the Environmental Planning and Assessment Act, 1979 provided that the changes would result in substantially the same development as that originally approved.

Type of	Type of modification	Who is to be notified			
modification application (i.e. under what section of the Act)		No notification required	Adjoining owners/ residents	Previous Submitters	Other
\$ 96(1)	correction of minor errors, misdescriptions and miscalculations	~			
S 96(1A)	Changes that would have minimal environmental impact			~	*
S 96(2)	Other changes		*	✓	*
S 96(AB)	Modifications to development consents		*	~	*

★Council may determine to carry out additional notification or advertising of any application under depending on the nature of the changes and whether Council sees it in the public interest to do so.

Court

Attachment 4 - Amended Controls for Secondary Dwellings

Secondary Dwellings in Residential Zones (other than R5 Large Lot Residential Zones)

Cor	ntrol		Objectives (refer to
			clause 1.2)
Bui	Iding Design		
1		covered by buildings shall	1.2, 1.3, 3.1, 6.1 and
	not exceed the following:	, ,	6.2
	Lot size	Site coverage	
	<700	60%	
	700-1500	50%	
	1500-4000 4000>	40% N/A	
2			12 12 12
		velling shall have the clear shed or a small dwelling. A	1.2, 1.2, 1.3
		e a hybrid of a shed and a	
	dwelling is not permitted.	o a myona or a onea ana a	
	However, any Secondary	Dwelling that is located	
		dwelling must have the	
		a small dwelling and not	
	a shed.		
3	•	st not be in the form of a	1.2, 1.3, 14.4 and 14.5
4	converted shipping contain		4040444
4	The Secondary Dwelling m	ust include the following.	1.2, 1.3, 14.4 and 14.5
	1) A minimum of one h	ahitable room: and	
	,	acilities for the preparation	
	and cooking of food	• •	
	3) A bath or shower;		
		cilities, comprising at least	
		pace in the same room for	
	a washing machine;		
	5) A closet pan (toilet)		4040
5		and colours incorporated	1.2, 1.3
	the existing character of the	must be compatible with	
6	*	crease the natural ground	1.2, 1.3, 5.1 & 6.2
	level by more than 1.0m	ordado trio riaturar ground	1.2, 1.0, 0.1 0.2
7		.0m below natural ground	1.2, 1.3, 4.1, 6.2 & 9.1
		² and 2.0m below natural	
	ground level for all other lo		
8		ng is visible from the street	1.2, 1.3, 4.2
		xe lot and is not obscured	
		pal dwelling, fencing, or	
	vegetation, it must achieve	tne rollowing:	
	• Any front foods my	jet have no etrotoh of blank	
	• Any front raçade mu wall greater than 5.0	ist have no stretch of blank	
	wan greater triali 3.0	/ IIICII C3.	

			ive no stretch of	
9		Ill greater than 10 ade must not have	e a stretch of blank	1.2, 1.3
	wall greater than 1		ou ou out on on blank	1.2, 1.0
10	A Secondary Dwe		5.1	
44	single storey.	D. III	. 1 6 1 . 6 (1	
11		•	ed forward of the	
	main dwelling, it sl	nali achieve the ic	mowing.	
	The front fa	acade is to be pro	vided with at least	
			indow looking onto	
	a public roa		· ·	
			door on the front	
0-4		he dwelling.		
Set	backs	in the use of c	ontrol 13 and 14	
			ish the adjoining	
	lots.			
13		nere there is a	dwelling on each	1.1, 1.2, 1.3
	adjoining lot:			
	. Where there is	a dwalling on ooo	h adiaining lot the	
			h adjoining lot, the welling from any	
			ge setback of the	
		ng dwellings plus		
			uilding line of the	
1.1	main dwelling o		dualling on one	111010
14	adjoining lot:	ilere triere is a	dwelling on one	1.1, 1.2, 1.3
	<u>aajoninig lot.</u>			
			e adjoining lot, the	
			welling from any	
			ge setback of the	
	existing adjoinir	ng dwelling plus o	r minus 10%; or	
	 Equal to or be 	hind the front b	uilding line of the	
	main dwelling o			
15	Front setback who	ere there are no	dwellings on either	1.1, 1.2, 1.3, 14.1
	of the adjoining all	otments:		
	Where there are	no dwellings on	aither adjoining lot	
			either adjoining lot re to the following	
	minimum front se			
		<u></u>		
	Lot Size		mum Setback	
	<300m ²		3m	
	300-900m 900-1500n		4.5m 6.5m	
	1500>m ²		10.0m	
16	The minimum side			1.1, 1.2, 1.3, 14.1
			T == -	
	Lot Size	Single Storey	Single Storey	
		Dwelling	Dwelling	

	2 2 2				T
	<900m ²	0.9	9m	0.9m + one	
				quarter of the	
				height greater	
				than 3.8 metres	
	900-1500m ²	1.5	m	1.5m + one	
				quarter of the	
				height greater	
				than 3.8 metres	
	1500m ²	2.5	īm	2.5m + one	
				quarter of the	
				height greater	
				than 3.8 metres	
				than o.o metres	
17	The minimum sid	le setbac	k reauir	ement on corner	1.2, 1.3, 1.4
	lots shall be as fo		- 1		, -,
	Lot size		Minimu	m setback	
	<600m ²		2m		
	600-1500m ²		3m		
	>1500m ²		5 m		
	For the purpose	es of th	is contro	ol, if a lot has	
	contiguous bound	aries with	a road c	or road but is not a	
	corner lot, the lot	t is taken	to have	a boundary only	
	with a primary roa	ıd.			
18	The minimum rea	r setback	shall be	as follows:	1.2, 1.4, 14.1
1					
	Lot Size		Storey	Two Storey	
		Single Dwellin		Two Storey Dwelling	
	<600m ²				
	<600m ² 600-1500m ²	Dwellin		Dwelling	
	<600m ²	Dwellin 3m		Dwelling 8m	
Priv	<600m ² 600-1500m ²	Dwellin 3m 5m		Dwelling 8m 12m	
	<600m ² 600-1500m ² >1500m ² vate Open Space	Dwellin 3m 5m 10m	g	Dwelling 8m 12m	3.1, 6.1
	<600m ² 600-1500m ² >1500m ² vate Open Space The Secondary	Dwelling 3m 5m 10m	g must ac	Dwelling 8m 12m 15m	3.1, 6.1
	<600m ² 600-1500m ² >1500m ² vate Open Space The Secondary	Dwelling 3m 5m 10m	g must ac	Dwelling 8m 12m 15m thieve a principal	3.1, 6.1
	<pre><600m² 600-1500m² >1500m² vate Open Space The Secondary area of private of following:</pre>	Dwelling 5m 10m Dwelling pen space	must ace at grou	Dwelling 8m 12m 15m thieve a principal and level with the	3.1, 6.1
	<pre><600m² 600-1500m² >1500m² vate Open Space The Secondary area of private o</pre>	Dwelling 5m 10m Dwelling pen space	must ace at grou	Dwelling 8m 12m 15m thieve a principal and level with the	3.1, 6.1
	<pre><600m² 600-1500m² >1500m² vate Open Space The Secondary area of private of following:</pre>	Dwelling 5m 10m Dwelling pen space	must ace at grow	Dwelling 8m 12m 15m thieve a principal and level with the (Rise:Run)	3.1, 6.1
	<600m² 600-1500m² >1500m² vate Open Space The Secondary area of private of following: Gradient no Width no les 	Dwelling Dwelling pen space steeper to steep	must ace at ground than 1:20 metres in	Dwelling 8m 12m 15m thieve a principal and level with the (Rise:Run)	3.1, 6.1
	<600m² 600-1500m² >1500m² vate Open Space The Secondary area of private of following: Gradient no Width no less Must be dires 	Dwelling Dwelling pen space steeper to steeper to steeper to steeper to sectly access	must ace at ground than 1:20 metres in ssible fro	Dwelling 8m 12m 15m thieve a principal and level with the (Rise:Run) any direction	3.1, 6.1
	<600m² 600-1500m² >1500m² vate Open Space The Secondary area of private of following: Gradient no Width no less Must be dired a habitable 	Dwelling Dwelling pen space steeper to steeper to steeper to steeper to sectly access	must ace at ground than 1:20 metres in ssible fro	Dwelling 8m 12m 15m thieve a principal and level with the (Rise:Run) any direction m and adjacent to	3.1, 6.1
	<600m² 600-1500m² >1500m² vate Open Space The Secondary area of private of following: Gradient no Width no less Must be dires 	Dwelling 5m 10m Dwelling pen space steeper to see than 3 is ectly access room, other	must ace at ground than 1:20 metres in ssible from than	Dwelling 8m 12m 15m 15m chieve a principal and level with the (Rise:Run) any direction m and adjacent to a bedroom (i.e. a	3.1, 6.1
20	<600m² 600-1500m² >1500m² vate Open Space The Secondary area of private of following: Gradient no Width no less Must be dired a habitable living area) 	Dwelling 5m 10m Dwelling pen space steeper to see than 3 is ectly access room, other	must ace at ground than 1:20 metres in ssible from than	Dwelling 8m 12m 15m 15m chieve a principal and level with the (Rise:Run) any direction m and adjacent to a bedroom (i.e. a	3.1, 6.1
20	<600m² 600-1500m² >1500m² vate Open Space The Secondary area of private of following: Gradient no Width no less Must be dired a habitable living area Have an area vacy	Dwelling 5m 10m Dwelling pen space steeper to set than 3 is ectly access room, other	must ace at ground than 1:20 metres in the ssible from than than 24	Dwelling 8m 12m 15m 15m chieve a principal and level with the (Rise:Run) any direction m and adjacent to a bedroom (i.e. a	3.1, 6.1 5.1, 5.2
20	<600m² 600-1500m² >1500m² vate Open Space The Secondary area of private of following: Gradient no Width no less Must be dired a habitable living area Have an area vacy A Secondary Dwee 	Dwelling 5m 10m Dwelling pen space steeper to see than 3 is early access room, other and less elling local	must ace at ground than 1:20 metres in ssible from than than 24 ated on t	Dwelling 8m 12m 15m 15m chieve a principal and level with the (Rise:Run) any direction m and adjacent to a bedroom (i.e. a metres.	
20	<600m² 600-1500m² >1500m² vate Open Space The Secondary area of private of following: Gradient no Width no less Must be dired a habitable living area) Have an area vacy A Secondary Dwonot result in unrea 	Dwelling 5m 10m Dwelling pen space steeper to see than 3 in the second, other search second, other search second s	must ace at ground than 1:20 metres in ssible from than than 24 meters on the coverlooki	Dwelling 8m 12m 15m 15m chieve a principal and level with the (Rise:Run) any direction m and adjacent to a bedroom (i.e. a metres.	
20	<600m² 600-1500m² >1500m² vate Open Space The Secondary area of private of following: Gradient no Width no less Must be dired a habitable living area Have an area vacy A Secondary Dwon not result in unread open space or adjoining dwelling 	Dwelling 5m 10m Dwelling pen space steeper to see than 3 is extly access room, other and less essential second second less essential	must ace at ground than 1:20 metres in ssible fromer than than 24 meters of half of half than 24 meters of half of half than 24 meters of	Dwelling 8m 12m 15m 15m chieve a principal and level with the (Rise:Run) any direction m and adjacent to a bedroom (i.e. a metres. the first floor must any into the private pitable rooms of	5.1, 5.2
20	<600m² 600-1500m² >1500m² vate Open Space The Secondary area of private of following: Gradient no Width no less Must be direa habitable living area) Have an area vacy A Secondary Dwo not result in unread open space or adjoining dwelling A window that has 	Dwelling 5m 10m Dwelling pen space steeper to see than 3 in the second of the second	must ace at ground than 1:20 metres in sible from than 24 meters of half ght of 1.3	Dwelling 8m 12m 15m 15m chieve a principal and level with the (Rise:Run) any direction m and adjacent to a bedroom (i.e. a metres. the first floor must ng into the private bitable rooms of more above	
20 Priv 21	<600m² 600-1500m² >1500m² vate Open Space The Secondary area of private of following: Gradient no Width no less Must be direa habitable living area) Have an area vacy A Secondary Dwo not result in unread open space or adjoining dwelling A window that has 	Dwelling 5m 10m Dwelling pen space steeper to see than 3 in the second of the second	must ace at ground than 1:20 metres in sible from than 24 meters of half ght of 1.3	Dwelling 8m 12m 15m 15m chieve a principal and level with the (Rise:Run) any direction m and adjacent to a bedroom (i.e. a metres. the first floor must any into the private pitable rooms of	5.1, 5.2
20 Priv 21	<600m² 600-1500m² >1500m² yate Open Space The Secondary area of private of following: Gradient no Width no less Must be direa habitable living area) Have an area A Secondary Dwo not result in unreadopen space or adjoining dwelling A window that has the floor level will potential for overlet 	Dwelling 5m 10m Dwelling pen space steeper to see than 3 in the second, other second, other second is a sonable of windows second in the secon	must ace at ground than 1:20 metres in sible from than 24 meters of half ght of 1.3	Dwelling 8m 12m 15m 15m chieve a principal and level with the (Rise:Run) any direction m and adjacent to a bedroom (i.e. a metres. the first floor must ng into the private bitable rooms of more above	5.1, 5.2
20 Priv 21	<600m² 600-1500m² >1500m² yate Open Space The Secondary area of private of following: Gradient no Width no less Must be direa habitable living area) Have an area yacy A Secondary Dwenot result in unreadopen space or adjoining dwelling A window that has the floor level window that has the floor level windows t	Dwelling 3m 5m 10m Dwelling pen space steeper to see than 3 in the see thad 3 in the see than 3 in the see than 3 in the see than 3 in the	must ace at ground than 1:20 metres in ssible fromer than than 24 meters of half ght of 1.5 meters in second is a factor of the second in the second is a factor of the second in the	Dwelling 8m 12m 15m 15m chieve a principal and level with the (Rise:Run) any direction m and adjacent to a bedroom (i.e. a metres. the first floor must ng into the private bitable rooms of more above	5.1, 5.2 5.1, 5.2

storage area in a location clear of the private open space area.

Secondary Dwellings in R5 Large Lot Residential Zones, Environmental and rural zones.

Cor	ntrol	Objectives (refer to clause
Bui	Iding Design	1.2)
1	A Detached Secondary Dwelling shall have the	1.1, 1.2, 1.3
l	clear visual character of either a shed or a small	1.1, 1.2, 1.0
	dwelling. A building that appears to be a hybrid of a	
	shed and a dwelling is not permitted.	
2	A Secondary Dwelling must not be in the form of a	1.2, 1.3, 14.4, 14.5
	converted shipping container.	
3	The Secondary Dwelling must include the	1.2, 1.3, 14.4, 14.5
	following:	
	0) 4	
	6) A minimum of one habitable room; and	
	7) Kitchen sink and facilities for the	
	preparation and cooking of food; and 8) A bath or shower;	
	9) Clothes washing facilities, comprising at	
	least one wash tub and space in the same	
	room for a washing machine; and	
	A closet pan (toilet) and wash basin.	
4	External building materials and colours	1.2, 1.3
	incorporated in the Secondary Dwelling must be	
	compatible with the existing character of the	
	locality.	
5	Filling of land must not increase the natural ground	1.2, 1.3, 5.1, 6.2
	level by more than 1.0m.	
6	Cut must be limited to 2.0 metres below natural	1.2, 1.3, 4.1, 6.2, 9.1
<u> </u>	ground level.	404044
7	Any front façade must have no stretch of blank wall	1.2, 1.3, 1.4
8	greater than 5.0 metres in length. Any front façade must have no stretch of straight	1.2, 1.3
0	wall greater than 10.0 metres in length (other than	1.2, 1.3
	those on rural lots)	
9	A side or rear façade must have no stretch of blank	1.2, 1.3
	wall greater than 12 metres (other than those on	1.2, 1.0
	rural lots)	
10	A Secondary Dwelling on a battle-axe lot shall be	5.1
	single storey (other than those on rural lots).	
Set	backs	
11	The Secondary Dwelling must comply with the	1.2, 1.3, 1.4
	setback controls for single dwellings relevant to the	
	size of the lot.	

DCP Variations Statistics (May 2016 to May 2017)

Volume 1 - General

Type of	Type of variation -	Clause	Number	Comment
development	summary			
Subdivision	Mapping of Riparian buffer	9.3.4	10	This related to one subdivision area. However it would affect a number of subdivisions. An additional control which allows the applicant to provide evidence eg Office of Water or a hydrologic report detailing that the waterway is insufficiently defined to allow determination of riparian distances.
Total			10	

Volume 3 - Subdivision

Type of	Type of variation -	Clause	Number	Comment
Subdivision	Access handles min width	2.1.2	4	Further investigation with engineering to determine if change to control is required.
	Road infrastructure	2.1.5	1	No change
	No 2 access handles	2.5.2	2	No change
	Landscaping on access handles	2.5.3	2	No change
Thirlmere East	Staged pathway	3.2.4	4	The control may need to be varied to allow individual subdivisions to construct pathways with consideration for inclusion in Wollondilly Contributions plan for any missing link part of the pathway
Total			13	

Volume 4 – Residential development

Type of Development	Type of Variation -	Clause	No.	Comment
	summary			
Driveways	Sealing of Driveway	2.7	1	No change
	Road access or access handle	2.7.4	2	No change
Total			3	1.9 % Residential variations
		ingle dwel	lings	
Single dwelling	Cnr address St	3.2.8	1	Setbacks are the main issue for
(small lot)	Fencing	3.2.10	1	the various single dwellings and
	Front setback	3.2.18	1	lot sizes. Variation is dependent
	Second setback	3.2.23	1	on specific criteria for each
Single dwelling	Front setback	3.3.19	1	development which needs to be
(standard lot)	2 parking spaces	3.3.31	2	assessed on merit. No change
Single dwelling	Front setback	3.4.18	2	required
(large lot)	Rear setback	3.4.21	1	
Single dwelling	Filling of land	3.6.1	2	No change required.
(rural lots)	Cut	3.6.2	1	
	Height of buildings	3.6.8	1	
	Front setback	3.6.9	2	
Total			16	10.13% Residential variations
		cillary Bui		
Ancillary buildings	Cut	3.7.3	1	
(upto standard lots)	Facade (blank wall)	3.7.6	1	
	Height of building	3.7.7	1	
	Setbacks	3.7.10	3	
Ancillary buildings (large lots)	Height of buildings	3.8.7	1	
	Floor area	3.8.9	2	
	Setbacks	3.8.10	3	
Ancillary buildings (rural)	Filling	3.9.1	1	
	Facade (blank wall)	3.9.3	1	
	Height of buildings	3.9.4	6	
	Floor area	3.9.6	7	
	Front setback	3.9.7	17	May need review
	Other setbacks	3.9.9	5	
Total			49	31.01% Residential variations
	Battle-axe			welling
	Side Setback	3.10.9	2	
Total			2	
	T =	Carport		1
	Front setback	3.12.5	6	

Total			6	
. 3.01	Sec	ondary d		
	Cut	3.14.7	1	
			-	
	Front fac. Blank wall	3.14.8	4	
	Other setbacks	3.14.12	10	
	Other setbacks	3.14.13	2	
	Other setbacks	0.14.10	_	
Secondary	Front setback	3.14.14	1	
Dwellings	Other setbacks	3.14.15	6	
Ü	Front door	3.14.16	17	Proposed change
	Use same	3.14.17	5	- Trapes of the second
	driveway			
	Fr. Fac. Straight	3.14.9	3	
	wall			
Total	1		49	31.01% Residential variations
	Di	ual occup	ancy	
Dual occupancy	Sewer connection	3.15.1	1	
(residential)	Lot Area	3.15.2	3	
,	Lot width	3.15.3	2	
		3.15.6	1	
	50% Garage	3.15.17	1	
	doors			
	No. of gar doors	3.15.18	5	
	Lot area	3.15.20	2	
	Front setback	3.15.23	3	
	Front setback	3.15.24	1	
	Rear setback	3.15.26	2	
	Solar access	3.15.39	1	
Rural dual	Integrated	3.16.13	1	
occupancy	rooflines			
. ,	Land fill	3.16.2	1	
	3 garage doors	3.16.7	1	
	Integrated	3.16.13	1	
	rooflines			
	Appear as 1	3.16.14	1	
	dwelling			
Total			27	17.09% Residential variations
		edium De		
	Traditional orientation	3.17.7	1	
	No mirror image	3.17.16	2	
	etc	3.17.10	_	
	Front setback	3.17.18	1	
	Open space	3.17.29	1	
			5	
	Sh	op top ho	using	
Shop top housing	Balcony/verandah open space	3.20.7	1	
Total	, -p 	I	1	
Total all residentia	al		159	
				<u> </u>

Volume 5 – Commercial and Community Uses

Type of development	Type of variation - summary	Clause	Numbe r	Comment
Commercial	Photovoltaic cell	2.1.7	1	No change
	Glazing on frontage	2.3.7	6	Further investigation to determine whether change is required.
	Facades & CPTED	2.3.8	3	No change
	Driveway crossing width	2.8.2	1	No change
	Kerb & gutter for on- street parking	2.8.3	3	No change – would depend on location.
	Separate service delivery	2.9.1	1	No change – would depend on location and size of development
	1 load/unload space	2.9.2	1	No change
	Bicycle racks	2.9.8	1	Requires review to ensure consistency
	Car parking	2.10.10	5	No change as various types of development
Total			23	

Volume 8 – Primary Agricultural and Rural Uses

Type of	Type of variation -	Clause	Number	Comment
Development	summary			
Boarding Kennel	Separation distances	3.1.1	1	No change
Intensive plant	All weather road	3.4.5.1	1	No change
agric	Landscaping	3.4.6.1	1	No change
Farm buildings	Max size of farm building	3.5.2.3	2	No change
Total			5	

Table detailing variations for each volume

Volume	No of variations	Percentage %
1 - General	10	4.81
3 - Subdivisions	13	6.25
4 - Residential	158	75.97
5 - Commercial	22	10.58
6 – Primary agricultural	5	2.40
Total	208	100.01

Community Engagement Strategy

Wollondilly Development Control Plan 2016

1.1 Introduction

A review of the Wollondilly Development Control Plan 2016 is being undertaken as a continuous improvement measure to improve overall efficiency of development in the Shire.

A development control plan (DCP) is a planning document that contains the detailed rules for development. A DCP is the planning document most used by developers and residents when undertaking development to their property and so it is important that the relevant stakeholders are consulted throughout the process.

This document specifies who will be consulted throughout this review and how this consultation will be undertaken.

As the review is aimed at improving efficiency it is not anticipated that it will result in any contentious changes to the WDCP 2016. This engagement strategy has been framed around this assumption.

1.2 Objectives

- 1. To ensure all stakeholders have access to accurate and clear information about the DCP so that they can understand what it proposes and how it will affect them.
- 2. To ensure all stakeholders have sufficient time to provide feedback on the draft DCP.
- 3. To ensure that the community is generally aware of the DCP and have the opportunity to provide feedback.
- 4. To ensure Councillors are informed throughout the process.

1.3 Councillor engagement

- 1. A newsletter will be sent to Councillors informing them of the review, the Council contact for the review, the timeline for the review and information on how the community will be consulted.
- 2. Following the public exhibition of any proposed changes to WDCP 2016, a report will be prepared for Council on the outcome.
- 3. If required at any time throughout the review a Councillor workshop and/or briefing session will be organised at the request of Council.

1.4 Presentation of information

- 1. The DCP document will be available in the following formats:
- a) Download from the website as a PDF (no charge)
- b) Provided in printed form by post or at the front counter (\$122.50 for the entire document or \$17 for each volume for printing costs) (as per Council's advertised fees and charges 2016/17)

- 2. Council will also provide an explanatory note on the Council website that will include details on who to contact for further information.
- 3. Anyone who receives a written notification of the draft plan will be provided with information on how to download the document from Council's website.

1.5 Written notification

Council will write to the following stakeholders:

- Any applicant that has submitted more than 5 development applications in Wollondilly in the last 3 years.
- Any stakeholder identified by planning staff through their work as potentially having interest in the review.
- Members of relevant Council committees and/or advisory groups
- The proponents for any current or recently made planning proposal

1.6 Advertisements

Council will advertise the DCP exhibition for at least 28 consecutive days and will be advertised in a local newspaper. Information will also be placed on Council's website and on Council's Facebook page and copies of the proposed changes will be made available in Council's library and administration building.

1.7 External Stakeholders

Council's Senior Strategic Planner and Manger of Strategic and Growth will organise to meet with the top six external consultants who have lodged the most development applications with Council in the last 12 months (May 2016 – May 2017). Councillors and the Mayor will generally not be present at such meetings.

1.8 External Stakeholders

- 1. Internal stakeholder consultation has been incorporated into the project plan. Please refer to this document for more information.
- 2. A memo will be sent to all Council planners inviting their feedback during public consultation.

Development Control Plan 2016

Volume 2 – Urban Release Areas



Wollondilly Shire Council



Table of Contents

TABLE	OF CONTENTS	. 2
PART 1	- PRELIMINARY	. 3
1.1	Introduction	. 3
1.2	Objectives	. 3
1.3	Parts of this Volume	. 3
PART 2	- URBAN RELEASE AREAS	. 4
2.1	Wilton Park, Wilton (Bingara Gorge)	. 4
2.2	Marsh Road, Silverdale (Former Lion Safari Park) Error! Bookmark not define	
2.3	Picton, Tahmoor, Thirlmere New Urban Lands (PTT) Error! Bookmark not define	٠d.
2.4	Land Between Picton Tahmoor and Thirlmere (commonly known as PTTAG)Error! Bookma	ırk
not de	efined.	
2.5	Clearview (664, 740 and 760 Thirlmere Way and 25 Star Street, Picton) Error! Bookmark n	ot
define	ed.	



PART 1 – PRELIMINARY

1.1 Introduction

Clause 6.3 of Wollondilly Local Environmental Plan requires a development control plan to address certain matters prior to the grant of development consent for the development of land within an Urban Release Area. This volume details how this Development Control Plan satisfies the requirements of this clause across its volumes.

1.2 Objectives

- 1. To satisfy the requirements of Clause 6.3 of Wollondilly Local Environmental Plan.
- 2. To achieve the objectives of Clause 6.3 of Wollondilly Local Environmental Plan.

1.3 Parts of this Volume

This volume has two parts. The first being this introductory part and the second being the provisions relating to each Urban Release Area.



PART 2 - Urban Release Areas

2.1 Wilton Park, Wilton (Bingara Gorge)

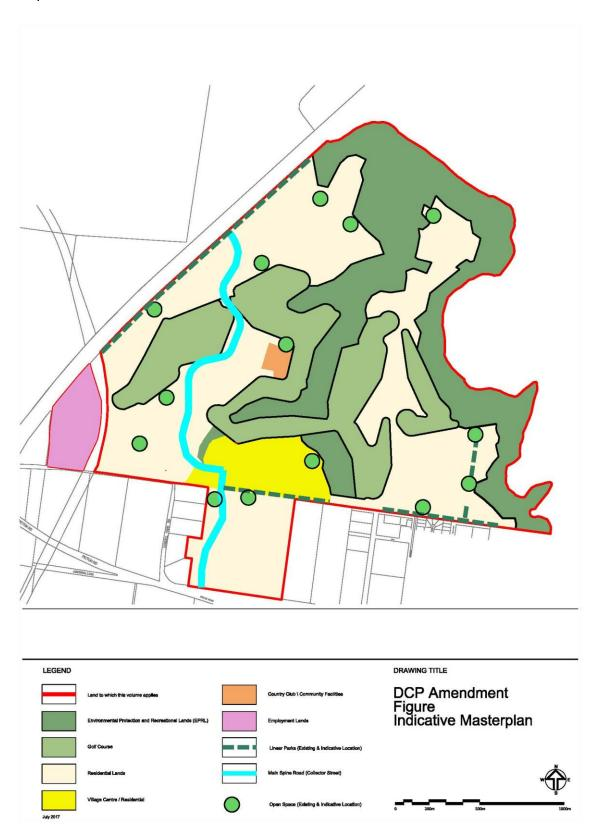
Objectives

- 1. To minimise the risk to life, property and amenity as the result of underground mining activities (including aboveground supporting infrastructure).
- 2. To minimise the risk to life, property and amenity as the result of the underground gas pipeline that runs through the site.
- 3. To ensure development of this precinct has regard for the landscape features of the site and its surrounds.
- 4. To ensure the density of development is controlled so that suitable infrastructure can be provided during relevant stages of the development.
- 5. To limit the overall density of development to ensure that:
 - The precinct is developed in line with the agreed indicative range set out in Map 2: Precinct Allotment Allocation
 - b) The development does not compromise or overwhelm regional infrastructure
- 6. To ensure a consistent road network through the urban release area.
- 7. To promote connectivity with the existing Wilton Village.
- 8. To improve pedestrian access and connectivity between housing, open space networks, community facilities, public transport, local activity centres and schools.



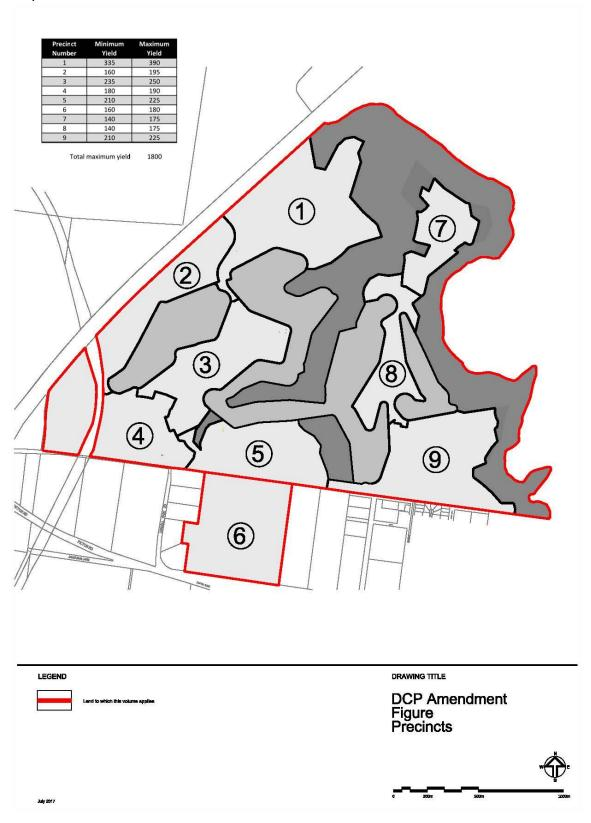
Maps

Map 1: Master Plan



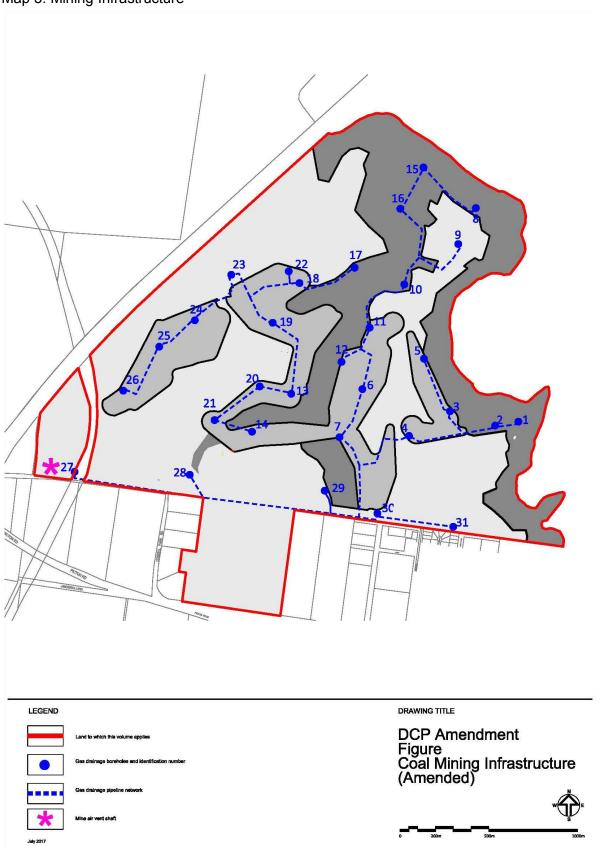


Map 2: Precinct Allotment Allocation



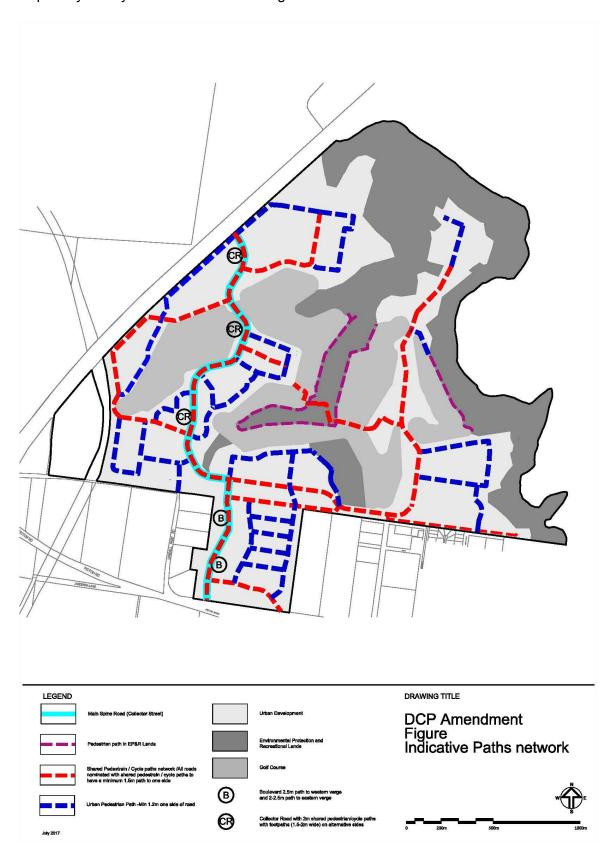


Map 3: Mining Infrastructure





Map 4: Cycleways and Pedestrian Linkages





Controls

- 1. The development is to be generally undertaken in accordance with Map 1: Master Plan.
- 2. Prior to determining any application for subdivision the consent authority must be satisfied that the ultimate development of each precinct is carried out in accordance with the indicative yield outlined in Table 1.

Table 1 Development Precinct Indicative Yields and Total Maximum Yield

Precinct Number	Minimum Yield	Maximum Yield
1	335	390
2	160	195
3	235	250
4	180	190
5	210	225
6	160	180
7	140	175
8	140	175
9	210	225

Total maximum yield

1800

The above table is to be used for indicative purposes only. The distribution of residential allotments across the Development Precincts shall be on a progressive cumulative basis such that the overall lot yield will not exceed 1800 within all precincts.

- 3. Prior to determining any application for subdivision the consent authority must be satisfied that the ultimate development of this Urban Release Area will not result in more than 1,800 residential allotments.
- 4. In controls 2 and 3 a **residential allotment** means any lot that is intended to contain one or more dwellings.
- 5. The consent authority must have regard to the impact of a development on the potential future mining of the site prior to granting consent for that development. It must not grant such a consent unless it is satisfied that the surface development will not unreasonably impact on potential future or current underground mining.
- 6. Cycleways and footpaths shall be provided generally in accordance with Map 4: Cycleways and Pedestrian Linkages contained in this volume.
- 7. Prior to the issue of a relevant Construction Certificate for fire trails, detailed plans showing the location of all threatened species (state and federal) shall be provided.
- 8. Transport infrastructure shall be provided in accordance with the following table.



Table 2 Road Category Design Specifications

Table 2 Road Category Design Specifications								
Road Category	Road Type	Design Speed (km/hr)	Max Daily Flow (veh/day)	Reservation Width (m)	Carriageway Width	Road Profile	Concrete Footpath	Other Criteria/Guidelines
A1	Main Entry Road	50	>6000	32	2 x 6 (with a 7m median)	6.5-6- 7-6- 6.5	Yes	 Road provides a main access to Wilton Parklands Footpaths on both sides of street Cyclists to be provided off carriageway
A1(b)	Main Entry Road - Extension	50	>6000	27.5	2 x 6 (with a 2.5m median)	6.5-6- 2.5-6- 6.5	Yes	Provide main access to Wilton Parklands — with narrower median Footpaths on both sides of the street Cyclists to be provided off carriageway
A2	Main Spine Road – Road from Spine Road to Broughton Street (collector road)	50	6000	22	11	5.5- 11-5.5	Yes	 Principle circulation road – geometry as per state deed Footpaths on both sides of the street Cyclists to be provided off carriageway Road geometry in excess of that minor collector road as defined by AMCORD
A3	Hornby Street Deviation (minor collector road)	50	3000	19	11	3.5- 11-4.5	Yes	On street parking provided on both sides of the road Footpath on one side of street Cyclists to be provided off carriageway Road geometry in excess of that minor collector road as defined by AMCORD
B1	Minor Collector Road	50	3000	16	8	4.0-8- 4.0*	See criteria	 Apply to standard residential streets serving more than 50 lots Footpath on one side of street Cyclists to be provided on street, or off carriageway as per network to be approved by Council Road geometry in excess of that of minor collector road as defined by AMCORD
B2	Local	40	1500	15	7	4.0-7-	See	Apply to standard



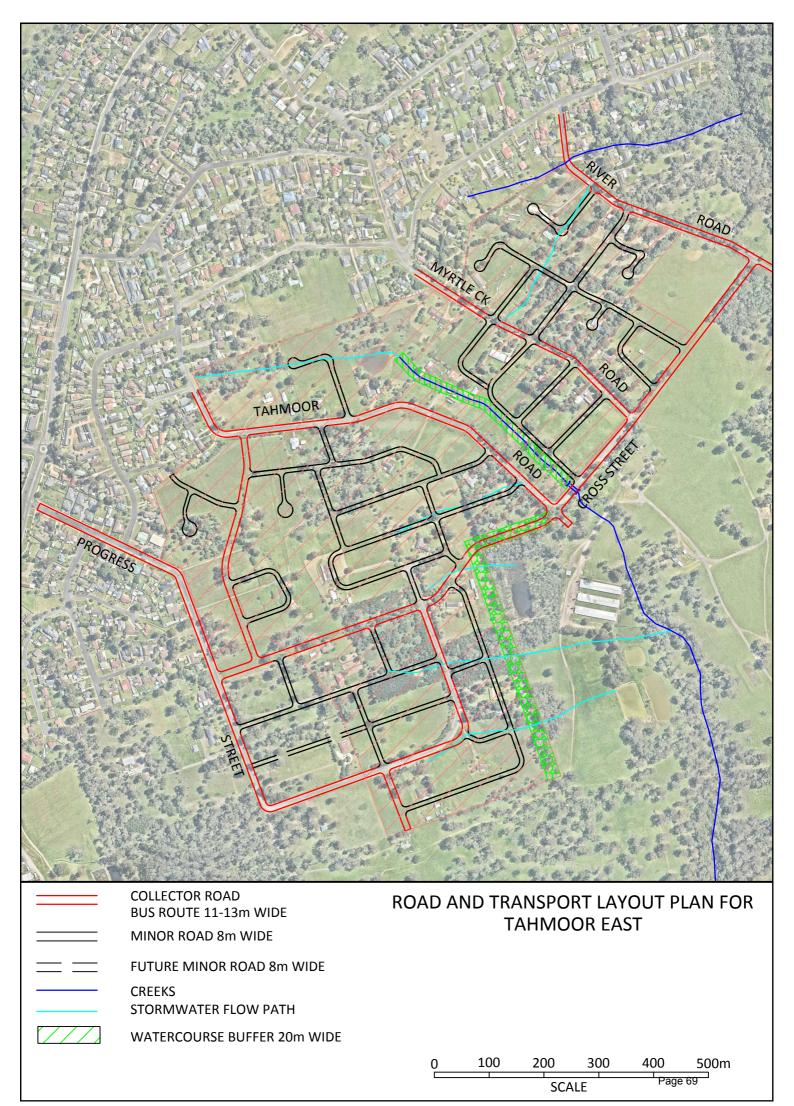
Road Category	Road Type	Design Speed	Max Daily	Reservation Width (m)	Carriageway Width	Road Profile	Concrete Footpath	Other Criteria/Guidelines
		(km/hr)	Flow (veh/day)	, ,			-	
	Street					4.0*	Criteria	residential streets serving 50 lots or less • Footpath on one side of street when catchment to bus route or main pathway/cycleway exceeds 50 lots • Cyclists to be provided for onstreet, or off carriageway where shown on Map 4. • Road geometry in excess of that of minor collector road as defined by AMCORD.
C1	Cul-de-sac	25	300	14	7	3.5-7- 3.5	No	 Apply to Standard Cul-de-sacs Cyclists to be provided for on-street as per network to be approved by Council
D1	Residential Accessway	15	300	11.5	5.5	3.5- 5.5-2.5	No	Restrict to servicing a maximum of 10 lots Cyclists to be provided for on-street as per network to be approved by Council
D2	Shareway/ Laneway	15	100	10.5	4	4.0- 4.9-2.5		 Restrict to servicing 4 lots with 1 additional parking space per 2 dwellings Cyclists to be provided for on street, as per network to be approved by Council

^{*} Where a 2.0 metre wide shareway is located on a B1 or B2 street, the verge width can be varied to override a width of 3.5m one side and 4.5m the other side of the road carriageway.



- 8. Prior to granting development consent for any subdivision of land within the urban release area the consent authority must be satisfied that all reasonable efforts have been made to ensure that:
 - a) The views of the parkland setting are maximised. This includes the open spaces, golf course, environmental lands and the Razorback Range.
 - b) The visual impact of the development on Picton Road and the Hume Highway have been minimised.
 - c) Where practical, existing high amenity features of the site will be protected, retained and incorporated into the development to maximise the amenity benefit of those features.
- 9. Development consent must not be granted for the development of any school, childcare centre, seniors living, health care facility or similar sensitive land use within 750 metres of the gas pipeline within the urban release area unless the consent authority is satisfied that the risks of that pipeline to human safety have been adequately mitigated.







PE4 Attachments

- 1. Report to Ordinary Meeting of Council November 2016
- 2A. Maps to illustrate Spatial Separation between towns Context Map
- 2B. Maps to illustrate Spatial Separation between towns Minimum Lot Size Context Map
- 3. Applicant's proposed land use zones for Stilton Lane Draft Planning Proposal
- 4. Planner's recommended zoning and approach for Stilton Lane Draft Planning Proposal

Monday 21 August 2017

PE4 - Stilton Lane Planning Proposal

WOLLONDILLY SHIRE COUNCIL

Report of Planning and Economy to the Ordinary Meeting of Council held on Monday 21 November 2016

PE3 - Stilton Lane Planning Proposal

PE3 Stilton Lane Planning Proposal

TRIM 7142

Applicant: Fountaindale Group Owner: A R Kent

TAHMOOR

TAHMOOR

TAHMOOR

TO 200 400 600 800 m



↑ LOCATION MAP N

Stage	Completed
Preliminary notification	8 June 2016 to 8 July 2016
Gateway Determination	Not yet completed
Consultation with Public Agencies	Not yet completed
Specialist Studies	Not yet completed
Public exhibition/community consultation	Not yet completed
Referred to Minister for Publication	Not yet completed



Report of Planning and Economy to the Ordinary Meeting of Council held on Monday 21 November 2016

PE3 - Stilton Lane Planning Proposal

EXECUTIVE SUMMARY

- The purpose of this report is to seek Council's position on a Draft Planning Proposal for a landholding containing 13 properties at Stilton Lane, Picton.
- The proposal seeks changes to the Wollondilly Local Environmental Plan (WLEP), 2011 and aims to rezone rural land for residential, environmental, industrial and tourism purposes. Changes to the WLEP lot size, height of buildings and biodiversity maps are also proposed.
- The proposal has been subject to preliminary community consultation and there were 6 submissions in response, 2 in objection, 2 in support and 2 neutral.
- Under legislation, a person who makes a relevant planning application or public submission is required to disclose any reportable political donations. The disclosure requirements extend to any person with a financial interest in the application or any associate of the person making a public submission. No disclosure of political donation has been made in association with this application.
- It is recommended that:
 - The planning proposal not be supported at this time due to concerns about the cumulative impact of residential growth on the road network, the access to the site through an industrial area, the relative isolation from town centres, lack of connectivity to adjoining residential areas, the bushfire hazard, limited access on the western part of the site, inconsistency with the Wollondilly Growth Management Strategy 2011 and the unknown quantity of employment lands required for Picton's future growth;
 - The planning proposal be reconsidered after an assessment by Council of the need for employment lands is undertaken;
 - The applicant and submitters are advised of Council's resolution.

REPORT

BACKGROUND

The original rezoning application for this site was received in 2009 and put on hold pending the endorsement by Council of the Growth Management Strategy which was adopted in February 2011.

A formal Draft Planning Proposal application was received in August 2013 and proposed a village style development comprising a commercial centre surrounded by residential terraces and lots ranging in size from 250sqm up to 2ha around the ridgelines. A total of 616 residential lots were proposed. The proposal also included potential sites for a school, reception conference centre and retirement village.



PE3 - Stilton Lane Planning Proposal

After an initial assessment informed by preliminary community consultation, concerns were raised with the proposed village concept separate to the nearby towns, the housing style and density, the location of the retirement village and school, the function centre and traffic impacts.

Since that time the applicant has met with Council staff a number of times to discuss alternative options for the site and an amended Draft Planning Proposal was submitted for consideration in May 2016 which is the subject of this report.

1.1 SITE DESCRIPTION

Stilton Lane is located on the south-western end of Picton Township at the end of Henry Street. The site is situated between the three towns of Picton Tahmoor and Thirlmere and is bounded by Redbank Creek to the north, Remembrance Drive to the south, Thirlmere to the west and Stilton Lane/Henry Street on the east. The landholding comprises 13 individual lots with a combined size of approximately 174 hectares.

Address	Cadastre – Lot//DP	Area in hectares
5 Stilton Lane	10//583245	1.522
10 Stilton Lane	1//583248	28.78
10A Stilton Lane	1//865604	11.88
15 Stilton Lane	2//583247	4.695
20 Stilton Lane	4//1180702	22.65
30 Stilton Lane	53//251857	8.905
40 Stilton Lane	54//251857	8.904
50 Stilton Lane	55//251857	8.907
60 Stilton Lane	1//1180702	24.27
2420 Remembrance Drive	60//979250	4.375
2430 Remembrance Drive	61//979250	3.886
2440 Remembrance Drive	2//1180702	39.76
2440A Remembrance Drive	201//1180801	4.994
Total		173.528

The site is currently used for beef cattle production and previously was a dairy farm. Smaller properties on the eastern side of Stilton Lane are mainly used for rural-residential and agricultural pursuits, including intensive horticulture (greenhouses). Henry Street and Bridge Street comprise a local industrial centre. Environmentally sensitive land is located along the Redbank Creek riparian corridor.



PE3 - Stilton Lane Planning Proposal

The Main Southern Railway line dissects the site and traverses the western portion of the site having been re-routed to avoid potential impact on railway infrastructure from mining subsidence. The northern and central part of the site is contained within a small valley with ridgelines defining the periphery. The area to the west of the railway line forms a separate part of the site while land fronting Remembrance Drive to the south is separated from the northern section by a relatively steep ridgeline running east-west across the centre of the site.

1.2 DESCRIPTION OF PROPOSAL

The draft planning proposal seeks to rezone most of the land from its current rural zone to enable development for approximately 700 residential lots, a tourism area for a conference and accommodation facility and land for industrial purposes.

Land proposed for community purposes is not required to be rezoned. Environmentally significant land would be conserved.

The planning proposal seeks to provide an integrated plan for the whole site which incorporates the following features:

Residential land

- Rezoning of around 50 ha of land for low density residential purposes with a 600 sqm minimum lot size within the northern portion of the site.
- Rezoning of around 60 ha of land for large lot residential purposes with a 2,000 sqm minimum lot size on the steeper slopes with building envelopes located away from the ridgelines. The ridgelines would be vegetated and managed under private ownership.

Employment Lands

- Rezoning of around 20 ha for tourism (with about half of this being cleared land suitable for development) on the highest part of the site (301m), described as Mount Stilton, to take advantage of views across the Shire and to the Blue Mountains.
- An area of around 22 ha of land adjacent to Remembrance Drive on the southern edge is not proposed to be rezoned (i.e. it will retain its current zone) but is proposed to have a minimum lot size of 4 ha. While the applicant has no specific proposal for this land, they consider that it would potentially be suitable for integrated education, hospital and/or for aged care facility type development. These would be permissible with consent under the current RU2 Rural Landscape zone.



PE3 - Stilton Lane Planning Proposal

Industrial Land

Rezoning of around 3 ha industrial land with a 1,500 sqm minimum lot size immediately adjacent to the existing Henry Street industrial area. This land would be separated from the proposed residential area via a vegetated buffer and small park.

Environmental Conservation

- Rezoning of around 20 ha riparian land around Redbank Creek for environmental conservation.
- Environmentally sensitive land throughout the site will be mapped for its biodiversity value.

A copy of the Draft land Zoning Map forms Attachment No 1.

CONSULTATION

2.1 FORMAL CONSULTATION WITH COUNCIL STAFF THAT PROVIDE SPECIALIST COMMENT

A preliminary assessment and site inspection were undertaken by Council staff and the following comments on the Planning Proposal were made:

Traffic and Transport

Over the past few years there have been a significant number of planning proposals submitted and completed within the Picton, Tahmoor and Thirlmere areas. The cumulative impact of the additional traffic on the transport network from recent rezoning of land I for approximately 2,000 dwellings/lots and potentially a further 1600 dwellings/lots (including this proposal) in planning proposals currently being assessed in the Picton/Tahmoor/Thirlmere area is of major concern in terms of the adequacy and capacity of the transport network for servicing these areas.

The Picton Town Centre Transport Master Plan is currently underway and will review impacts on existing transport infrastructure and develop a framework for managing proposed developments and their impacts on the transport network in the short to medium term. It aims to identify requirements for transport infrastructure in the town centre and should be completed early 2017. Consideration of a Picton bypass is outside the scope of the investigation as this project is not achievable in the short to medium term.

To accommodate this rezoning proposal, Stilton Lane would require upgrading as it contains a very steep and severe alignment which would result in major safety issues for any future residential development.



PE3 - Stilton Lane Planning Proposal

It is considered that any support of the draft planning proposal would be premature until the findings of the Picton Town Centre Transport Master Plan are known.

It is also considered optimal that the strategic planning consideration for this site be informed by further consideration of a Picton By-pass.

Access and Connectivity

The site is at the south western edge of Picton and relatively isolated from existing residential areas and shopping/community centres and is almost 3 kms from Picton Town Centre at its northern end and 1.6 kms Tahmoor Town Centre at its southern end. There is only one access road, Henry Street/Stilton Lane into the site and the surrounding hills and railway line limit the ability to achieve satisfactory road and shared pathway connections.

Access to a proposed residential area via the industrial area is not considered satisfactory and would potentially result in conflict and safety issues between industrial road use and residential/pedestrian road use.

This potential for conflict between residents and industrial users along Henry Street is also a concern with regard to future business viability of the industrial area as there appears to be minimal opportunity for separating the uses in terms of vehicular and pedestrian access.

The planning proposal has not satisfactorily addressed these concerns.

Options for shared pathway routes within and from the site are proposed and supported in principle although the proposed pathway along Redbank Creek at the rear of industrial properties along Henry Street outside of this site would require Council to negotiate with the landowners and acquire the land. This shared pathway is not currently in a Contributions Plan. These shared pathways are identified on the Structure Plan as walking trails provided at Attachment 2.

Employment Lands

The planning proposal site adjoins the light industrial area centred on Henry and Bridge Streets and a small amount of industrial land providing around 6 industrial allotments is proposed.

The existing Bridge/Henry Street industrial area comprises relatively small properties but has proved a popular location for services and manufacturers and has a low vacancy rate in terms of available land. Many expanding industries are forced to leave this area and the Shire due to a lack of suitable larger industrial properties.



PE3 - Stilton Lane Planning Proposal

It is considered that the Stilton Lane site may have potential for development for industrial or other employment purposes because it has the following attributes:

- It contains a large amount of relatively flat land which is physically separate from urban residential areas.
- It is located near to and could complement the existing industrial area at Henry and Bridge Street with potential to link the site through to Bridge Street via Star Street unformed road.
- Its location near to a railway line adjoining with potential for freight access and movement - (similar to Flour mill site at Maldon)
- Future potentially direct access to Picton By-pass depending on its location.
- Potential for agri-business which requires large areas of flat land with access to a reliable water supply. The property is serviced by reticulated water.

The main constraint which would hinder use of this site for employment generating purposes would be poor transport links in the absence of a Picton Bypass or direct access to the F5 Motorway. Although it is noted that B Double trucks are allowed up to Bridge Street via F5 off/on ramps at Bargo.

The Growth Management Strategy 2011 identifies a need for more detailed research to determine which specific industry and commercial development types are needed in Wollondilly and within the region generally to achieve growth in employment opportunities both locally and regionally (Section 4.6 Driver of Change - Commercial and Industrial Development).

Given the sites strategic potential to provide employment lands for the area it is considered that a decision to support rezoning the site for residential development would be short-sighted and premature and should wait until a detailed employment lands strategy for the Shire prepared by Council.

The proponent is aware of this issue and in response has prepared an Employment Lands Review. The purpose of the Review is to demonstrate the rationale for the proposed site land use mix and to provide an overview of employment lands within the Shire with a view to demonstrating that there is ample opportunity to provide future employment opportunities within the Shire in addition to those proposed as part of the draft planning proposal.

While the Review is a useful document it is a high level desk top document prepared with a limited scope and timeframe (3 weeks). The Review acknowledges that it "does not remove the requirement of a comprehensive employment lands study that looks at supply and demand issues across the entire Shire".



PE3 - Stilton Lane Planning Proposal

The Review considers employment lands from a very general perspective; however what is requires is an employment lands strategy which considered industrial lands specifically. A key consideration of any study would need to consider the challenges facing the existing Bridge Street industrial area particularly in relation to the potential for a Picton By-pass. The Review does not do this.

Tourism Precinct

The draft planning proposal includes a tourist zone at the site's highest point for the potential future development of a hotel/conference centre. However, such a proposal appears to be speculative as no firm proposal for such a use has been submitted to support this change to the WLEP.

While the steeper part of the site does have scenic and natural attributes, the bushfire hazard and single lane access across the railway line are considered to make it unsuitable for such a zone (see Bushfire Hazard section).

A tourist zone in this location also may not be suitable because of potential for noise issues impacting on the proposed residential land on the site and recently rezoned large lot residential land adjoining to the west.

Education, Health and Aged Care

An area at the southern end of the site topographically separated from the northern end by a ridgeline has been identified by the proponent as having potential for a range of uses such as education, hospitals and aged care under the current RU2 Rural Landscape Zone.

Education

Picton High School has limited land to increase capacity for student numbers. A high school or a second campus for an existing school on the proposal site could service the Picton, Tahmoor, Thirlmere area.

However, a public school would require the support of the NSW Education Department. The minimum area required for a high school under NSW Education Department guidelines is 6 ha. On the southern end of the site there are currently two lots of around 4 ha each and land which is part of a larger allotment with an area of 9 ha. The draft proposal seeks to retain the current land use zone but reduce the minimum lot size for subdivision to 4 ha potentially resulting in 4 lots in this location. If the NSW Education Department is interested in this location they would then need to acquire 2 lots should the minimum lot size be changed to 4 ha.

Private schools have shown an interest in locating at Wilton New Town. The planning for Wilton also includes a K-12 public school and other primary schools.



PE3 - Stilton Lane Planning Proposal

Health

Council has advocated for a hospital for the local area for a number of years. Wilton New Town is more likely to be the preferred location for any such facility although state health agencies have not indicated that a hospital is required in the proposed new town.

Under the WLEP a "hospital" is a type of "health services facility" and is the only type of "health services facility" permissible in the RU2 Zone.

Aged Care

Additional aged care services in terms of nursing and hostel care are becoming more important as the population ages. This part of the site fronts Remembrance Drive and is accessible by a reasonable level of public transport (buses) during the day and early evening but is relatively isolated in terms of distance and walkability from either the Tahmoor or Picton town centre. Part of the land is also subject to bushfire hazard. For these reasons this part of the site is not considered an optimum location for either aged care services or for a hospital.

As with the tourism element of the draft proposal, the Aged Care element also appears to be speculative as no firm propositions for any future development of this land has been submitted at this stage.

It is noted that any such proposals if in accordance with the current zone and other requirements may not require any further change to Wollondilly LEP for the southern part of the site.

Bushfire Hazard

The northern, western and southern parts of the site are impacted by bushfire hazard. The northern part of the site adjacent to Redbank Creek comprises areas of environmentally significant vegetation and most of this would need to be retained both because of its intrinsic biodiversity value and to protect the water quality and habitat of Redbank Creek. Provision of adequate Asset Protection Zones (APZs) and fire trails would be needed.

The limited access across the railway line to the west of the site is of concern because of the bushfire hazard and lack of alternative evacuation points for any future tourism and residential development in this location. There is single lane access on the railway bridge and this does not meet the two-way access requirements under the NSW Rural Fire Service Planning for Bushfire Protection (PFBP) guidelines. Tourism development is classified under PFBP as a Special Fire Protection Purpose development and one of the biggest challenges with bushfire is the evacuation of people who may have no comprehension of the danger or knowledge of the area in which they find themselves.



PE3 - Stilton Lane Planning Proposal

The applicant has indicated that options for improving access on the western side of the site will be investigated at a later date during the Development Control Plan preparation for the site. This is not considered a satisfactory approach to addressing the access issue. The applicant has indicated that there would be potential access into the site from the unformed Tickle Drive to the west. This access would be problematic given the steep topography and would also be located within the main bushfire hazard. Accordingly this approach would not be feasible either from a physical, cost or safety viewpoint. Another railway crossing may address this issue but the planning proposal has not suggested such an approach which is likely to be very costly.

The land at the southern end of the site is also impacted to a lesser extent by bushfire hazard. Hospitals, schools and housing for older people are also classed as Special Fire Protection Purposes requiring detailed consideration under PFBB guidelines.

Stormwater, Flooding and Water Quality

The following matters were raised with regard to stormwater, flooding and water quality as detailed:

- Impact on the flooding extent of Redbank Creek.
- Potential impact on the railway drainage.
- Water quality throughout the site.
- Determine if the stormwater infrastructure and land is to be dedicated to Council at an early stage.
- A flood analysis is required on the site to determine any potential for localised flooding around the internal overland flowpaths and gullies.
- Identify any need to create riparian corridors or zones on the existing internal natural watercourses. The NSW Office of Water should be contacted to determine any watercourses considered waterfront land and that would need to remain as watercourse (with no potential for piping).
- Potential use of the formed basin on the northern end of the site for detention of water.

Specialist studies would be required with regard to stormwater management, flooding and water quality should a Gateway Determination to progress the planning proposal be received. The Office of Water would be contacted as part of government consultation.



PE3 - Stilton Lane Planning Proposal

Geotechnical

The site generally appears to be at low risk of slope instability. The steeper land at the southern end and identified as large lot residential will need to be assessed for slope stability with the potential for building envelopes to be created on stable and lower parts of these potential lots.

Parts of the site on the northern side were filled during the reconstruction and realignment of the Main Southern Railway line. On the northern end a large basin has been formed from use of fill and this land would need to be tested. Consideration would also need to be given to the residential use of land adjoining this basin area with regard to safety as it has resulted in relatively steeply sloping land.

A Geotechnical assessment would be required should the planning proposal receive a positive Gateway Determination.

Infrastructure Provision

The cumulative impact of this and other planning proposals contributes to the need for additional infrastructure.

The lack of space for additional classrooms limits capacity for growth in student numbers in the local Picton High School and Picton Primary School.

The proponent is seeking options to develop a portion of the site for provision of education, health and aged care facilities to assist in provision of required services and facilities in the area. However there are no definite proposals at this stage and such proposals are not dependant on rezoning.

Additional traffic infrastructure for managing traffic at the intersections of Henry Street/Remembrance Drive and Stilton Lane/Remembrance Drive would be required and need to be provided by the developer. Additional development contributions would be required for local transport infrastructure and local community facilities depending on the findings of specialist studies.

As the planning proposal has a significant number of proposed new housing lots, it should be placed on the Urban Release Area map which would ensure that any required contributions for provision of State infrastructure are met by the developer similar to other rezonings around Picton, Tahmoor or Thirlmere.



PE3 - Stilton Lane Planning Proposal

Biodiversity

Vegetation around Redbank Creek provides an important habitat and riparian corridor which should be maintained and improved. There is currently a 30m wide riparian buffer identified on the Natural Resources Water Map of WLEP. Native grasses, Cumberland Plain Woodland and Shale Sandstone Transition Forest need protection on the site. The planning proposal includes an E2 Environmental Conservation zone (E2) of approximately 30m along Redbank Creek which widens to include vegetated land in the north-west corner. A 100m wide E2 zone along Redbank Creek is recommended to ensure that the existing vegetation is protected and to improve the potential habitat corridor that extends west along Redbank Creek. The NSW State Government's new approaches in terms of biodiversity aim to strengthen options to retain vegetation on-site rather than offset elsewhere.

A Flora and Fauna study would need to be undertaken should the planning proposal proceed. The proposed 600 sqm lot size adjacent to the Redbank Creek riparian corridor may not be large enough to enable this land to be protected adequately if they are to include E2 land with sufficient area for an Asset Protection Zone outside of the E2 land.

The ridgelines are proposed to be vegetated and these would be maintained in private ownership with a positive covenant so as to ensure that the land does not become a maintenance burden for Council. Further assessment is required to determine whether the proposed lot size along the ridgelines would be large enough to support a vegetation corridor and that the vegetation does not increase bushfire hazard and the need for APZs while also ensuring that housing development does not encroach on the ridgeline.

Separation of Picton and Tahmoor

The proposal will result in the rural land between Picton and Tahmoor being lost which is inconsistent with Council's vision for 'rural living' and the desire to retain a separation between towns and villages.

There may be a loss of visual separation along the southern end of the site when viewed from Remembrance Drive. As detailed the proponent is investigating a range of options for this land including aged care, a hospital and a school which can occur without rezoning.

Ensuring there are adequate setbacks and landscaping for land fronting Remembrance Drive area would assist in maintaining the landscape character and visual separation. Existing rural and unbuilt land east of Stilton Lane along Remembrance Drive would continue to provide a visual landscape buffer between Picton and Tahmoor if this proposal proceeded.



PE3 - Stilton Lane Planning Proposal

Residential Land Supply

There is a question as to whether there is a need for the rezoning of additional residential land because of the proposed new town at Wilton. In the current Growth Management Strategy 2011 (GMS) there are proposals for consolidated incremental growth around towns to assist in meeting local demand for housing as well as improving the viability of local town centres. The GMS has a housing target of 4,000 lots to 2036 for the Picton/Tahmoor Thirlmere area which has almost been met already assuming all current planning proposals including this one are finalised.

A concern has been raised as to whether landowners on the eastern side of Stilton Lane and north of the middle ridge of the site would be able to rezone their land for residential purposes. A decision on this would not be able to be made until the outcome of this planning proposal is known. There is no proposal to include their land in the current planning proposal.

Land fronting Remembrance Drive on the eastern side of Stilton Land to the south of the ridge across the middle of the site is proposed to retain the rural zone. Any future development on the site in this location would need to ensure there are adequate buffers to avoid potential land use conflict with small scale agricultural uses.

Specialist Studies

Should the planning proposal proceed and receive a positive Gateway Determination the following specialist studies are recommended:

- Traffic and Transport
- Rail Noise and Vibration
- Stormwater Management and Water Quality
- Flooding
- Geotechnical
- Preliminary Contamination Assessment
- Flora and Fauna report
- Bushfire Management Assessment
- Community Needs Assessment
- European and Aboriginal Archaeological Heritage Study
- Land-Use conflict Assessment
- Visual Assessment.



PE3 - Stilton Lane Planning Proposal

2.2 CONSULTATION WITH PUBLIC AGENCIES

Formal consultation with government agencies and infrastructure providers would be required should the planning proposal receive a positive Gateway Determination. It is considered that the following agencies and organisations should be consulted.

- NSW Department of Transport
- Roads and Maritime Services
- NSW Rural Fire Service
- Sydney Water Corporation
- NSW Fire & Rescue
- NSW Office of Environment and Heritage
- NSW Department of Primary Industries
- Office of Water
- NSW Education Department
- NSW Health South Western Sydney Local Health District
- Australian Rail Track Corporation
- NSW Department of Industry Resources & Energy
- Mine Subsidence Board
- Subsidence Advisory NSW.

The proponent has independently sought preliminary feedback from a number of service agencies and their responses are outlined below:

Sydney Water

Water - There is sufficient capacity to service the site with drinking water subject to extension and augmentation of existing infrastructure.

Sewer - There is no current capacity for servicing the site but this may change after the Picton Treatment Plant is expanded. The proponent has undertaken a Waste Water Investigation and provided a wastewater treatment strategy for providing on-site sewerage should Sydney Water not be able to service the site in the future.

Natural Gas

Jemena has indicated that existing gas infrastructure would have capacity to service the site.

Telecommunications

The site is not currently located within the area for NBN rollout so additional cost would be required to enable connection.



PE3 - Stilton Lane Planning Proposal

Electricity

Endeavour Energy's existing infrastructure has sufficient capacity to service the site.

<u>Mining</u>

The site is currently being undermined with completion expected in 2017. Proposed changes to the *Mine Compensation Act 1961* would pass the cost of subsidence impacts onto the mine operator and this may affect the response from Subsidence Advisory NSW with regard to the timing of this rezoning.

2.3 COMMUNITY CONSULTATION

In accordance with Council's notification policy, initial community consultation has been undertaken. The application was made available on Council's website and letters were sent to owners and occupiers of adjoining and potentially affected properties.

A total of 6 submissions were received and of these submissions; 2 objected, 2 supported and 2 submissions were neutral.

The issues raised in submissions that are relevant to the assessment of the application are summarised in the following table.

Issue Raised	Assessment Comment
Need for a railway station and car park due to population increases	Consultation with rail authorities would determine whether a railway station is able to be provided should the planning proposal proceed.
Planning proposal is unclear regarding future employment land.	The proponents have suggested a range of potential uses for land adjoining Remembrance Drive and are not proposing to change the RU2 Rural Landscape zone in this section of the site. No specific proposal has been received.
The increase in population of around 2,000 people would require a large investment in local services and infrastructure.	It is agreed there would be additional infrastructure requirements and additional information in this regard should be sought from government agencies if the planning proposal proceeds. An assessment of local services and facilities would also be required.
Traffic congestion through Argyle Street would require a bypass road via Maldon.	The potential traffic impact is a concern as outlined in the report. Options for a Picton bypass are a medium to long term project. If the planning proposal proceeds a traffic study will be required.



PE3 - Stilton Lane Planning Proposal

Issue Raised	Assessment Comment
The lack of spatial separation between Picton and Tahmoor is of concern and the report is contradictory as the land on Remembrance Drive is proposed for employment generating uses.	It is acknowledged that the proposal would join Picton and Tahmoor. Most of the site is not visible from Remembrance Drive being within a valley. Potential development along Remembrance Drive could occur under the current zone. Landscaping of the site and adequate setbacks would be required to soften any visual impact.
Concern with potential uses and noise from the proposed tourist zone.	There is a concern with the proposed tourist zone which would allow a range of uses that have potential for production of noise particularly with regard to impact on the proposed surrounding residential land. Any future proposal for development in the tourist zone would need to consider potential noise and amenity impacts on the nearby residential area as part of the development application process.

2.4 PREPARATION OF A PLANNING PROPOSAL

Should Council resolve to support the application, a Planning Proposal will be prepared in accordance with Section 55 to the *Environmental Planning and Assessment Act, 1979* and guidelines published by the Department of Planning and Environment. The Planning Proposal is then forwarded to the Minister for Planning and Environment for a Gateway Determination.

In deciding to forward a Planning Proposal to the Gateway process, Council is endorsing the Planning Proposal and it is deemed to be *Council's* Planning Proposal.

Council's options are:

- Resolve to support the application in its original form and prepare a Planning Proposal accordingly. Matters can be more fully investigated and resolved with future specialist studies as determined by the Gateway process.
- 2. Resolve that a Planning Proposal be prepared in a form different to the application (and as described in Section 2.13 of this report). Matters can be more fully investigated and resolved with future specialist studies as determined by the Gateway process.



PE3 - Stilton Lane Planning Proposal

3. Resolve not to support a Planning Proposal for this site. The applicant can choose to apply for a Pre-Gateway Review as a result of this option.

Note that the application has been with Council for more than 90 days. The applicant can apply for a pre-Gateway review in accordance with the EP&A Regs, 2000 if Council fails to indicate support for the application within 90 days of receiving the application.

Option 3 is the recommendation of this report.

2.6 A PLAN FOR GROWING SYDNEY

The Plan has a vision for a city of housing choice with homes that meet our needs and lifestyle. The location and features of the site indicate that the site may be more suitable for employment generating lands rather than housing. Direction 1.9: "Support priority economic sectors" aims to support the growth of industry clusters by the provision of sufficient well-located and well-serviced land and it is considered that additional information on the need, type and location requirements of employment generating land to service the local area is required before a decision is made to rezone the land for residential purposes.

2.7 SECTION 117 MINISTERIAL DIRECTIONS

Direction 4.4 Planning for Bushfire Protection

The planning proposal is inconsistent with objective (a) of Direction 4.4 which is "(a) to protect life, property and the environment from bush fire hazards, by discouraging the establishment of incompatible land uses in bush fire prone areas,' with regard to the proposed tourism zone and residential land on the western side of the railway line. In particular the planning proposal does not comply with section (6) (c) which requires that "a planning proposal must contain provisions for two-way access roads which links to perimeter roads and/or to fire trail networks."

It is considered that the planning proposal has the potential to be generally consistent with all other relevant ministerial directions subject to specialist studies addressing all directions satisfactorily.

2.8 STATE ENVIRONMENTAL PLANNING POLICIES

Specialist studies would address requirements outlined in relevant State Environmental Planning Policies. These would be required if the planning proposal progresses.



PE3 - Stilton Lane Planning Proposal

2.9 AMENDMENT TO THE STATE ENVIRONMENTAL PLANNING POLICY (MINING, PETROLEUM PRODUCTION AND EXTRACTIVE INDUSTRIES) (COAL SEAM GAS EXCLUSION ZONES) 2013

The site is located within 2km of a residential zone and therefore is within the coal seam gas exclusion zone.

2.10 WOLLONDILLY GROWTH MANAGEMENT STRATEGY 2011 (GMS)

The GMS includes Structure Plans which identify areas that are considered to have potential for growth. A part of the northern portion of the site adjoining Henry Street is identified on the Structure Plan for Picton. The site is not identified on the Structure Plan for Tahmoor and Thirlmere.

Key Policy Direction	Comment	
General Policies		
P1 All land use proposals need to be consistent with the key Policy Directions and Assessment Criteria contained within the GMS in order to be supported by Council.	The draft planning proposal is not consistent with all the key Policy Directions and Assessment Criteria contained within the GMS.	
P2 All land use proposals need to be compatible with the concept and vision of "Rural Living" (defined in Chapter 2 of the GMS).	The planning proposal would reduce the separation between the urban areas of Picton Tahmoor and Thirlmere but the visual impact from the main road corridor (Remembrance Drive) would be limited. The site is not located near town centres and would result in a relatively isolated housing development with limited opportunities for connectivity with existing urban residential area.	
P3 All Council decisions on land use proposals shall consider the outcomes of community engagement.	Adjoining landowners that may be impacted by this proposal have been notified. Their comments have been summarised and discussed in this report.	
P4 The personal financial circumstances of landowners are not relevant planning considerations for Council in making decisions on land use proposals.	No personal financial details of landowners have been made available and would not form a part of any consideration of this planning proposal.	



PE3 - Stilton Lane Planning Proposal

Key Policy Direction	Comment
P5 Council is committed to	There are concerns with both the relative
the principle of appropriate	isolation of this site from the established
growth for each of our towns	urban areas and with the tourism and
and villages. Each of our	residential purposes west of the main
settlements has differing	southern railway line, which are
characteristics and differing	impacted by bushfire hazard. There is
capacities to accommodate	currently insufficient sewerage capacity
different levels and types of	to service the site and there are
growth (due to locational	concerns with the potential impact of the
attributes, infrastructure	development on the traffic and transport
limitations, geophysical	network.
constraints, market forces	
etc.).	
,	using Policies
P6 Council will plan for	There has been an influx of planning
adequate housing to	proposals for the rezoning of rural land
accommodate the Shire's	for residential purposes potentially
natural growth forecast.	resulting in housing and population
	increases well above the Shire's natural
	growth forecast.
P8 Council will support the	The proposed housing would provide
delivery of a mix of housing	lots of both standard and larger sizes
types to assist housing	that would provide for family style
diversity and affordability so	housing for those on middle to high
that Wollondilly can better	incomes.
accommodate the housing	
needs of its different	
community members and	
household types.	
P9 Dwelling densities, where	This site is at the edge of the Picton
possible and environmentally	township and provides for lower density
acceptable, should be higher	development suited to this location.
in proximity to centres and	
lower on the edges of towns	
(on the "rural fringe").	The site is still.
P10 Council will focus on the	The site is at the edge of Picton,
majority of new housing	Tahmoor and Thirlmere but is relatively
being located within or	isolated from each of the town centres
immediately adjacent to its	both in terms of distance and
existing towns and villages.	connectivity.
	hur South Policies
Key Policy Directions P11,	NA
P12, P13 and P14 are not	
applicable to this planning	
proposal. The subject land is	
not with the Macarthur South	
area.	



PE3 - Stilton Lane Planning Proposal

Key Policy Direction	Comment	
Employment Policies		
P15 Council will plan for new employment lands and other employment generating initiatives in order to deliver positive local and regional employment outcomes.	It is proposed to rezone a small amount of land for industrial purposes. Community facilities and tourism uses are proposed but no specific or definite proposals have been submitted. There are bushfire hazard issues with the proposed tourism use. The site is located adjacent to an important industrial area servicing the Shire and has physical attributes that make it potentially suitable for industrial and agri-business pursuits and other types of employment lands yet to be determined.	
	The Growth Management Strategy 2011 identifies a need for more detailed research to determine which specific industry and commercial development types are needed in Wollondilly and within the region generally to achieve growth in employment opportunities both locally and regionally. Given the sites strategic potential to provide employment lands for the area it is considered that a decision to support rezoning the site for residential development would be premature and should wait until an employment Lands strategy has been prepared for	
P16 Council will plan for different types of employment lands to be in different locations in recognition of the need to create employment opportunities in different sectors of the economy in appropriate areas.	Wollondilly. Land is proposed to be zoned for tourism purposes with a view to enabling development of the site for a motel and conference accommodation. However, due to the bushfire hazard and limited access these uses are not supported in this location. The current RU2 Zone permits a range of employment generating land uses already and this includes hospitals and educational establishments which the applicant has indicated are being pursued in terms of commercial viability and prospective clients/end users.	



PE3 - Stilton Lane Planning Proposal

Key Policy Direction Comment **Integrating Growth and Infrastructure** P17 Council will not support There is a concern that development of residential and employment the site for an additional 700 dwellings at lands growth unless this time may impose a burden on the increased infrastructure and transport network given the cumulative impact from the significant number of servicing demands can be clearly demonstrated as residential and commercial planning proposals currently under consideration being able to be delivered in a timely manner without by Council. In addition Picton High imposing unsustainable School and Picton Primary School have burdens on Council or the limited land for providing additional Shire's existing and future classrooms to cope with anticipated growth in student numbers... community. The site is not considered to be suitable P18 Council will encourage sustainable growth which in terms of supporting existing towns and supports our existing towns villages as its location is relatively and villages, and makes the remote from, and its connectivity provision of services and potential is particularly poor, with existing centres at Picton, Tahmoor and infrastructure more efficient and viable - this means a Thirlmere. greater emphasis on There is limited, if any, potential for the concentrating new housing in and around our existing site to make genuine connections with existing urban areas particularly as population centres. these would need to pass through an industrial area This is particularly challenging for establishing safe and inviting connections to foster community cohesion between newer and older areas and also in the ability to encourage incidental physical activity through creating safe and inviting paths. Future development at this location would more than likely result in a satellite community reliant on car use rather than a logical extension of an existing area. The development of residential land adjoining an industrial area may lead to conflict between residential and



industrial uses and affect the sustainability of the industrial area.

PE3 - Stilton Lane Planning Proposal

Key Policy Direction	Comment
P19 Dispersed population	The development of the site would not
growth will be discouraged in	lead to dispersed population growth as it
favour of growth in, or	is near population centres but has poor
adjacent to, existing	connectivity to these centres.
population centres.	·
P20 The focus for population	The site is at the edge of the PTT area
growth will be in two key	and while a limited part of the site is
growth centres, being the	indicated for residential growth on the
Picton/Thirlmere/Tahmoor	Picton Structure Plan, the main access
Area (PTT) area and the	to the site through an industrial area is
Bargo Area. Appropriate	not supported.
smaller growth opportunities	The site is not identified on the Structure
are identified for other towns.	Plan for Tahmoor-Thirlmere
	nd Resource Lands
P21 Council acknowledges	The planning proposal aims to augment
and seeks to protect the	environmental land adjoining Redbank
special economic,	Creek and to protect the ridgelines within
environmental and cultural	the site from development by including a
values of the Shire's lands	revegetation plan. Mineral resources
which comprise waterways,	underlying the site are currently being
drinking water catchments,	mined with completion expected in 2017.
biodiversity, mineral	
resources, agricultural lands, aboriginal heritage and	
European rural landscapes.	
P22 Council does not	The site is not located in a dispersed
support incremental growth	rural area. This proposal aims to
involving increased dwelling	develop the site as a whole for range of
entitlements and/or rural	residential, community, industrial,
lands fragmentation in	environmental and tourism purposes.
dispersed rural areas.	S.T. Chinomal and tourion purposed.
Council is however	
committed to maintaining	
where possible practicable,	
existing dwelling and	
subdivision entitlements in	
rural areas.	



PE3 - Stilton Lane Planning Proposal

2.11 WOLLONDILLY LOCAL ENVIRONMENTAL PLAN, 2011 (WLEP 2011)

Following consideration of responses from initial consultation and notification and a preliminary assessment of the application, it is not considered appropriate to amend the existing provisions of WLEP 2011 at this time for the following reasons:

- It is unclear that rezoning of the major portion of the site to a residential zone will achieve the best and highest use of the land.
- There appears to be a need for additional well located, large industrial, employment or agri/business land and a portion of the site could provide this.
- There is insufficient information regarding the specific need, type and optimum location for industrial/employment generating land in the Shire and this should be obtained before Council makes a decision on the rezoning of this landholding.
- The main access to the site via an industrial area is not ideal and will potentially create conflict between residential and industrial land uses which may both create safety issues and impact on the long-term viability of the industrial area.
- There is concern about the cumulative impact on the local road network from the additional traffic which would potentially be generated from this planning proposal.
- The site has poor connectivity with existing centres and adjoining residential areas and there are limited opportunities to provide additional connection routes due to the topography and railway line.
- There is potential for rural land use conflict from the agricultural land uses on adjoining land.
- The proposed tourist and residential development on the western side of the Main Southern Railway Line is not suitable due to limited access and bushfire hazard.
- The cumulative impact from recent rezoning and current planning proposals for residential land in the Picton, Tahmoor and Thirlmere will increase the strain on existing education, health and community facilities.
- The planning proposal has not provided evidence that the proposal for a hospital or school is a realistic possibility and therefore these facilities should not be considered a reason to support the proposed residential rezoning.
- The proposed location of aged care nursing and hostel care services is not supported as it is isolated from town centres and may be subject to bushfire hazard.



PE3 - Stilton Lane Planning Proposal

2.11.1 WOLLONDILLY LOCAL ENVIRONMENTAL PLAN, 2011 (WLEP, 2011)

The proposed amendments to WLEP 2011 that may be considered are described below should the planning proposal be supported:

- Amend the Land Zoning Map from Zone RU2 Rural Landscape to Zones R2 Low Density Residential (R2), R5 Large Lot Residential (R5), IN2 Light Industrial (IN2) and E2 Environmental Conservation (E2) as shown in Attachment 1.
- Amend the Lot Size Map from a minimum lot size category of 16 hectares to a lot size to be determined for R2 and R5 land based on further assessment, 1,500 sqm for IN2, no minimum lot size for E2 and 4 ha for the residue RU2.
- Amend the Height of Buildings Map from a Maximum Building Height Category of no metres to a Maximum Building Height Category of 9 metres except for the residue RU2 Rural Landscape zone.
- Amendments are anticipated for the Natural Resources Biodiversity Map. However, the details of the changes will not be known until specialist studies are completed.
- The Land Use Table would be amended to include the SP3 Tourist Zone and the land uses that may be added to those detailed in the Standard Instrument would be determined following further specialist studies.
- Amend the Urban Release Area Map to include this land.

These amendments would exclude part of Lot 2 DP 1180702 west of the Main Southern Railway Line which is considered unsuitable for tourism and residential uses because of the single lane access over the railway lane and bushfire hazard.

2.11.2 WOLLONDILLY DEVELOPMENT CONTROL PLAN, 2016

Amendments to Wollondilly Development Control Plan to provide site specific planning controls to guide future development on the site are likely to be required and will be determined after completion of specialist studies when details of changes will be apparent.



PE3 - Stilton Lane Planning Proposal

VOLUNTARY PLANNING AGREEMENT

At this stage no need has been identified for a voluntary planning agreement for the provision of any infrastructure or facilities has not been offered.

FINANCIAL IMPLICATIONS

Funding for this project to date has been achieved through the adopted Planning Proposal fees and charges.

Council has experienced a record increase in the number of Planning Proposals submitted in addition to the Wilton New Town project. Note that the Wilton New Town project is not a planning proposal but has had significant impact on Strategic Planning resources. All proposals which result in an increased intensity of land use within the Shire shall also lead to increased demand for Council services and facilities over time. Council will need to consider this in the adopted budget and forward estimates.

ATTACHMENTS

- Draft Land Zoning Map.
- 2. Structure Plan.

RECOMMENDATION

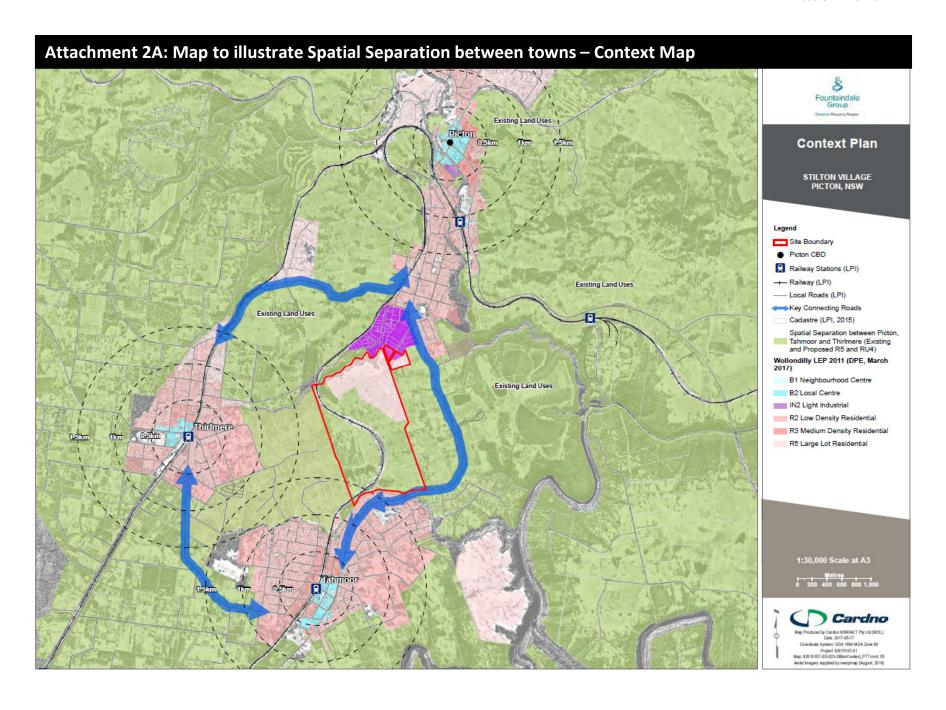
- 1. That Council not support the preparation of a Planning Proposal for the Stilton Lane site which includes the following land being Lot 10 DP 583245 (5 Stilton Lane), Lot 1 DP 583248 (10 Stilton Lane), Lot 2 DP 583247 (15 Stilton Lane) Lot 4 DP 1180702, (20 Stilton Lane), Lot 53 DP 251857 (30 Stilton Lane), Lot 54 DP 251857 (40 Stilton Lane), Lot 55 DP 251857 (50 Stilton Lane), Lot 1 DP 1180702 (60 Stilton Lane), Lot 60 DP 979250 (2420 Remembrance Drive), Lot 61 DP 979250 (2430 Remembrance Drive), Lot 2 DP 1180702 (2440 Remembrance Drive) and Lot 201 DP 1180801 (2440A Remembrance Drive), Picton for the following reasons:
 - Support for the planning proposal is considered to be premature in the absence of an employment lands strategy and the outcome of the Picton Town Centre Transport Master Plan investigation is known
 - The site is not an appropriate location for residential development housing limited connectivity.
 - The proposed tourist and residential development on the western side of the Main Southern Railway Line are not considered suitable due to bushfire and access constraints.

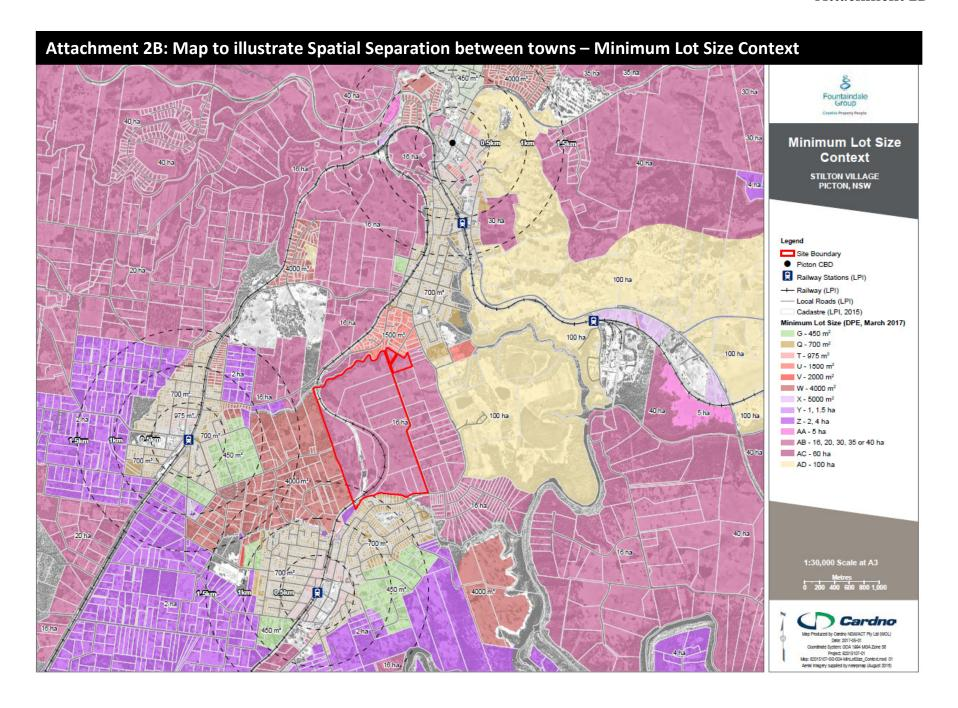


PE3 - Stilton Lane Planning Proposal

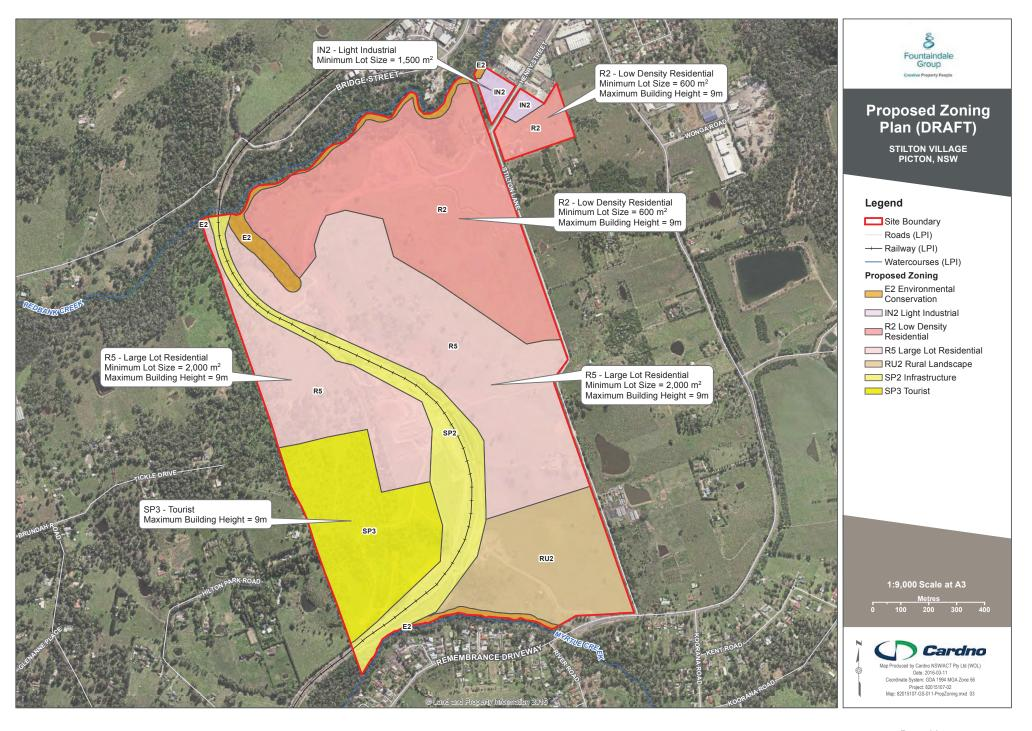
- There is insufficient information and certainty at present to support the changes required to enable the education and health components of the proposal. In addition, the principle of aged care nursing and hostel care services are not supported given the sites isolated location from town centres and potential bushfire constraints.
- The proposal is largely inconsistent with the Wollondilly Growth Management Strategy, 2011.
- 2. That the planning proposal be reconsidered after an assessment by Council of the need for employment lands is undertaken.
- 3. That the applicant and submitters be notified of Council's Resolution.

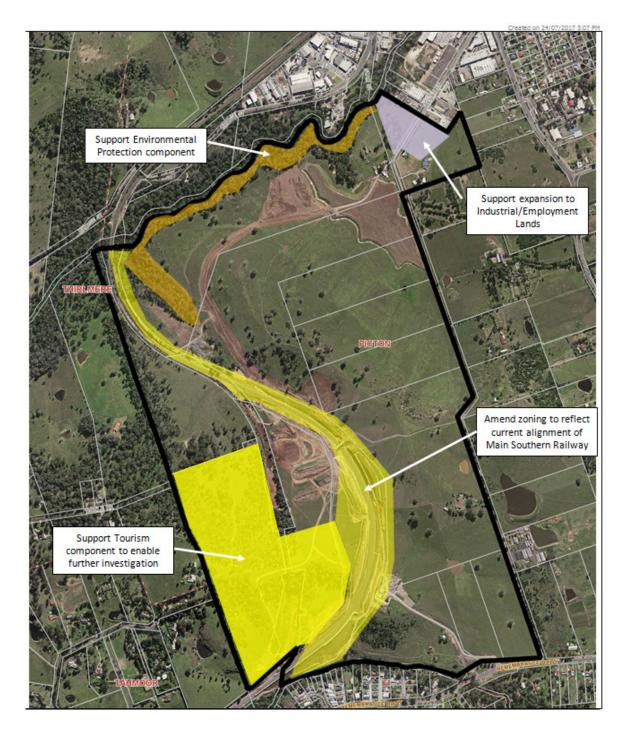






Attachment 3





Proposed Approach for Stilton Lane Draft Planning Proposal

(Boundaries are estimates only and subject to further investigation and confirmation)