GO6 – Sydney Peri-Urban Network of Councils (SPUN) 2015 Action Plan

GO6 Sydney Peri-Urban Network of Councils (SPUN) 2015 Action Plan 62 TRIM 7702

EXECUTIVE SUMMARY

- The purpose of this report is to inform Council of Wollondilly's participation in the Sydney Peri-Urban Network of Local Councils (SPUN).
- Council's participation has resulted in the development and implementation of objectives and terms of reference for the Network and the development of the 2015 Sydney Peri-Urban Network (SPUN) Action Plan.
- SPUN has become a platform for Peri-Urban Councils to share knowledge and good practice, strengthen the strategic capacity of Local Government through regional resource sharing and the development and implementation of solution focused initiatives.
- It is recommended that Council note the work that the Sydney Peri-Urban Network (SPUN) has completed to date and continues to support and be a member of SPUN.
- It is also recommended that Council endorses the 2015 Sydney Peri-Urban Network (SPUN) Action Plan and this plan be considered in Councils Integrated Planning and Reporting Framework, through the Community Strategic Plan review process and the Wollondilly Issues Paper.

REPORT

The Future Directions for NSW Local Government – 20 Essential Steps, released by the Independent Local Government Review Panel in April 2013, highlighted the need to strengthen the strategic capacity of Local Government through regional resource sharing and managing the PeriUrban fringe issues.

The Peri-Urban areas are currently undergoing dramatic change, bringing significant growth and opportunities however these opportunities are not without their challenges. The Future Directions paper identified Wollondilly Shire Council as having a specialised role in managing the peri-urban fringe and as a response to this, Wollondilly Shire Council invited other Peri-Urban Councils to join in a partnership to develop and implement a Sydney Local Government Peri-Urban Group of Councils.



GO6 – Sydney Peri-Urban Network of Councils (SPUN) 2015 Action Plan

The intent of this partnership and networking has been to develop better relationships, greater understanding to manage conflicts and develop tailormade policies and solution focused initiatives for issues impacting upon Peri-Urban areas. The network has been and continues to be, an advocate for broader understanding and awareness of the challenges communities in NSW Peri-Urban areas are facing.

Peri-Urban areas form belts of non-urban land fringing metropolitan centres that are often neither fully urban nor rural, contain important natural resources, remnant biodiversity and significant landscapes. These areas are important for agriculture and recreation and attract diverse populations of people.

Peri-Urban areas have resilient landscapes that are capable of withstanding potential environmental and socio-economic shocks and can provide effective strategies and opportunities vital to the resilience of the metropolitan and greater area of Sydney.

An inaugural meeting of the Sydney Local Government Peri-Urban Group of Councils, hosted by Wollondilly Shire Council, occurred on 19 September 2013. As a result twelve (12) Councils on the periphery of the Sydney Metropolitan Area formed The Sydney Peri-Urban Network of Councils (SPUN). The Network includes the following Councils:

•	Wingecarribee	Wollondilly
---	---------------	-------------

- Shellharbour -
- Camden Gosford Shoalhaven
- The Hills Shire Hawkesbury -
- Hornsby •

•

Penrith Kiama Blue Mountains. -

Currently 1.19 million people live in our SPUN member Council areas and this is expected to grow significantly into the future.

A Terms of Reference for the Network was agreed to at the September 2013 meeting and are as follows:

Sydney Peri-Urban Network of Councils (SPUN) - TERMS OF REFERENCE:

- Advocating recognition for peri-urban areas across NSW in State and • Federal policy making. There is a need for legislative reform and policy recognition as urban doesn't stop and rural start. There is a mediating role between rural and urban.
- Acting as a platform for peri-urban regions to share knowledge and good practice.
- Building partnerships and resource sharing initiatives.
- Promoting connections and productive cross-fertilisation between networks and existing projects.



GO6 – Sydney Peri-Urban Network of Councils (SPUN) 2015 Action Plan

- Developing the economic potential of peri-urban areas.
- Ensuring long term viability for peri-urban agricultural and horticultural production – promoting short food chains and production which enhances regional identity.
- Achieving sustainably managed open space, which conserves local landscapes (including peri-urban forests and wood-lands), takes account of local biodiversity and provides access and recreation.
- Improving multi-functional land use with strengthening of infrastructure.
- Improving resilience to climate change in peri-urban areas.

Since September 2013, SPUN has been meeting on a quarterly basis implementing the objectives and terms of reference for the Network, establishing many good partnerships with academics at various universities.

SPUN has become a platform for Peri-Urban Councils to share knowledge and good practice, strengthening the strategic capacity of Local Government through regional resource sharing and solution focused initiatives. SPUN has also become a strong advocate for a broader understanding and awareness of the challenges communities in NSW Peri-Urban areas are facing and has had an impact in resilience planning particularly in relation to climate change initiatives. One major achievement for the Network has been a partnership with the Institute of Sustainable Futures (UTS) for a climate change project that has attracted State Government funding of \$77,500. SPUN has been the lead partner to implement a food shed mapping research project in the Peri-Urban areas.

The Minister for Planning, the Hon. Rob Stokes, has also consulted with the Network regarding Peri-Urban issues and subsequently the Department of Planning have included PeriUrban issues in Metropolitan and District Planning as well as Regional Growth and Infrastructure Plans. There is starting to be a greater recognition for Peri-Urban areas across NSW in State and Federal policy making.

A discussion and issues paper has been developed by SPUN (provided under separate cover) to consider a strategic direction and as a result of this the Network developed the 2015 Sydney Peri-Urban Network (SPUN) Action Plan (Attachment 1).

The Action Plan identifies the key issues confronted by Peri-Urban areas and outlines why these areas are so valuable.

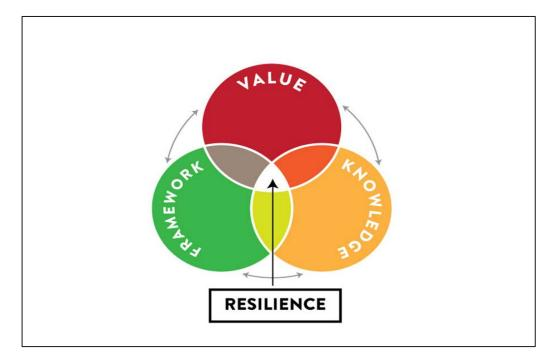
The SPUN Action Plan identifies three (3) interrelated priority themes for action and they are:

- Value the peri-urban better recognition and understanding of value and significance
- Framework for Protection legislation, policy settings and other innovative mechanisms
- Knowledge evidence based decisions and approaches.



GO6 – Sydney Peri-Urban Network of Councils (SPUN) 2015 Action Plan

The diagram following illustrates the interconnectedness of these three (3) themes. A new framework for protection and management can only be achieved if the value of these lands is understood and widely recognised, and both of these themes are in turn dependent on sound knowledge.



CONSULTATION

Consultation has been undertaken with Council's Executive and management team and the twelve (12) SPUN member Councils.

FINANCIAL IMPLICATIONS

This matter has no financial impact on Council's adopted budget or forward estimates.

ATTACHMENTS

- 1. 2015 Sydney Peri-Urban Network (SPUN) Action Plan
- 2. Sydney Peri-Urban Network Issues Paper (to be provided under separate cover)

RECOMMENDATION

1. That Council note the work that the Sydney Peri-Urban Network (SPUN) has completed to date and continues to support and be a member of SPUN.

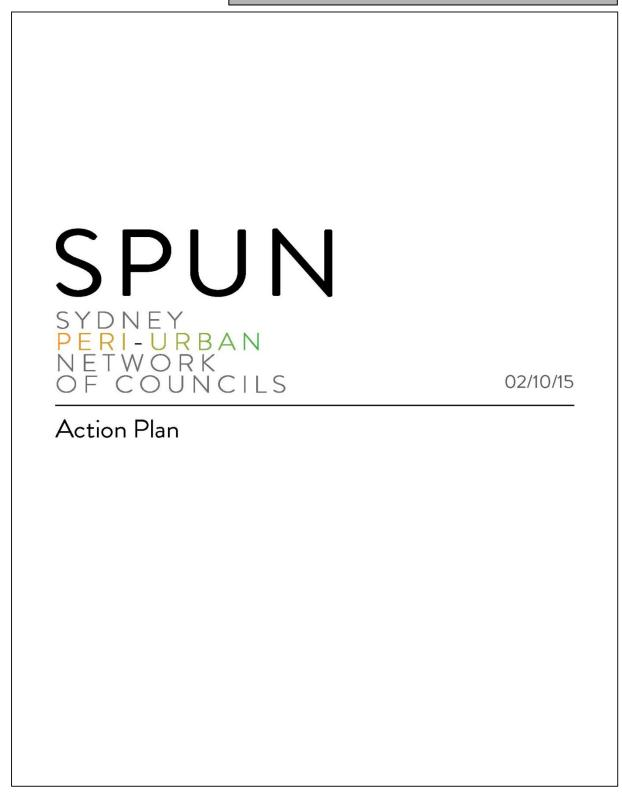


- 2. That Council endorses the 2015 Sydney Peri-Urban Network (SPUN) Action Plan and this plan be considered in Council's Integrated Planning and Reporting Framework through the Community Strategic Plan review process.
- 3. That Peri-Urban issues be included as Tier one Advocacy issue in the Wollondilly Issues Paper.






ATTACHMENT 1 - 7702 - 16 MAY 2016





GO6 – Sydney Peri-Urban Network of Councils (SPUN) 2015 Action Plan

ATTACHMENT 1 - 7702 – 16 MAY 2016





Governance

GO6 – Sydney Peri-Urban Network of Councils (SPUN) 2015 Action Plan

ATTACHMENT 1 - 7702 - 16 MAY 2016





GO6 – Sydney Peri-Urban Network of Councils (SPUN) 2015 Action Plan

ATTACHMENT 1 - 7702 - 16 MAY 2016

WHAT IS PERI-URBAN?

PERI-URBAN THE INTERFACE BETWEEN URBAN AND RURAL AREAS.

Peri-urban lands comprise a mix of urban and rural residential areas with productive agricultural lands, biodiversity areas and diverse topographies.



WOLLONDILLY SHIRE COUNCIL

Report of Governance to the Ordinary Meeting of Council held on Monday 16 May 2016

GO6 – Sydney Peri-Urban Network of Councils (SPUN) 2015 Action Plan

ATTACHMENT 1 - 7702 – 16 MAY 2016

WHAT ARE THE KEY ISSUES CONFRONTED BY PERI-URBAN AREAS?

- Management of urban growth pressures
- Productive agricultural lands being lost to urban development and fragmentation
- Lack of affordable transport options
- · Increasing conflicts between rural and urban land uses
- Limited infrastructure capacity e.g. communication,
- transport, sewerageLack of "soft infrastructure"
- health, education, social services
 Funding and action "time and action"
- Funding and policy "limbo" Lack of policy settings and funding programmes which acknowledge the peri-urban areas as unique and complex (not entirely metro, not entirely rural)
- Lack of employment opportunities
- Lack of affordable housing opportunities
 Increasing community expectations that don't align with the reality of peri-urban living

WHY ARE PERI-URBAN AREAS SO VALUABLE?

Sydney's peri-urban lands are critical to the future resilience of the city as a whole. The value of these lands relates to the following:

- Significant growth pressures are occurring in peri-urban areas so Sydney's overall urban footprint is being "played out" on the peri urban fringe.
- Consequently the peri-urban areas are forecast to accommodate a significant proportion of Sydney's future population growth.
- As population increases in the peri-urban areas there will an increasingly larger population susceptible to the effects of climate change and severe weather events (bushfire / heat wave / flooding etc.) The peri-urban areas are where the risks of these kinds of disasters are heightened.
- Infrastructure is literally "stretched" and "challenged" on the peri-urban fringe so Sydney's overall infrastructure capabilities (provision / cost / efficiency) are significantly affected by what happens on these lands.
- The peri-urban areas play a vital food security role for Sydney (as a food bowl and due to relatively low "food miles")
- The peri-urban areas have multiple environmental values: ^o as a carbon sink
 - ° as a biodiversity resource
 - as a water catchment for Sydney
 - as "green lungs" replenishing Sydney's air quality and minimising urban heat island effects
- The peri-urban areas are a recreation and tourism resource contributing to the health and psychological well-being of Sydney's residents
- The peri-urban areas are culturally significant, containing a rich heritage of European rural landscapes and settlements as well as significant Aboriginal heritage.
- The peri-urban areas play an important economic role, particularly though agricultural production and tourism.



GO6 – Sydney Peri-Urban Network of Councils (SPUN) 2015 Action Plan

ATTACHMENT 1 - 7702 - 16 MAY 2016 **PRIORITIES FOR ACTION:** VALUE The Sydney Peri-Urban Network of Councils has identified three interrelated priority themes for action: 1. Value the peri-urban - better recognition and understanding of value and significance 2. Framework for Protection - legislation, policy settings and other innovative mechanisms 3. Knowledge - evidence based decisions and approaches AVAL The diagram adjacent illustrates the interconnectedness of these three themes. A new framework for protection and management can only be achieved if the value of these lands is understood and widely recognised, and both of these themes are in turn dependent on sound knowledge. RESILIENCE **ACTION PLAN** We encourage all sections of our community and all relevant agencies to pursue these actions in their own strategic planning processes. VALUE HOW ACTION Lobbying for policy at the Local, State and Federal Establish an agreed definition and terminology for peri-urban land categories Acknowledgement of peri-urban areas as unique and complex; different to Metro, rural and Levels regional areas in Policy considerations Identify a peri-urban funding category and seek adoption of that by NSW Government Seat on the Greater Sydney Commission Advisory committee to examine how the planning system can better support agriculture and urban growth in the PeriUrban areas Inclusion of IP&R D. 1.1. P. D.

Peak bodies awareness	Resolutions that value peri-urban issues
of peri-urban issues i.e LGNSW, ALGWA, SASA, UDIA, RDA etc	Raise awareness of peri-urban issues
Proactive involvement in	100 Resilient Cities Project
major strategic planning initiatives	Metropolitan and District Planning
Interest Co	Regional Growth & Infrastructure Plans
	Greater Sydney Commission
	Other strategic alliances eg: SASA
Increase local awareness of peri-urban issues and	Development of strategy to educate and create awareness to address expectations of new residents
value of peri-urban areas	Develop an Awareness Campaign for Policy and decision making
	Presence at significant events (e.g. a stand at the Royal Sydney Show)





GO6 – Sydney Peri-Urban Network of Councils (SPUN) 2015 Action Plan

ATTACHMENT 1 - 7702 - 16 MAY 2016

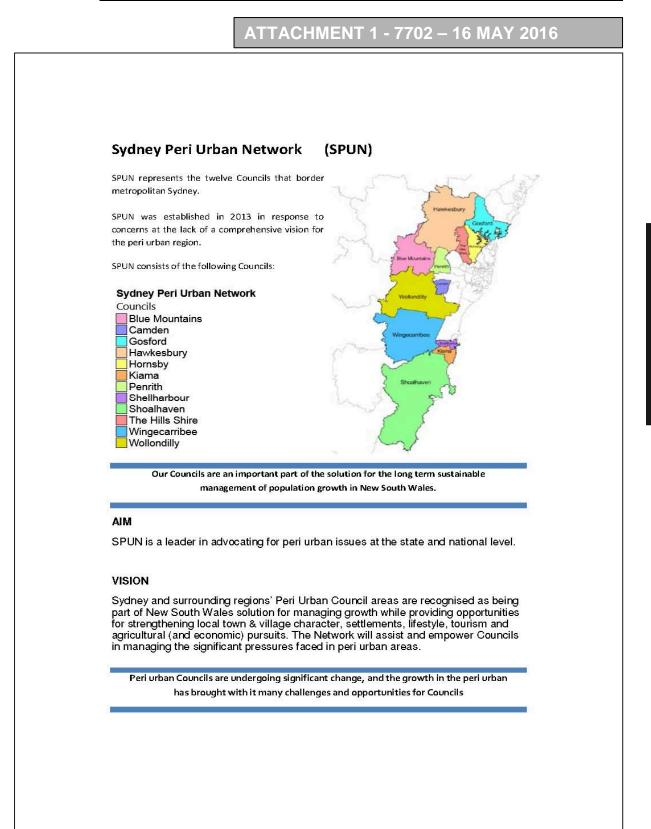
	p-planning; Integrated Planning and Reporting (IPR); infrastructure coordination; local planning v governance models; issues management; policy and regulation; market based mechanisms and s.
ACTION	ном
Sustainable balanced growth and protection of agriculture	Development of policy framework regarding agriculture in the Sydney Region. e.g. establish a "fence line in the paddock"
	Implement policy approaches that encourage development of the infill areas within existing centres "footprint"
Appropriate infrastructure	Coordinated planning to address infrastructure shortfalls and deliver appropriate infrastructure outcomes in peri-urban areas
Specific legislation (and governance)	Develop appropriate legislation e.g. a "Greater Sydney Agriculture Lands Protection Act" or an equivalent SEPP
	Establish an agency with peri-urban responsibilities and focus – "Greater Sydney Peri Urban Authority"
Other mechanisms and approaches	Implement other mechanisms and approaches based on findings of research (e.g. rating incentives, transferrable development right schemes)
Integrated Planning and Reporting	Use the IPR framework to create integrated overarching policy directions for all levels of Government

KNOWLEDGE All about understanding; evidence based decision-making; research; economic data

ACTION	ном	
Encourage the	Research food security issues	
implementation of the outcomes from the Foodsheds	Expand current mapping project to develop a model to be applied to all peri-urban lands	
Project*	Determine best capacity of land use	
Encourage research about peri-urban issues and values	Coordinated planning to address infrastructure shortfalls and deliver appropriate infrastructure outcomes in peri-urban areas	
	Capture and understand the socio-economic values including rural tourism	
	Capture and understand the environmental values of the peri-urban areas	
	Undertake research on the comparative costs of infill vs. peri-urban greenfield development	
Encourage research about	Explore opportunities through rating mechanisms to support agriculture	
peri-urban solutions	Identify options for land valuation that prioritises food production and visual landscape values	
	Develop mechanisms that assist in the management of conflicting land use issues in the peri- urban area	
	Identify economic solutions to the "superannuation" subdivision approach to rural land	
	Undertake research of comparable peri-urban areas solutions around other global cities	
Partnership project with Institute	Undertake research into feasibility of transferrable development right schemes (or similar) of Sustainable Futures (UTS)	

Attached to this action plan are: • Appendix 1 – SPUN Charter







 Advocate recognition for peri- urban areas across NSW in State and Federal policy making. There is a need for legislative reform and policy recognition as urban doesn't stop and rural start. There is a need for legislative reform and policy recognition as urban doesn't stop and rural start. There is a need for legislative reform and policy recognition as urban doesn't stop and rural start. There is a need for legislative reform and policy recognition as urban doesn't stop and rural start. There is a need for legislative reform and policy recognition as urban doesn't stop and rural start. There is a mediating role between rural and urban. Act as a platform for peri urban regions to share knowledge and good practice Build partnerships and resource sharing initiatives Promote connections and productive cross-fertilisation between networks and existing projects. Develop the economic potential of peri urban areas. Ensure long term viability for peri urban agricultural and horticultural production – promoting short food chains and production which enhances regional identity. Achieve sustainably managed open space, which conserves local landscapes (including peri urban forests and wood-lands), takes account of local biodiversity and provides access and recreation. Improve multi-functional land use with strengthening of infrastructure. Improve resilience to climate change in peri urban areas. Sustainable growth solutions include: Housing affordability. Employment land supported by the NBN roll out. A unique range of tourism and recreational opportunities for domestic and international travelers. Clear capacity to respond; the growth is already happening and much work has been done to ensure that suitable land is available to accommodate growth. Z0 minute city - if not within a tow	The I	Network will:
 Build partnerships and resource sharing initiatives Promote connections and productive cross-fertilisation between networks and existing projects. Develop the economic potential of peri urban areas. Ensure long term viability for peri urban agricultural and horticultural production – promoting short food chains and production which enhances regional identity. Achieve sustainably managed open space, which conserves local landscapes (including peri urban forests and wood-lands), takes account of local biodiversity and provides access and recreation. Improve multi-functional land use with strengthening of infrastructure. Improve resilience to climate change in peri urban areas. Sustainable growth solutions include: Housing affordability. Employment land supported by the NBN roll out. A unique range of tourism and recreational opportunities for domestic and international travelers. Clear capacity to respond; the growth is already happening and much work has been done to ensure that suitable land is available to accommodate growth. 20 minute city - if not within a town, there will be another town within 20 minutes that provides the necessary services. Affordabile transport options due to proximity to existing metropolitan services. Affordabile infrastructure solutions. Communities with realistic expectations about the level of services that can be provided. Opportunity to undertake demonstration medium density sustainable development projects. 	•	There is a need for legislative reform and policy recognition as urban doesn't stop and rural
 Promote connections and productive cross-fertilisation between networks and existing projects. Develop the economic potential of peri urban areas. Ensure long term viability for peri urban agricultural and horticultural production – promoting short food chains and production which enhances regional identity. Achieve sustainably managed open space, which conserves local landscapes (including peri urban forests and wood-lands), takes account of local biodiversity and provides access and recreation. Improve multi-functional land use with strengthening of infrastructure. Improve resilience to climate change in peri urban areas. Sustainable growth solutions include: Housing affordability. Employment land supported by the NBN roll out. A unique range of tourism and recreational opportunities for domestic and international travelers. Clear capacity to respond; the growth is already happening and much work has been done to ensure that suitable land is available to accommodate growth. 20 minute city - if not within a town, there will be another town within 20 minutes that provides the necessary services. Affordable transport options due to proximity to existing metropolitan services. Affordable infrastructure solutions. Communities with realistic expectations about the level of services that can be provided. Opportunity to undertake demonstration medium density sustainable development projects. 	٠	Act as a platform for peri urban regions to share knowledge and good practice
 projects. Develop the economic potential of peri urban areas. Ensure long term viability for peri urban agricultural and horticultural production – promoting short food chains and production which enhances regional identity. Achieve sustainably managed open space, which conserves local landscapes (including peri urban forests and wood-lands), takes account of local biodiversity and provides access and recreation. Improve multi-functional land use with strengthening of infrastructure. Improve resilience to climate change in peri urban areas. Sustainable growth solutions include: Housing affordability. Employment land supported by the NBN roll out. A unique range of tourism and recreational opportunities for domestic and international travelers. Clear capacity to respond; the growth is already happening and much work has been done to ensure that suitable land is available to accommodate growth. 20 minute city - if not within a town, there will be another town within 20 minutes that provides the necessary services. Affordable transport options due to proximity to existing metropolitan services. Affordable infrastructure solutions. Communities with realistic expectations about the level of services that can be provided. Opportunity to undertake demonstration medium density sustainable development projects. The Network is a stakeholder and part of the solution. We look forward to continue working with the government to manage New South Wales's sustainable growth and protect the important 	•	Build partnerships and resource sharing initiatives
 Ensure long term viability for peri urban agricultural and horticultural production – promoting short food chains and production which enhances regional identity. Achieve sustainably managed open space, which conserves local landscapes (including peri urban forests and wood-lands), takes account of local biodiversity and provides access and recreation. Improve multi-functional land use with strengthening of infrastructure. Improve resilience to climate change in peri urban areas. Sustainable growth solutions include: Housing affordability. Employment land supported by the NBN roll out. A unique range of tourism and recreational opportunities for domestic and international travelers. Clear capacity to respond; the growth is already happening and much work has been done to ensure that suitable land is available to accommodate growth. 20 minute city - if not within a town, there will be another town within 20 minutes that provides the necessary services. Affordable transport options due to proximity to existing metropolitan services. Affordable infrastructure solutions. Communities with realistic expectations about the level of services that can be provided. Opportunity to undertake demonstration medium density sustainable development projects. The Network is a stakeholder and part of the solution. We look forward to continue working with the government to manage New South Wales's sustainable growth and protect the important 	•	
 short food chains and production which enhances regional identity. Achieve sustainably managed open space, which conserves local landscapes (including periurban forests and wood-lands), takes account of local biodiversity and provides access and recreation. Improve multi-functional land use with strengthening of infrastructure. Improve resilience to climate change in peri urban areas. Sustainable growth solutions include: Housing affordability. Employment land supported by the NBN roll out. A unique range of tourism and recreational opportunities for domestic and international travelers. Clear capacity to respond; the growth is already happening and much work has been done to ensure that suitable land is available to accommodate growth. 20 minute city - if not within a town, there will be another town within 20 minutes that provides the necessary services. Affordable transport options due to proximity to existing metropolitan services. Affordable infrastructure solutions. Communities with realistic expectations about the level of services that can be provided. Opportunity to undertake demonstration medium density sustainable development projects. The Network is a stakeholder and part of the solution. We look forward to continue working with the government to manage New South Wales's sustainable growth and protect the important 	•	Develop the economic potential of peri urban areas.
 urban forests and wood-lands), takes account of local biodiversity and provides access and recreation. Improve multi-functional land use with strengthening of infrastructure. Improve resilience to climate change in peri urban areas. Sustainable growth solutions include: Housing affordability. Employment land supported by the NBN roll out. A unique range of tourism and recreational opportunities for domestic and international travelers. Clear capacity to respond; the growth is already happening and much work has been done to ensure that suitable land is available to accommodate growth. 20 minute city - if not within a town, there will be another town within 20 minutes that provides the necessary services. Affordable transport options due to proximity to existing metropolitan services. Affordable infrastructure solutions. Communities with realistic expectations about the level of services that can be provided. Opportunity to undertake demonstration medium density sustainable development projects. The Network is a stakeholder and part of the solution. We look forward to continue working with the government to manage New South Wales's sustainable growth and protect the important 	•	
 Improve resilience to climate change in peri urban areas. Sustainable growth solutions include: Housing affordability. Employment land supported by the NBN roll out. A unique range of tourism and recreational opportunities for domestic and international travelers. Clear capacity to respond; the growth is already happening and much work has been done to ensure that suitable land is available to accommodate growth. 20 minute city - if not within a town, there will be another town within 20 minutes that provides the necessary services. Affordable transport options due to proximity to existing metropolitan services. Affordable infrastructure solutions. Communities with realistic expectations about the level of services that can be provided. Opportunity to undertake demonstration medium density sustainable development projects. The Network is a stakeholder and part of the solution. We look forward to continue working with the government to manage New South Wales's sustainable growth and protect the important 	•	urban forests and wood- lands), takes account of local biodiversity and provides access and
 Sustainable growth solutions include: Housing affordability. Employment land supported by the NBN roll out. A unique range of tourism and recreational opportunities for domestic and international travelers. Clear capacity to respond; the growth is already happening and much work has been done to ensure that suitable land is available to accommodate growth. 20 minute city - if not within a town, there will be another town within 20 minutes that provides the necessary services. Affordable transport options due to proximity to existing metropolitan services. Affordable infrastructure solutions. Communities with realistic expectations about the level of services that can be provided. Opportunity to undertake demonstration medium density sustainable development projects. The Network is a stakeholder and part of the solution. We look forward to continue working with the government to manage New South Wales's sustainable growth and protect the important		Improve multi-functional land use with strengthening of infrastructure.
 Housing affordability. Employment land supported by the NBN roll out. A unique range of tourism and recreational opportunities for domestic and international travelers. Clear capacity to respond; the growth is already happening and much work has been done to ensure that suitable land is available to accommodate growth. 20 minute city - if not within a town, there will be another town within 20 minutes that provides the necessary services. Affordable transport options due to proximity to existing metropolitan services. Affordable infrastructure solutions. Communities with realistic expectations about the level of services that can be provided. Opportunity to undertake demonstration medium density sustainable development projects. The Network is a stakeholder and part of the solution. We look forward to continue working with the government to manage New South Wales's sustainable growth and protect the important	•	Improve resilience to climate change in peri urban areas.
 Employment land supported by the NBN roll out. A unique range of tourism and recreational opportunities for domestic and international travelers. Clear capacity to respond; the growth is already happening and much work has been done to ensure that suitable land is available to accommodate growth. 20 minute city - if not within a town, there will be another town within 20 minutes that provides the necessary services. Affordable transport options due to proximity to existing metropolitan services. Affordable infrastructure solutions. Communities with realistic expectations about the level of services that can be provided. Opportunity to undertake demonstration medium density sustainable development projects. The Network is a stakeholder and part of the solution. We look forward to continue working with the government to manage New South Wales's sustainable growth and protect the important	Sust	ainable growth solutions include:
 A unique range of tourism and recreational opportunities for domestic and international travelers. Clear capacity to respond; the growth is already happening and much work has been done to ensure that suitable land is available to accommodate growth. 20 minute city - if not within a town, there will be another town within 20 minutes that provides the necessary services. Affordable transport options due to proximity to existing metropolitan services. Affordable infrastructure solutions. Communities with realistic expectations about the level of services that can be provided. Opportunity to undertake demonstration medium density sustainable development projects. The Network is a stakeholder and part of the solution. We look forward to continue working with the government to manage New South Wales's sustainable growth and protect the important		Housing affordability.
 travelers. Clear capacity to respond; the growth is already happening and much work has been done to ensure that suitable land is available to accommodate growth. 20 minute city - if not within a town, there will be another town within 20 minutes that provides the necessary services. Affordable transport options due to proximity to existing metropolitan services. Affordable infrastructure solutions. Communities with realistic expectations about the level of services that can be provided. Opportunity to undertake demonstration medium density sustainable development projects. The Network is a stakeholder and part of the solution. We look forward to continue working with the government to manage New South Wales's sustainable growth and protect the important	- 9	 Employment land supported by the NBN roll out.
 ensure that suitable land is available to accommodate growth. 20 minute city - if not within a town, there will be another town within 20 minutes that provides the necessary services. Affordable transport options due to proximity to existing metropolitan services. Affordable infrastructure solutions. Communities with realistic expectations about the level of services that can be provided. Opportunity to undertake demonstration medium density sustainable development projects. The Network is a stakeholder and part of the solution. We look forward to continue working with the government to manage New South Wales's sustainable growth and protect the important		 A unique range of tourism and recreational opportunities for domestic and international travelers.
 Affordable transport options due to proximity to existing metropolitan services. Affordable infrastructure solutions. Communities with realistic expectations about the level of services that can be provided. Opportunity to undertake demonstration medium density sustainable development projects. The Network is a stakeholder and part of the solution. We look forward to continue working with the government to manage New South Wales's sustainable growth and protect the important		 Clear capacity to respond; the growth is already happening and much work has been done to ensure that suitable land is available to accommodate growth.
 Affordable infrastructure solutions. Communities with realistic expectations about the level of services that can be provided. Opportunity to undertake demonstration medium density sustainable development projects. The Network is a stakeholder and part of the solution. We look forward to continue working with the government to manage New South Wales's sustainable growth and protect the important	3	 20 minute city - if not within a town, there will be another town within 20 minutes that provides the necessary services.
 Communities with realistic expectations about the level of services that can be provided. Opportunity to undertake demonstration medium density sustainable development projects. The Network is a stakeholder and part of the solution. We look forward to continue working with the government to manage New South Wales's sustainable growth and protect the important		 Affordable transport options due to proximity to existing metropolitan services.
 Opportunity to undertake demonstration medium density sustainable development projects. The Network is a stakeholder and part of the solution. We look forward to continue working with the government to manage New South Wales's sustainable growth and protect the important 		Affordable infrastructure solutions.
The Network is a stakeholder and part of the solution. We look forward to continue working with the government to manage New South Wales's sustainable growth and protect the important		Communities with realistic expectations about the level of services that can be provided.
government to manage New South Wales's sustainable growth and protect the important	5	 Opportunity to undertake demonstration medium density sustainable development projects.
	The f	Network is a stakeholder and part of the solution. We look forward to continue working with the



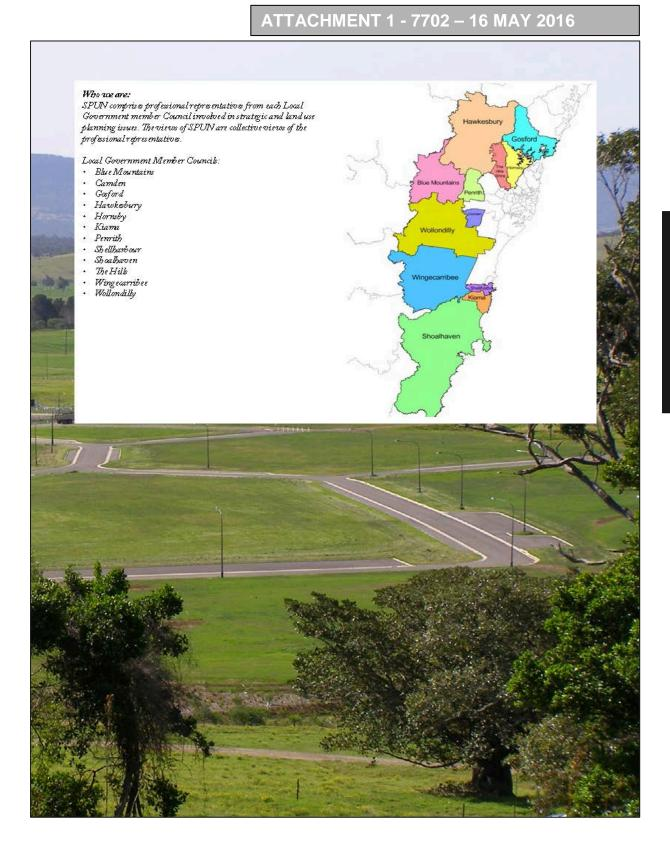


GO6 – Sydney Peri-Urban Network of Councils (SPUN) 2015 Action Plan

ATTACHMENT 1 - 7702 – 16 MAY 2016









GO6 – Sydney Peri-Urban Network of Councils (SPUN) 2015 Action Plan

ATTACHMENT 1 - 7702 - 16 MAY 2016

