

Attachments Booklet Part 1 b

Monday 17 October 2016

Includes PE8



PE8 Attachments

Monday 17 October 2016

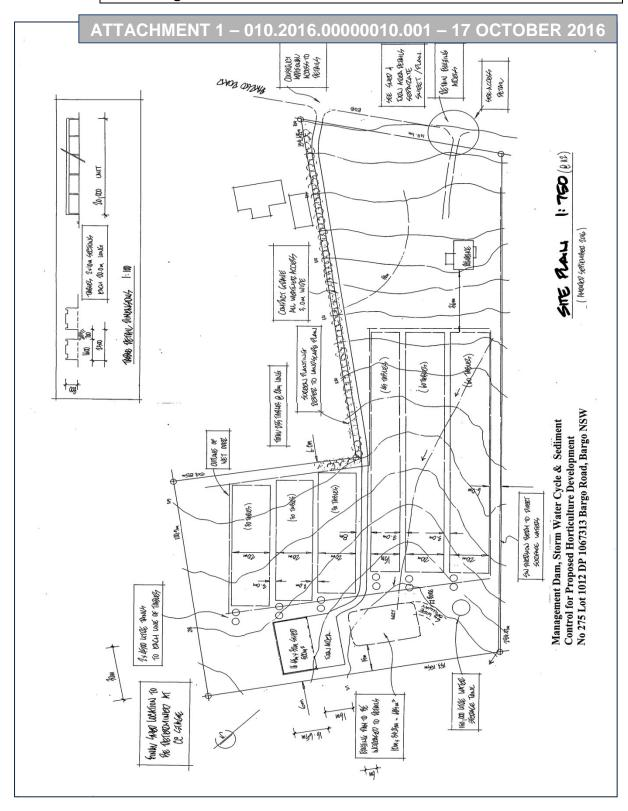
PE8 Development Application No.010.2016.00000010.001 – 275 Bargo Road Bargo - Intensive Plant Horticulture, Erection of a Hail Net and Farm Building, Demolition of an Outbuilding and Enlargement of existing Dam

PE8 – Development Application No.010.2016.00000010.001 – 275 Bargo Road Bargo





PE8 - Development Application No.010.2016.00000010.001 - 275 Bargo Road Bargo





PE8 – Development Application No.010.2016.00000010.001 – 275 Bargo Road Bargo

ATTACHMENT 1 – 010.2016.00000010.001 – 17 OCTOBER 2016







PE8 – Development Application No.010.2016.00000010.001 – 275 Bargo Road Bargo

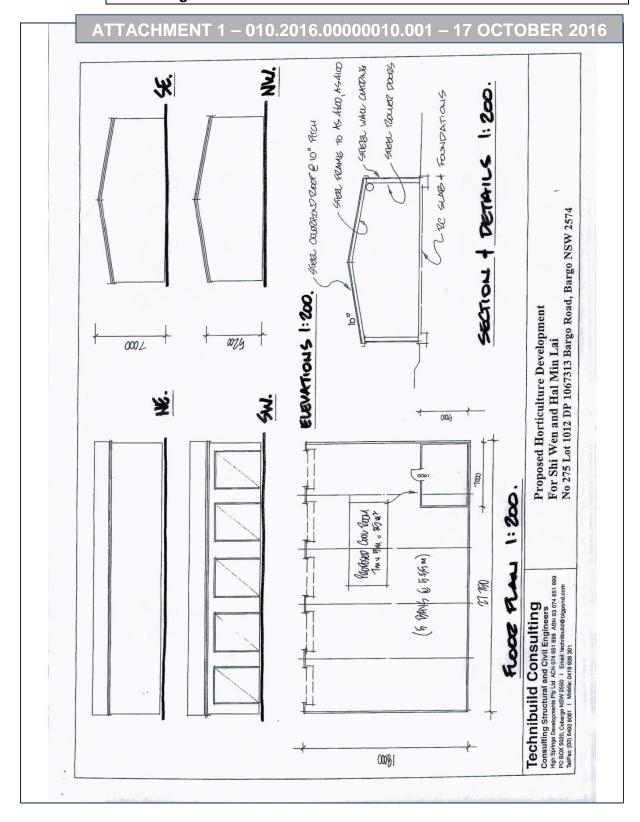
ATTACHMENT 1 – 010.2016.00000010.001 – 17 OCTOBER 2016







PE8 - Development Application No.010.2016.00000010.001 - 275 Bargo Road Bargo





PE8 - Development Application No.010.2016.00000010.001 - 275 Bargo **Road Bargo**

ATTACHMENT 2 - 010.2016.00000010.001 - 17 OCTOBER 2016

WOLLONDILLY SHIRE COUNCIL

Report of Planning and Economy to the Ordinary Meeting of Council held on Monday 18 July 2016

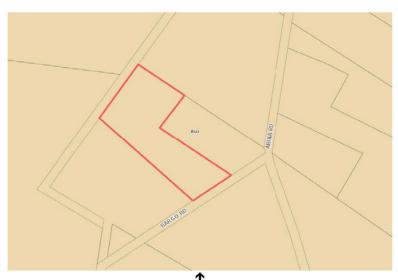
> PE1 - Development Application No. DA010.2016.00000010.001 - 275 Bargo Road, Bargo - Intensive Plant Horticulture.

PLANNING AND ECONOMY

PE1 Development Application No. 010.2016.00000010.001 - 275 Bargo Road, Bargo - Intensive Plant Horticulture

DD010.2016.00000010.001

Planning & Economy



LOCATION MAP N (Showing zoning of subject property and zoning of adjoining lands/area)

DEVELOPMENT INFORMATION

010.2016.00000010.001 Development Application No:

275 Bargo Road BARGO Lot 1012 Property Details:

DP1067313

Mr Hai Min Cai & Mrs Shi Wen Su Applicant: Owner: Mr Hai Min Cai & Mrs Shi Wen Su Proposal Details: Intensive Plant Horticulture, Erection of a Hail Net and Packing Shed,

Demolition of an Outbuilding and Enlargement of existing Dam.

Zone: **RU1 Primary Production**







Report of Planning and Economy to the Ordinary Meeting of Council held on Monday 17 October 2016

PE8 – Development Application No.010.2016.00000010.001 – 275 Bargo Road Bargo

ATTACHMENT 2 – 010.2016.00000010.001 – 17 OCTOBER 2016

WOLLONDILLY SHIRE COUNCIL

Report of Planning and Economy to the Ordinary Meeting of Council held on Monday 18 July 2016

PE1 - Development Application No. DA010.2016.00000010.001 - 275 Bargo Road, Bargo - Intensive Plant Horticulture.

EXECUTIVE SUMMARY

- The purpose of this report is to assess the development proposal for an intensive plant horticulture, erection of a hail net and packing shed, demolition of an outbuilding and enlargement of existing dam on the land at 275 Bargo Road, Bargo.
- The application has been notified in accordance with Council's adopted notification requirements.
- Three (3) submissions were received during notification period. All submissions were objecting to the proposed development.
- The proposed development was subsequently amended by the applicant and renotified to adjoining land owners and previous objectors in accordance with Council's adopted notification requirements. The three (3) previous submitters lodged further submissions during the second notification period. All submissions were objecting to the proposed development.
- The application has been 'called up' by Council for determination.
- Under legislation, a person who makes a relevant planning application or public submission is required to disclose any reportable political donations. The disclosure requirements extend to any person with a financial interest in the application or any associate of the person making a public submission. No disclosure of political donation has been made in association with this application.
- It is recommended that the application be approved subject to conditions.

REPORT

BACKGROUND

On 6 January 2016, Council received Development Application No. 010.2016.0000010.001 for development described on the Development Application form as "use of site for Intensive Plant Agriculture (Horticulture), including erection of a hail net, packing shed and demolition of existing sheds" on the land legally identified as Lot: 1012 in DP: 1067313 and described as 275 Bargo Road, Bargo.

On 17 February 2016, the Development Application was placed on notification in accordance with Council's adopted notification requirements for a period of 30 days. A total of three (3) submissions objecting to the development application were received by Council.

On 29 April 2016, the Applicant lodged amended plans and additional information seeking to address Council's request for additional information and matters raised in the submissions.



Wollondill

Report of Planning and Economy to the Ordinary Meeting of Council held on Monday 17 October 2016

PE8 - Development Application No.010.2016.00000010.001 - 275 Bargo **Road Bargo**

- 010.2016.00000010.001 – 17 OCTOBER 2016

WOLLONDILLY SHIRE COUNCIL

Report of Planning and Economy to the Ordinary Meeting of Council held on Monday 18 July 2016

> PE1 - Development Application No. DA010.2016.00000010.001 - 275 Bargo Road, Bargo - Intensive Plant Horticulture.

> On 17 May 2016, the amended information was placed on notification for a period of fifteen (15) days in accordance with Council's adopted notification requirements. A total of three (3) submissions objecting to the development application were received by Council.

CONSULTATION

Authority	Comments
MSB	Approval obtained.
DPI Water	The application and amended application was referred to DPI Water for their consideration.
	DPI Water have responded to Council in relation to development within 40m of a mapped watercourse and confirmed that the watercourse is not waterfront land requiring a Controlled Activity Approval.
	The proposal includes works subject to the DPI Water's Farm Dams Policy. The proposed enlarged dam will have a capacity of 1.069 megalitres which will require licensing as it is above the 0.34 megalitre harvestable right.
	A Water Supply Works Approval and Water Access Licence (WAL) will be required to authorise storage capacity in excess of the Harvestable Right.
	The applicant will be required to purchase a WAL to enable them to extract water out of the proposed dam.
	General Terms of Approval have been granted for works requiring a Water Supply Works Approval under the Water Management Act 2000.

1.1 DESCRIPTION OF SITE AND SURROUNDING AREA

The subject site is located on the northern side of Bargo Road 2.5km to the north-east of the established Bargo Village. The site is irregular in shape with a frontage of 104 metres to Bargo Road and western boundary of 284 metres. The site has a total land area of 3.546 hectares.







Report of Planning and Economy to the Ordinary Meeting of Council held on Monday 17 October 2016

PE8 – Development Application No.010.2016.00000010.001 – 275 Bargo Road Bargo

ATTACHMENT 2 - 010.2016.00000010.001 - 17 OCTOBER 2016

WOLLONDILLY SHIRE COUNCIL

Report of Planning and Economy to the Ordinary Meeting of Council held on Monday 18 July 2016

PE1 - Development Application No. DA010.2016.00000010.001 - 275 Bargo Road, Bargo - Intensive Plant Horticulture.

The site is accessed via a single entry/exit driveway off Bargo Road. The land slopes from the south-east to the north-west portion of the site, where an existing dam is located on the north-western boundary.

The site is largely cleared of vegetation and is dominated by grassland. There is a small stand of remanent Eucalyptus along the northern boundary.

Existing on the subject site is a single storey clad cottage, earth dam, and metal sheds and animal shelters associated with the previous use of the site as an animal boarding and training establishment (Development Consent No. 010.2013.00000035.001).

The existing land use pattern in the area may be characterised by rural residential properties, with small-scale rural activities. The built form and character of the locality consist of mainly single storey residential dwellings with their associated uses.

The subject site is located within the Bargo Mine Subsidence District.

1.2 DESCRIPTION OF DEVELOPMENT

The development is described in the Statement of Environmental Effects lodged with the development application as follows:

Intensive Plant Agriculture (Horticulture)

General

Plants will sit on elevated tables and will utilise a flow of hydroponic growing water located below the root system. The tables will be arranged in clusters ranging from 20 to 60 tables each.

Net structure

A hail net suspended on steel poles will be erected to cover the plants. The net will reach a height of approximately 5 metres from ground level and be supported by 165mm galvanised steel poles around the perimeter (with anchor stays), and 140mm galvanised steel poles in a 15m x 12m grid pattern. The poles will be connected by 12mm galvanised cable.

Soil and water management

The subject site is benefitted by an existing bore which the applicant will seek to pump from to fill the 150,000 litre tank. The water from this storage tank is then pumped up to the 4,500 litre tanks, where nutrients are added. The nutrient-rich water is pumped to the top of the cycle, which then trickles through the plants and back to the 4,500 litre tanks. The nutrient rich water is recycled over and over, and is continuously topped up by the water from the 150,000 litre tank.







Report of Planning and Economy to the Ordinary Meeting of Council held on Monday 17 October 2016

PE8 - Development Application No.010.2016.00000010.001 - 275 Bargo **Road Bargo**

ATTACHMENT 2 – 010.2016.00000010.001 – 17 OCTOBER 2016

WOLLONDILLY SHIRE COUNCIL

Report of Planning and Economy to the Ordinary Meeting of Council held on Monday 18 July 2016

> PE1 - Development Application No. DA010.2016.00000010.001 - 275 Bargo Road, Bargo - Intensive Plant Horticulture.

> Where any nutrient-rich water needs to be discharged, it follows the drainage pathway to the dam, which is effectively a bio-retention filter.

Erection of packing shed

The details of the packing shed are shown on the plans. The shed will be used for storage, packing and the like. It is proposed to be constructed with a concrete floor and metal cladding.

Demolition of sheds

The existing kennels and sheds at the rear of the property will be demolished.

Ancillary works

Driveway and vehicle manoeuvring areas are proposed to be constructed of a all-weather material with a separate access off Bargo Road to provide truck and vehicular access to the shed.

Dam Enlargement

The proposal includes works subject to the DPI Water's Farm Dams Policy. The proposed enlargement of the existing dam will have a capacity of 1.069 megalitres. The proposed dam with a capacity of 1.069 megalitres will require licensing as it is above the 0.34 mega litre harvestable right.

Operations

Hours of operation

The applicant has proposed operations 7 days per week 6am to 6pm. Packing of the truck may occur at night (between 6.30pm and 10.30pm) and will leave the site to transport produce to the market around 2am.

The proponent and his wife are the only employees.

Loading/unloading

Loading of the truck will be carried partially out by a forklift, tractor or by hand.

Chemicals will be used to control pests. The chemicals will be locked in the packing shed. Chemicals likely to be used are:

- Confidor
- Success neo
- Hasten Lannate
- Dimethoate
- Movento
- Maldison 500





Report of Planning and Economy to the Ordinary Meeting of Council held on Monday 17 October 2016

PE8 - Development Application No.010.2016.00000010.001 - 275 Bargo **Road Bargo**

ATTACHMENT 2 - 010.2016.00000010.001 - 17 OCTOBER 2016

WOLLONDILLY SHIRE COUNCIL

Report of Planning and Economy to the Ordinary Meeting of Council held on Monday 18 July 2016

> PE1 - Development Application No. DA010.2016.00000010.001 - 275 Bargo Road, Bargo - Intensive Plant Horticulture.

Pest control

The farm will rely on the abovementioned chemicals and the net to control pests. No bird scarers will be used.

1.3 SECTION 79C ASSESSMENT

1.3.1 Provisions of Relevant Environmental Planning Instruments

Mines Subsidence Act 1961

Approval from the Mines Subsidence Board has been obtained.

Water Management Act 2000

A controlled activity approval is required under Section 91 of the Water Management Act 2000 (WM Act) for works in, on or under waterfront land. Following a review of the development application the DPI - Water have concluded that the proposed works were not proposed on waterfront land and a controlled activity approval is not required.

The proposal includes works subject to the DPI Water's Farm Dams Policy. The proposed enlarged dam will have a capacity of 1.069 megalitres. The proposed dam with a capacity of 1.069 megalitres will require licensing as it is above the 0.34 megalitre harvestable right.

A Water Supply Works Approval and Water Access Licence will be required to authorise storage capacity in excess of the Harvestable Right.

The applicant will be required to purchase a WAL to enable them to extract water out of the proposed dam.

General Terms of Approval have been granted for works requiring a Water Supply Works Approval under the WM Act.

State Environmental Planning Policy No. 55 - Remediation of Land

Question		YES		NO
1. Is the proposal for residential subdivision or a listed purpose (the list provided in Table 1 of the contaminated land assessment guidelines)?		Proceed to Question 3	x	Proceed to Question 2
2. Does the proposal result in a change of use (that is the establishment of a new use)?	х	Proceed to Question 3		Assessment under SEPP 55 and DCP not required.





Wollondill

Report of Planning and Economy to the Ordinary Meeting of Council held on Monday 17 October 2016

PE8 - Development Application No.010.2016.00000010.001 - 275 Bargo **Road Bargo**

- 010.2016.00000010.001 - 17 OCTOBER 2016

WOLLONDILLY SHIRE COUNCIL

Report of Planning and Economy to the Ordinary Meeting of Council held on Monday 18 July 2016

PE1 - Development Application No. DA010.2016.00000010.001 - 275 Bargo Road, Bargo - Intensive Plant Horticulture.

Question	YES		NO
Does the application proposed a	Proceed to	Х	Proceed to
new:	Question 5		Question 4
Child care facility			
Educational use			
Recreational use			
Health care use			
Place of public worship			
Residential use in a commercial or			
industrial zone			
Review the property file and	Proceed to	Х	and a solid to the control of the
conduct a site inspection of the site	Question 5		satisfactory
and surrounding lands. Is there any			under SEPP
evidence that the land has been used			55 and DCP.
for a listed purpose?			
5. Is the proposed land use likely to	Request		Proposal
have any exposure path to	contaminated		satisfactory
contaminants that might be present in	site		under SEPP
soil or groundwater?	assessment		55 and DCP.

A site inspection (on 18 August 2015) did not identify any potential historical uses or sources of contamination which warrant further investigation or the requirement for the submission of a Stage 1 - Preliminary Investigation of contamination.

Sydney Regional Environmental Plan No 20 - Hawkesbury-Nepean River

Relevant Provisions	Comment
3. Aims of the Plan	The proposal is considered to be consistent with the aims of the plan as the development is able to be carried out with minimal impact on the quality of the river.
The strategies listed in the Action Plan of the Hawkesbury-Nepean Environmental Planning Strategy, and	Subject to appropriate conditions on the development consent, water quality impacts are likely to be acceptable in terms of the Action Plan strategy.
Whether there are any feasible alternatives to the development or other proposal concerned, and	The applicant has identified that the alternatives include a different site, different use or not proceeding. The subject site is no less suitable for the proposed development than an alternate site. Not proceeding with the development would create economic difficulties for the proponent.







Report of Planning and Economy to the Ordinary Meeting of Council held on Monday 17 October 2016

PE8 - Development Application No.010.2016.00000010.001 - 275 Bargo **Road Bargo**

ATTACHMENT 2 - 010.2016.00000010.001 - 17 OCTOBER 2016

WOLLONDILLY SHIRE COUNCIL

Report of Planning and Economy to the Ordinary Meeting of Council held on Monday 18 July 2016

PE1 - Development Application No. DA010.2016.00000010.001 - 275 Bargo Road, Bargo - Intensive Plant Horticulture.

Relevant Provisions	Comment
The relationship between the different impacts of the development or other proposal and the environment, and how those impacts will be addressed and monitored. 6. Planning Policies and	The potential impacts associated with the development include; dust generation, nutrient and pesticide run off, flora and fauna and waste management. Conditions are recommended to reduce the potential impacts associated with the development. Recommended Strategies
(3) Water quality	Minimal impact on water quality is anticipated
	subject to conditions of consent. The plans lodged with the application and reviewed by Council's engineers are considered to be satisfactory as they relate to retaining water runoff on the site.
(4) Water quantity	The impact of the development on drainage and flow characteristics has been assessed by Council's Development Engineer and is considered satisfactory.
(5) Cultural Heritage	There are no items of heritage significance noted on the subject site or in the vicinity. An Aboriginal Archaeological Due Diligence report is not considered to be necessary due to the previous uses of the site which would render the site highly unlikely to contain items of Aboriginal heritage.
(6) Flora and Fauna	Minimal vegetation removal will be required to locate the raised beds and the hail netting. The applicant's Flora and Fauna report has been considered by Council's Environment Officer and is satisfactory.
(7) Riverine scenic quality	The development will not impact on the riverine scenic quality of the river system. The site is not located within an area of mapped scenic significance under this plan.
(8) Agriculture/ aquaculture and fishing	The assessing officer has considered the proposed development and has considered the strategy to give priority to agricultural production in rural zones. Appropriate conditions are recommended to ensure effective separation between intensive agriculture and adjoining uses to mitigate noise, odour and visual impacts. Furthermore it is considered that the site is capable of sustaining it operations over the long term.





Report of Planning and Economy to the Ordinary Meeting of Council held on Monday 17 October 2016

PE8 - Development Application No.010.2016.00000010.001 - 275 Bargo **Road Bargo**

ATTACHMENT 2 - 010.2016.00000010.001 - 17 OCTOBER 2016

WOLLONDILLY SHIRE COUNCIL

Report of Planning and Economy to the Ordinary Meeting of Council held on Monday 18 July 2016

> PE1 - Development Application No. DA010.2016.00000010.001 - 275 Bargo Road, Bargo - Intensive Plant Horticulture.

Relevant Provisions	Comment
(12) Metropolitan strategy	Those heads of consideration required to be considered by the consent authority under this subclauses have been considered. The proposal is capable of delivering a satisfactory outcome with minimal environmental impacts.
11. Development controls	
(10) Intensive horticultural establishments	Development consent is requested for the Intensive horticultural establishment.

New South Wales Farm Dams Policy

Under the NSW Farm Dams policy, the Maximum Harvestable Right Dam Capacity (MHRDC) for a property is determined by:

Property Area (hectares) x MHRDC Factor = MHRDC (mega litres)

The property has a total area of 3.546 hectares.

The property location at Bargo corresponds to a MHRDC Factor of 0.095 ML/ha.

The MHRDC therefore calculates to 3.546 (ha) x 0.095 (ML/ha) = 0.34 megalitres

The Farm Dams Policy states that a Water Act License from the Department of Water and Energy is required for a dam whose capacity exceeds its The proposed enlarged dam will have a capacity of 1.069 megalitres. The proposed dam with a capacity of 1.069 megalitres will require licensing as it is above the 0.34 megalitre harvestable right.

A Water Supply Works Approval, and Water Access Licence will be required to authorise storage capacity in excess of the Harvestable Right.

Wollondilly Local Environmental Plan, 2011

Clause 1.2 Aims of Plan

Objective	Comment
(a) to provide for the management of natural resources and the protection of the natural landscape character	Subject to conditions of consent, it is anticipated that the effects of the development upon natural resources and landscape character is satisfactory.





Report of Planning and Economy to the Ordinary Meeting of Council held on Monday 17 October 2016

PE8 – Development Application No.010.2016.00000010.001 – 275 Bargo Road Bargo

ATTACHMENT 2 - 010.2016.00000010.001 - 17 OCTOBER 2016

WOLLONDILLY SHIRE COUNCIL

Report of Planning and Economy to the Ordinary Meeting of Council held on Monday 18 July 2016

PE1 - Development Application No. DA010.2016.00000010.001 - 275 Bargo Road, Bargo - Intensive Plant Horticulture.

Objective	Comment
(b) to protect, conserve and enhance the built, landscape and Aboriginal cultural heritage	The subject land does not contain a heritage item; nor is it located adjacent to a heritage item. It is anticipated that the development will not impact adversely upon the heritage value of the area.
(c) to protect water quality in land that is situated within water supply catchments,	Not applicable.
(d) to encourage development that provides for an integrated transport and infrastructure system and adequate facilities and service provision for future growth,	The proposal will not impede future growth, the provision of integrated transport and infrastructure system or adequate facilities and services for future growth. The land is not identified in Wollondilly Council's Growth Management Strategy 2011 as having future development potential, Therefore the existing uses are likely to remain for the foreseeable future.
(e) to recognise, manage and protect rural resource lands for sustainable agriculture and extractive industry practices,	The development will be utilised for a sustainable agricultural use.
(f) to maintain the separation between towns and villages to retain their unique character and rural and natural settings.	Not applicable. The proposal will continue the existing pattern of rural residential uses on Bargo Road.

Characterisation:

"intensive plant agriculture means any of the following:

- (a) the cultivation of irrigated crops for commercial purposes (other than irrigated pasture or fodder crops),
- (b) horticulture,
- (c) turf farming,
- (d) viticulture.

"horticulture means the cultivation of fruits, vegetables, mushrooms, nuts, cut flowers and foliage and nursery products for commercial purposes, but does not include a plant nursery, turf farming or viticulture."





Report of Planning and Economy to the Ordinary Meeting of Council held on Monday 17 October 2016

PE8 - Development Application No.010.2016.00000010.001 - 275 Bargo Road Bargo

ATTACHMENT 2 - 010.2016.00000010.001 - 17 OCTOBER 2016

WOLLONDILLY SHIRE COUNCIL

Report of Planning and Economy to the Ordinary Meeting of Council held on Monday 18 July 2016

PE1 – Development Application No. DA010.2016.00000010.001 – 275 Bargo Road, Bargo - Intensive Plant Horticulture.

Zone of land: RU1 Primary Production
Permissibility: Permitted with consent
Zone objectives:

Objective	Comment
RU1 Primary Production	
 To encourage sustainable primary industry production by maintaining and enhancing the natural resource base. 	The proposed development satisfies this objective.
 To encourage diversity in primary industry enterprises and systems appropriate for the area. 	The proposed development satisfies this objective.
To minimise the fragmentation and alienation of resource lands.	Not applicable.
To minimise conflict between land uses within this zone and land uses within adjoining zones.	Subject to relevant conditions being placed on the development consent it is considered that the proposed development is capable of operating without resulting in land use conflicts with the existing land uses adjoining the subject site. It is not considered that the proposed development will result in land use conflicts in adjoining zones.
To provide for a range of land uses (including tourism-related uses) that support the agriculture industry.	Not applicable.
To provide areas within which the density of development is limited in order to maintain a separation between urban areas.	The proposed development satisfies this objective.

Wollondilly



Report of Planning and Economy to the Ordinary Meeting of Council held on Monday 17 October 2016

PE8 – Development Application No.010.2016.00000010.001 – 275 Bargo Road Bargo

ATTACHMENT 2 - 010.2016.00000010.001 - 17 OCTOBER 2016

WOLLONDILLY SHIRE COUNCIL

Report of Planning and Economy to the Ordinary Meeting of Council held on Monday 18 July 2016

PE1 – Development Application No. DA010.2016.00000010.001 – 275 Bargo Road, Bargo - Intensive Plant Horticulture.

LEP Clauses:

Objecti	ve Comment
Part 4 Principal dev	elopment standards
4.3 Height of	Not applicable.
buildings	
Part 5 Miscellaneou	
5.9 Preservation	Minimal vegetation removal will be required to locate
of trees or	the raised beds and the hail netting. The applicant's
vegetation	Flora and Fauna report has been considered by
D 10111	Council's Environment Officer and is satisfactory.
Part 6 Urban releas	200 00000000000000000000000000000000000
6.3 Development	Volume 1 and 8 of Wollondilly Development Control
control plan	Plan 2016 are the applicable volumes of Council's
C 4 Deletien eleie	Development Control Plan. Noted
6.4 Relationship between Part and	Noted.
remainder of Plan Part 7 Additional lo	cal provisions
7.1 Essential	Water — town water is available
services	Electricity — the land is serviced by the existing
Sel vices	overhead electricity supply.
	Sewerage — the existing sewage arrangements for
	the dwelling will not be altered and are not part of
	this application. The growing beds will not inmpactr
	upon the existing effluent disposal area
7.2 Biodiversity	Not applicable. The site is not in the mapped
protection	biodiversity layer under WLEP 2011.
7.3 Water	Not applicable. No works are proposed within an
protection	area identified as water protection.
24	92
7.4 Flood	Not applicable. The subject site is not identified as
planning	flood prone.
7.5 Earthworks	Minimal site preparation works required to prepare
	the building platform for the shed and driveway.

1.3.2 PROVISIONS OF RELEVANT DRAFT ENVIRONMENTAL PLANNING INSTRUMENTS

No draft Environmental Planning Instruments are relevant to the development proposal.





Report of Planning and Economy to the Ordinary Meeting of Council held on Monday 17 October 2016

PE8 - Development Application No.010.2016.00000010.001 - 275 Bargo **Road Bargo**

ATTACHMENT 2 - 010.2016.00000010.001 - 17 OCTOBER 2016

WOLLONDILLY SHIRE COUNCIL

Report of Planning and Economy to the Ordinary Meeting of Council held on Monday 18 July 2016

PE1 - Development Application No. DA010.2016.00000010.001 - 275 Bargo Road, Bargo - Intensive Plant Horticulture.

1.3.3 PROVISIONS OF RELEVANT DEVELOPMENT CONTROL PLANS

Volume 1 - General

Relevant Provisions	Comment
1.2 Aims of Plan	The proposal is consistent with the aims of the plan.
Part 3 - Variations to the Plan	Variations are proposed as identified in this Report.
Part 4 - Community Engagement	The proposal was notified in accordance with the requirements of the control.
Part 5 - Colonial Heritage (General)	Not applicable. The subject land does not contain a heritage item; nor is it located adjacent to a heritage item. It is anticipated that the development will not impact adversely upon the heritage value of the area.
Pert 6 - Heritage (Specific Locations)	Not applicable.
Part 7 - Aboriginal Heritage	Not Applicable. No items of Aboriginal Heritage are associated with the subject site.
Part 8 - Flooding	Not applicable. The site is not identified as being flood affected.
Part 9 - Environmental Protection	Clause 7.2 and 7.3 under WLEP 2011 do not apply. The application is supported by a flora and fauna report from an appropriately qualified ecologist.
Part 10 - Tree Removal	Minimal vegetation removal will be required to locate the raised beds and the hail netting. The applicant's Flora and Fauna report has been considered by Council's Environment Officer and is satisfactory.
Part 11- Landscaping	The submitted landscape plans are considered satisfactory. Council Environmental officer has considered the proposed plantings and recommended alternate species where necessary.
Part 12 - Signage	Not applicable.





Wollondilly Shire Council

Report of Planning and Economy to the Ordinary Meeting of Council held on Monday 17 October 2016

PE8 - Development Application No.010.2016.00000010.001 - 275 Bargo **Road Bargo**

ATTACHMENT 2 - 010.2016.00000010.001 - 17 OCTOBER 2016

WOLLONDILLY SHIRE COUNCIL

Report of Planning and Economy to the Ordinary Meeting of Council held on Monday 18 July 2016

PE1 - Development Application No. DA010.2016.00000010.001 - 275 Bargo Road, Bargo - Intensive Plant Horticulture.

Volume 8

Relevant Provisions		Comment	
3.4 Intensive Plant Agriculture 3.4.1 Siting and Design			
Controls			
All proposed structures are required to comply with the minimum separation distances outlined below unless the impacts can be mitigated through a Council approved design: Horticulture Front building Nil Setback		The assessing officer considers that the proposal is neither field based nor a controlled environment structure (igloo). Therefore a merit assessment of the proposal based upon the Horticulture and Controlled Environmental Structures has been adopted. The development is presently setback as follows:	
Side or rear building setback	Nil	Front building Setback	115m
All residential zones	50m	Side or rear building setback	6m
Dwelling on same property	20m	All residential zone	> 1km
Any other dwelling	50m	Dwelling on same property	36m
Controlled Environmental Struct (igloos)		Any other dwelling: No. 295 Bargo Road	70m
Front building Setback	20m	No. 265 Bargo Road	105m
Side or rear building setback	20m	It is considered that the side setback of 6m (adjusted to accommodate three (3) rows landscaping to the western ar	
All residential zones	50m	eastern boundary) is satisfand provides sufficient se	sfactory
Dwelling on same property	20m	to the adjoining land uses	
Any other dwelling	50m		





PE8 - Development Application No.010.2016.00000010.001 - 275 Bargo Road Bargo

ATTACHMENT 2 - 010.2016.00000010.001 - 17 OCTOBER 2016

WOLLONDILLY SHIRE COUNCIL

Report of Planning and Economy to the Ordinary Meeting of Council held on Monday 18 July 2016

PE1 – Development Application No. DA010.2016.00000010.001 – 275 Bargo Road, Bargo - Intensive Plant Horticulture.

bargo Road, bargo - Intensive Plant Horticulture.			
Relevant Provisions 2. Development for the purposes of intensive plant agriculture must accommodate future expansion of the farm while maintaining recommended buffer distances.	The proposal has additional land area to the rear of the site to expand should the operation require. Such expansion would be restricted. Complies.		
Must not be located in visually prominent areas such as ridgelines and highly exposed areas.	Complies.		
Must, where possible, be sited in locations that maximise opportunities for cooperative packing and labour pooling.	Not possible with the proposed development.		
5. Must, where practical, be sited in locations that minimise impact to the amenity of surrounding land uses.	The proposal has been redesigned to reorientate the shed and include additional landscaped buffer to the side boundaries. Additional conditions of consent are recommended to reduce potential dust, noise, runoff, and water quality impacts.		
6. Sites with a slope greater than 10% must not be used for intensive plant agriculture, other than for the purposes of viticulture, which may be located on slopes up to 20%.	The site does not exceed a 10% slope across the whole site.		
3.4.2 Design and construction of controlled environment structures	An assessment of this part is provided, however it is not considered that the structures are to be assessed as controlled environment structures.		
Controls			
All controlled environment structures, including covering materials, are to be kept well maintained and in good condition.	Appropriate conditions are recommended.		





Report of Planning and Economy to the Ordinary Meeting of Council held on Monday 17 October 2016

PE8 - Development Application No.010.2016.00000010.001 - 275 Bargo **Road Bargo**

ATTACHMENT 2 -- 010.2016.00000010.001 - 17 OCTOBER 2016

WOLLONDILLY SHIRE COUNCIL

Report of Planning and Economy to the Ordinary Meeting of Council held on Monday 18 July 2016

PE1 - Development Application No. DA010.2016.00000010.001 - 275 Bargo Road, Bargo - Intensive Plant Horticulture.

Relevant Provisions	Comment
2. The orientation of controlled environment structures must be in a north-south orientation and must consider the direction of prevailing winds to take advantage of cooling summer breezes.	The proposed raised beds are orientated in a north-west to south-east arrangement.
3. Where possible, controlled environment structures are to be a minimum of 6 metres in height to encourage adequate ventilation, provide optimal growing environment and increase the overall efficiency.	Ventilation is not considered to be a consideration. All raised growing beds will be fully ventilated with only a hail net erected to 5m in height provided.
Development must include the planting and maintenance of vegetative screens and windbreaks.	Landscaping has been provided in accordance with the lodged landscape plan and amended to provide three (3) rows of planting to the eastern and western boundaries.
5. Controlled environment horticulture structures are to be raised to facilitate the drainage of stormwater away from structures.	Complies.
3.4.3 Noise and odour	
Controls	
Where possible, buildings and facilities are to be located out of the line of sight of adjoining neighbours.	Satisfactory. The development is not within a visually prominent area and landscaping will be used to screen the development.
2. Prevent entry of drainage/seepage water into site sheds and storage facilities through the construction of earth contour banks and drainage.	The site plan documents the provision of grass swales and downpipes from igloos to a water tank. These devices will adequately manage stormwater from the development.
Appropriately silenced forklifts should be utilised to reduce night noise generation.	To be conditioned accordingly to restrict hours and days of operation and the use of silenced forklifts.







Report of Planning and Economy to the Ordinary Meeting of Council held on Monday 17 October 2016

PE8 – Development Application No.010.2016.00000010.001 – 275 Bargo **Road Bargo**

ATTACHMENT 2 - 010.2016.00000010.001 - 17 OCTOBER 2016

WOLLONDILLY SHIRE COUNCIL

Report of Planning and Economy to the Ordinary Meeting of Council held on Monday 18 July 2016

> PE1 - Development Application No. DA010.2016.00000010.001 - 275 Bargo Road, Bargo - Intensive Plant Horticulture.

Relevant Provisions Comment To be conditioned accordingly.

- 4. Noise levels generated must not exceed the requirements of the NSW Industrial Noise Policy (NSW EPA, 2000).
- 5. Where practical, major truck deliveries and produce transport should be scheduled for reasonable hours of the day. Council acknowledges that farmers need to access markets early in the morning therefore requiring night time vehicle movements.
- 6. Locate all stationary noise generating machinery within sheds and where practical away from property boundaries.

Controls

- 1. Intensive plant or horticultural operations are to incorporate grassed inter-row areas or cover crops between production areas crop rows in order to:
- reduce erosion potential,
- improve soil organic matter,
- provide trafficable areas in wet weather
- act as biological filters for water run-
- reduce pest and disease levels.
- 2. The existing soil moisture content must be assessed prior to undertaking any cultivation practices to avoid damage to the soil structure from cultivating when too dry or moist.
- 3. Cultivation between crop rows must be minimised and only undertaken for moisture retention and ground preparation

To be conditioned accordingly. One (1) truck movement outside of the approved hours of operation is proposed. No additional truck movements shall be permitted outside of the core operating hours. No use of machinery shall be permitted outside of the approved hours of operation.

There is no proposal to utilise stationary noise generating machinery. Conditions recommended.

Conditions will be recommended but this will be advisory only. It is considered that the proposed design which surrounds the hydroponic beds with grass swales adequately contains erosion, filters runoff, contains pests and diseases and provides a sufficient trafficable area in wet weather.

It is unlikely that the subject land would not be unsuitable for the proposed development. Furthermore, all agriculture is to be conducted above ground in a hydroponic set up.

Not applicable for the hydroponic set up. Conditions proposed to prevent cropping in between the raised beds.







Report of Planning and Economy to the Ordinary Meeting of Council held on Monday 17 October 2016

PE8 – Development Application No.010.2016.00000010.001 – 275 Bargo Road Bargo

ATTACHMENT 2 - 010.2016.00000010.001 - 17 OCTOBER 2016

WOLLONDILLY SHIRE COUNCIL

Report of Planning and Economy to the Ordinary Meeting of Council held on Monday 18 July 2016

PE1 - Development Application No. DA010.2016.00000010.001 - 275 Bargo Road, Bargo - Intensive Plant Horticulture.

Relevant Provisions Comment Not applicable. 4. Viticulture farms are to incorporate cover crops in their overall farm management practices to reduce erosion potential, improve soil organic matter and reduce pest and disease levels. 5. Any cultivation of the site must It is considered that the proposal follow the natural contour lines to is satisfactory in this regard. increase soil water retention and to minimise erosion potential. 6. Applications are to demonstrate The site is not connected to that an adequate water supply is reticulated water but contains an available to support the proposed existing static supply with a development. The use must not solely rainwater tank and dam which is rely on reticulated water supply to to be enlarged as part of the service the needs of the development development. an application for and must demonstrate an integrated a bore shall be subject to separate approval from the DPIapproach to water management using Water. The development is alternate water sources in conjunction considered to be compliant. with reticulated water. 7. Water quality tests must be The level of pH and like performed to demonstrate that levels requirements differ from crop to of salts, minerals, and pH are suited crop. There is no onsite for horticultural use where irrigation is evidence of saline soils and the proposed through the use of water persons having the benefit of the extracted from an adjoining/nearby consent have the ability to undertake management options river. to ensure that the site remains fertile for their agricultural pursuits. 8. Stormwater drains are to be wide, The proposed development incorporates wide shallow grass gently sloping open drains that are well vegetated to minimise erosion swales to filter runoff, minimise potential and facilitate filtering of solid erosion and prevent runoff to the neighbouring properties. To be particles contained in the runoff. conditioned accordingly. 9. Local drainage patterns are to be Satisfactory. maintained and stormwater flows effectively managed.





Report of Planning and Economy to the Ordinary Meeting of Council held on Monday 17 October 2016

PE8 – Development Application No.010.2016.00000010.001 – 275 Bargo **Road Bargo**

ATTACHMENT 2 - 010.2016.00000010.001 - 17 OCTOBER 2016

WOLLONDILLY SHIRE COUNCIL

Report of Planning and Economy to the Ordinary Meeting of Council held on Monday 18 July 2016

> PE1 - Development Application No. DA010.2016.00000010.001 - 275 Bargo Road, Bargo - Intensive Plant Horticulture.

Relevant Provisions Comment 10. Development must incorporate the The proposal includes grass swales to divert stormwater and construction of stormwater diversion banks, sedimentation ponds and the an existing dam which will installation of a wastewater treatment perform the function of a system to divert and treat wastewater sedimentation pond. To be and run-off. conditioned to ensure that drainage is constructed according to submitted plans and a Soil and Water Management Plan. All runoff from the proposed 11. Runoff from site buildings (sealed or compacted) is to be collected in shed shall be conveyed to an sedimentation ponds prior to any on-site rainwater tank. Details of irrigation on-site. Contaminated such are to be provided prior to waters must be suitably treated before the release of a construction reuse on the farm. certificate. Stormwater associated with the development will be conveyed to grass swales and/or the water tank. Any overflow will be conveyed to an existing farm dam. To be conditioned 12. Diversion banks may need to be To be conditioned accordingly. constructed to intercept and divert runoff away from any composting areas 13. Viticulture farms must consider Not applicable. soil types and their suitability for the production of grapes over the proposed development site. 3.4.5 Pest Management Controls 1. Pesticide use must meet the The applicant has proposed a number of pesticides for use requirements of any relevant pesticide legislation (currently being the NSW Pesticides Act 1999 and associated during the operation. An

Wollondilly



imposed to ensure that proposed

pesticide use complies with the Pesticides Regulation 2009.

appropriate condition be



regulations such as the Pesticides

Amendment (Records) Regulation

Regulation 2009, Pesticides

2001 and the Pesticides

Report of Planning and Economy to the Ordinary Meeting of Council held on Monday 17 October 2016

PE8 – Development Application No.010.2016.00000010.001 – 275 Bargo Road Bargo

ATTACHMENT 2 - 010.2016.00000010.001 - 17 OCTOBER 2016

WOLLONDILLY SHIRE COUNCIL

Report of Planning and Economy to the Ordinary Meeting of Council held on Monday 18 July 2016

PE1 - Development Application No. DA010.2016.00000010.001 - 275 Bargo Road, Bargo - Intensive Plant Horticulture.

Delevert Descriptions	6
Relevant Provisions Amendment (User Training) Regulation, administered through the NSW Office of Environment and Heritage).	Comment
2. The storage, transport, and keeping of records for all pesticides used in intensive plant agriculture farms are to be in accordance with any relevant legislation (currently being the NSW Pesticides Regulation 195. 3.4.5 Transport and access	To be conditioned accordingly.
Controls	
Internal access roads must be of all-weather design construction and have turning areas to accommodate large articulated vehicles where required.	The provision of the access road to be conditioned.
The location of roads, parking and turning areas must recognise potentially sensitive areas such as neighbouring houses.	The location of the access road, parking and turning areas recognises the proximity to adjoining dwellings. The timing and manner of transport activities will be undertaken to minimise impacts on adjoining neighbours. Satisfactory.
3. The timing and manner of transport activities associated with the development including the frequency, times, routes and number of deliveries and pick-ups must take into consideration the impact on adjoining neighbours.	Subject to conditions, it is considered that the development will not have any significant adverse impacts. Conditions are recommended to limit operations between the hours of 6am and 10pm Mondays to Sundays.
3.4.6 Landscaping	
Controls	
Where native vegetation is limited in its capacity to provide visual screening then the following vegetation design controls apply:	The proposed landscaping provides two rows of landscape plantings to the western and eastern boundaries. Noncompliance.

Wollondilly



Report of Planning and Economy to the Ordinary Meeting of Council held on Monday 17 October 2016

PE8 - Development Application No.010.2016.00000010.001 - 275 Bargo Road Bargo

ATTACHMENT 2 - 010.2016.00000010.001 - 17 OCTOBER 2016

WOLLONDILLY SHIRE COUNCIL

Report of Planning and Economy to the Ordinary Meeting of Council held on Monday 18 July 2016

PE1 - Development Application No. DA010.2016.00000010.001 - 275 Bargo Road, Bargo - Intensive Plant Horticulture.

Relevant	Provisions	Comment	
On-site Application Site boundaries - vegetative windbreak	Design Control 3 rows to vegetation to be established and maintained	The applicant has requested that three (3) rows of landscaping be provided to the north-eastern boundary and two (2) rows to the south-western boundary. It is considered that the applicant's	
Site boundaries – vegetative screen	Rows of vegetation to be established and maintained	request to only provide two (2) rows to the south-western boundary is acceptable. The two rows of Sweet Bay leaf will	
Around Site Structures Around	Grassed areas are to be kept maintained Grassed areas	provide substantial visual screening of the development for properties to the south.	
Controlled Environment Structures Earth Dam Banks	are to be kept maintained Grassed areas are to be kept	A condition is recommended to provide three (3) rows of landscaping on the north-east boundary and two (2) rows on the south-west boundary to the	
Open Stormwater Drains	maintained Grassed areas are to be kept maintained	extent as shown on the applicant's Landscape Plan. It is considered that the visual impact associated with the development would most	
		Conditions are recommended to ensure that grassed areas are kept maintained around site structures, elevated beds and earth dams.	
2. All plantings are to be in groups, consist of advanced stock and are to be a minimum of 12m from structures to allow adequate air movements. In bushfire prone areas, fire retardant species must be utilised and separation from buildings must be consistent with the requirements of Planning for Bushfire Protection.		Granted that the proposed development consists of elevated plant beds, sufficient air movement. The proposed plant species are considered to be fire retardant species. Sufficient separation from the buildings is consistent with PBP 2006. To be conditioned accordingly.	
The mature height of tall species should be sufficient to intercept a direct line of sight from a neighbouring		Satisfactory.	

Wollondilly

Report of Planning and Economy to the Ordinary Meeting of Council held on Monday 17 October 2016

PE8 – Development Application No.010.2016.00000010.001 – 275 Bargo Road Bargo

ATTACHMENT 2 - 010.2016.00000010.001 - 17 OCTOBER 2016

WOLLONDILLY SHIRE COUNCIL

Report of Planning and Economy to the Ordinary Meeting of Council held on Monday 18 July 2016

PE1 - Development Application No. DA010.2016.00000010.001 - 275 Bargo Road, Bargo - Intensive Plant Horticulture.

Relevant Provisions	Comment
dwelling or roadway (measured 2m above the natural ground level).	Comment
Landscaping must not impede on the available area for on-site effluent disposal.	Satisfactory.
5. The mature height of tall species must not impede or shade the available growing area for horticultural crops.	To be conditioned accordingly.
6. Landscaping must incorporate a mixture of shrubs and groundcovers, and where practical utilise species that are endemic to the Shire of Wollondilly.	To be conditioned accordingly.
7. Refer to Council's Recommended Planting Species List in Volume 1.	To be conditioned.
3.5 Farm buildings	
3.5.1 Siting and Design	
Controls	
Must not be located in visually prominent areas such as on ridgelines or vantage points.	Complies.
2. Must not be erected on slopes in excess of 10%.	Complies.
3. Maximum 2 metres cut and 1 metre fill.	Complies. Cut and fill shall not exceed 1m.
4. Must comply with the minimum setbacks for a single dwelling house in Volume 4 of this DCP, from all property boundaries, unless otherwise provided by this Volume.	Complies.
3.5.2 Bulk and scale	
Control	
3. The maximum size of a farm	Total floor area of the shed is





Report of Planning and Economy to the Ordinary Meeting of Council held on Monday 17 October 2016

PE8 – Development Application No.010.2016.00000010.001 – 275 Bargo Road Bargo

ATTACHMENT 2 - 010.2016.00000010.001 - 17 OCTOBER 2016

WOLLONDILLY SHIRE COUNCIL

Report of Planning and Economy to the Ordinary Meeting of Council held on Monday 18 July 2016

PE1 – Development Application No. DA010.2016.00000010.001 – 275 Bargo Road, Bargo - Intensive Plant Horticulture.

Bargo Road, Bargo - Interisive Flant H	ortioaltaro.
Belowert Brasileiana	6
Relevant Provisions building in zones RU1 Primary Production, RU2 Rural Landscape and RU4 Primary Production Small Lots must not exceed 500m², unless the applicant can justify additional size is required to undertake the principle land use. The applicant must also specify the additional measures to be taken to minimise the impact of the farm building on the amenity of neighbouring land uses. 3.5.3 Building height	Comment 499.50m². Complies.
Controls	
Maximum building height of a farm building in zones RU1 Primary Production, RU2 Rural Landscape and RU4 Primary Production Small Lots is 7 metres.	The proposed farm building is proposed to be constructed to a height of 7.00m. Complies.
3.5.4 Colour	
Controls	
The colour of a farm building must match or blend with the colour of existing structures and buildings on the property and be in keeping with the natural features of the surrounding environment.	Relevant conditions for earthy colours proposed.
2. For vacant land, the colour of the farm building must be taken from the key features of the surrounding environment (dominant vegetation, soils, rock features).	N/A.
3. Materials must be non-reflective.	The proposed shed is to be constructed on Colorbond. Complies.
4. Farm buildings constructed with galvanised corrugated iron or zincalume are encouraged, to assist in integrating new farm sheds into the existing rural landscape.	Colorbond walls and roof are proposed to be finished in earth and/or natural colours.





PE8 - Development Application No.010.2016.00000010.001 - 275 Bargo **Road Bargo**

ATTACHMENT 2 - 010.2016.00000010.001 - 17 OCTOBER 2016

WOLLONDILLY SHIRE COUNCIL

Report of Planning and Economy to the Ordinary Meeting of Council held on Monday 18 July 2016

PE1 – Development Application No. DA010.2016.00000010.001 – 275 Bargo Road, Bargo - Intensive Plant Horticulture.

Relevant Provisions	Comment
3.5.5 Landscaping	
Controls	
Landscaping must be provided in all rural zones where a farm building will be visible from neighbouring allotments and existing native vegetation cover does not provide adequate screening of the structure.	Landscaping proposed to ameliorate the visual impact of the proposed farm building. Complies.
2. Landscaping must incorporate a mix of trees, shrubs and groundcovers, and where practical, incorporate plants that are endemic to the Shire of Wollondilly.	To be conditioned accordingly.
All plantings are to be in groups and consist of advanced stock.	To be conditioned accordingly.
In bushfire prone areas, fire retardant species must be used.	To be conditioned accordingly.
5. Tree species used to screen farm buildings must have a height at maturity that is above the highest roof ridgeline of the building.	To be conditioned accordingly.
6. Landscaping must be setback 2 to 2.5 times the height of mature species chosen or a minimum of 12 metres (whichever is the greater) from the farm structure.	To be conditioned accordingly.
7. Refer to Council's Recommended Planting Species List in Volume 1 of this DCP (Section 11.2, Tables 1 - 7).	Noted.

1.3.4 DRAFT AND/OR PLANNING AGREEMENTS ENTERED OR OFFERED TO ENTER <u>INTO</u>

None relevant.







Report of Planning and Economy to the Ordinary Meeting of Council held on Monday 17 October 2016

PE8 - Development Application No.010.2016.00000010.001 - 275 Bargo **Road Bargo**

· 010.2016.00000010.001 – 17 OCTOBER 2016

WOLLONDILLY SHIRE COUNCIL

Report of Planning and Economy to the Ordinary Meeting of Council held on Monday 18 July 2016

> PE1 - Development Application No. DA010.2016.00000010.001 - 275 Bargo Road, Bargo - Intensive Plant Horticulture.

1.3.5 THE REGULATIONS

Clause 92 of the Environmental Planning and Assessment Regulation 2000 (the Regulation) requires that the consent authority take into consideration certain prescribed matters when determining a development application. In the case of a development application for the demolition of a building, the provisions of AS 2601 are required to be considered by Council pursuant to clause 92(1)(b) of the Regulation.

1.4 IMPACT OF THE DEVELOPMENT

Head of Consideration	Comment
Natural Environment	While there has been public interest regarding the potential impacts of the development, subject to conditions of consent as detailed throughout this report, it is considered that there will be no significant adverse impacts upon the natural environment.
Built Environment	Subject to conditions of consent, it is considered that there will be no adverse impacts upon the built environment. The applicant has proposed a 499m² shed. Appropriate landscape will reduce the visual impact of the shed and ameliorate the views of the shed from the adjoining properties.
Social Impacts	Subject to conditions of consent, it is considered that there will be minimal social impacts.
Economic Impacts	Subject to conditions of consent, there will be no adverse economic impacts.

1.5 SUITABILITY OF THE SITE

Subject to conditions of consent, it is considered that the land will be suitable for the development. Issues that have been brought to the applicant's attention from Council have been considered and amendments have been made.

1.6 SECTION 94 AND 94A ASSESSMENT

Date of Lodgement	6/01/2016
Relevant Contributions Plan	2011 Plan







Report of Planning and Economy to the Ordinary Meeting of Council held on Monday 17 October 2016

PE8 – Development Application No.010.2016.00000010.001 – 275 Bargo Road Bargo

ATTACHMENT 2 - 010.2016.00000010.001 - 17 OCTOBER 2016

WOLLONDILLY SHIRE COUNCIL

Report of Planning and Economy to the Ordinary Meeting of Council held on Monday 18 July 2016

PE1 – Development Application No. DA010.2016.00000010.001 – 275 Bargo Road, Bargo - Intensive Plant Horticulture.

Section 94A Contributions

Cost of Development \$559,500

Description	Levy	Applicable	Condition
Development: a) for the purpose of disabled access, b) for the sole purpose of affordable housing, c) for the purpose of reducing the consumption of mains-supplied potable water, or reducing the energy consumption of a building, d) for the sole purpose of the adaptive reuse of an item of environmental heritage, or e) other than the subdivision of land, where a condition under section 94 of the Act has been imposed under a previous development consent relating to the subdivision of the land on which the development is proposed to be carried out."	NONE	N/A	No
Non-residential development with proposed cost between \$100,001 and \$200,000.	0.5%	N/A	No
Non-residential development with proposed cost exceeding \$200,000	1.0%	Yes	Yes

A Section 94A Development Contribution of \$5,595.00 shall be paid to Council. This contribution is calculated from Wollondilly Section 94 Contributions Plan, 2011 based on a 1% levy for non-residential development with a value exceeding \$200,000 and an estimated construction cost of \$559,500.00.

The amount to be paid is to be adjusted at the time of actual payment, in accordance with the provisions of the Wollondilly Development Contributions Plan 2011. The contribution is to be paid prior to the release of the Construction Certificate.



Report of Planning and Economy to the Ordinary Meeting of Council held on Monday 17 October 2016

PE8 – Development Application No.010.2016.00000010.001 – 275 Bargo Road Bargo

ATTACHMENT 2 - 010.2016.00000010.001 - 17 OCTOBER 2016

WOLLONDILLY SHIRE COUNCIL

Report of Planning and Economy to the Ordinary Meeting of Council held on Monday 18 July 2016

PE1 – Development Application No. DA010.2016.00000010.001 – 275 Bargo Road, Bargo - Intensive Plant Horticulture.

1.7 SUBMISSIONS

During the notification periods a total of six (6) submissions were made by three separate submitters, covering both exhibition periods. All submissions were objecting to the proposed development. An outline of the points of objections and the assessing officers comments are provided below.

Concern	Comment
Design layout of the proposed development	
The site is too small to allow such a large development. The proposal makes no mention of any future expansion as requested in the DCP and if the shed size is an indication of production it would indicate a scale three times bigger than proposed.	The site has a total land area of 3.546 hectares. The operations have capacity to expand to the rear of the site and maintain appropriate setbacks to the rear boundary. The proposed shed is consistent with the maximum height and floor area limitations of the DCP. The scale of the shed and the proposed operations are not considered to be an overdevelopment of the subject site.
The narrow L shaped block does not readily allow the necessary setbacks required and give adequate financial return for the remaining land area without breaching the DCP. The 2016 DCP is ambiguous in relation to setbacks as the definition clause included in the 2011 edition includes Hydroponics Controlled Environment Structures at 20 metres not 6m as detailed in the application. I object to the location of the shade net structure and tables, as they are located in a visually prominent area and is highly exposed, being open	The applicant has provided 6m setbacks to the hydroponic beds. This provides adequate space for 3 rows of plantings on the north-east boundary and 2 rows on the southwest. Sufficient space shall be provided for manoeuvring and maintenance of the landscaping and structures. There is not specified setback for the proposed hydroponic beds. Horticulture (field based) is 0m while controlled environment structures (igloos) are 20m. A setback of 6m is considered to be satisfactory for the required landscaping.
and is highly exposed, being open flat pastures. I object to the visual interruption of the landscape, as it is taking away from existing natural view of the existing vista.	Part 3.4.1(3) of WDCP 2016 states that the siting and design of intensive plant agriculture "must not be located in visually prominent areas such as ridgelines and highly exposed areas".



It is considered that the proposed





Report of Planning and Economy to the Ordinary Meeting of Council held on Monday 17 October 2016

PE8 - Development Application No.010.2016.00000010.001 - 275 Bargo **Road Bargo**

ATTACHMENT 2 - 010.2016.00000010.001 - 17 OCTOBER 2016

WOLLONDILLY SHIRE COUNCIL

Report of Planning and Economy to the Ordinary Meeting of Council held on Monday 18 July 2016

PE1 - Development Application No. DA010.2016.00000010.001 - 275 Bargo Road, Bargo - Intensive Plant Horticulture.

Concern	Comment
	location is not located on a ridgeline or a highly exposed location. The site islocated at a lower point in the local geography with the land sloping down toward Dogtrap Creek. While views to the rear of the site from the street and adjoining properties are currently available the proposal will not significantly and nreasonably reduces the amenity enjoyed by the occupants of adjoining residential land by way of the loss of views. The adjoining properties will retain their views to the rear of the site and over the proposed hail structures.
Design, Layout and siting of the Packing Shed	
The Packing Shed does not meet the requirements of the DCP (Bulk & Scale) 540 Sqr metres (should be 500sqr metres) and is over height 7.8 metres The Shed is poorly placed on the landscape and too close to the adjoining properties. By repositioning the shed will minimize the noise face the roller doors away from the prevailing winds and placed thoughtfully any yard lighting deflected will cause minimum impact to surrounding properties. I would like the packing shed repositioned, well away from our residences, and placed on the other side of the site (behind the applicant's existing residence), or better still placed as far as possible down the back.	Following amendment of the proposed design and layout of the shed by the applicant the height of the shed has been reduced to 7m and 499m². The proposed height and floor area are consistent with the siting and design and building height controls in Volume 8 of WDCP 2016. The shed has been repositioned 90° to position the roller doors and light spillage from the shed from the nearest neighbours to the north at No. 295 Bargo Road. While the positioning of the shed to the rear of the existing dwelling would locate the shed further from the adjoining neighbours this would reduce the growing area significantly. With appropriate landscaping and operational conditions it is considered that the potential visual impacts, light spillage, and noise can be suitably ameliorated.





Report of Planning and Economy to the Ordinary Meeting of Council held on Monday 17 October 2016

PE8 – Development Application No.010.2016.00000010.001 – 275 Bargo **Road Bargo**

ATTACHMENT 2 - 010.2016.00000010.001 - 17 OCTOBER 2016

WOLLONDILLY SHIRE COUNCIL

Report of Planning and Economy to the Ordinary Meeting of Council held on Monday 18 July 2016

> PE1 - Development Application No. DA010.2016.00000010.001 - 275 Bargo Road, Bargo - Intensive Plant Horticulture.

Concern

Both Lannate & Dimethoate are not to be used on hydroponic lettuce.

There is also a problem with the pesticides that will be stored in the shed. When the applicants are mixing these pesticides in the shed, we will have the situation where adjoining residents may be inhaling these dangerous chemicals.

Another problem is the possibility of damaged or leaking containers.

Pesticides and chemicals will have a gradual impact on the health of humans and livestock, from spray drift and pesticide residue build-up:-· Clothes on the clothesline contaminated by spray drift, and we will be wearing them not knowing, and the pesticides being absorbed into our skin, slowly building up. bed linen contaminated by spray drift from pesticides contaminating clothes and linen.

We are also greatly concerned about the impact of the smells and run off created from the pesticides and chemicals, commonly used by the industry, and the effect on health, quality of life and the environment. Namely, Dog Trap Creek, which runs behind our/their property and is a tributary of the Bargo River Catchment.

Comment

Department of Primary Industries regulate post approval usage of farm chemicals. A condition is recommended that the use of any pesticide(s) must meet the requirements of any relevant pesticide legislation (currently being the NSW Pesticides Act 1999 and associated regulations such as the Pesticides Regulation 2009, administered through the NSW Department of Environment, Climate Change and Water).

Any chemicals used on the subject site are required to be appropriately located within the shed and stored to ensure that damage to the containers does not occur. While Council cannot say definitively that accidents may not occur that result in chemical spills. The applicant is required to comply with the relevant regulations relating to usage and storage of chemicals and fertilisers.

Under the Pesticides Regulation 2009 you must make a record of all pesticide applications to commercial horticultural crops. The record needs to contain information about:

- who applied the pesticide
- what was applied
- when, how and where it was applied
- what it was applied to
- the quantity that was applied
- if the pesticide was applied outdoors by spray equipment: an estimate of wind speed and direction.

The record must be made within 24 hours of use and kept for three years. Authorised officers of the **Environment Protection Authority** (EPA) may check these records at any reasonable time and penalties





Report of Planning and Economy to the Ordinary Meeting of Council held on Monday 17 October 2016

PE8 - Development Application No.010.2016.00000010.001 - 275 Bargo **Road Bargo**

ATTACHMENT 2 - 010.2016.00000010.001 - 17 OCTOBER 2016

WOLLONDILLY SHIRE COUNCIL

Report of Planning and Economy to the Ordinary Meeting of Council held on Monday 18 July 2016

PE1 - Development Application No. DA010.2016.00000010.001 - 275 Bargo Road, Bargo - Intensive Plant Horticulture.

Concern	Comment
Sonoon	may apply if the records have not been kept in accordance with the Regulation.
	The applicant shall apply all chemicals by hand sprayer. The storage, transport and record-keeping for all chemicals used shall comply with NSW Pesticides Regulations 2009.
Bore Water Issues	
Bore Water in this area is shallow and any aquifer with continuous demand will dry up. Water from these supplies is highly mineralized and may need filtration (is this provided for in this application).	The applicant has indicated that there is an existing bore on the subject site which is to be utilised as part of the development application. Documentary evidence for the Water Access Licence is to be provided to Council prior to the release of an Occupation Certificate for the development. The applicant has requested a Water Access Licence for expansion of the existing dam.
Topography of the Site	
The site has no natural drainage or creek lines within the proposals boundary.	The topography of the site has been considered by the assessing officer. The site does not exceed a 1 in 10 gradient. The site naturally grades from Bargo Road in the south-east toward the existing dam located in the north-west of the site. The proposed drainage and swale construction has been assessed by Council's Development Engineer's and is considered to be satisfactory subject to the preparation of a Soil and Water Management Plan and submission of Engineering Plans prior to the release of a Construction Certificate by Council of a nominated Accredited Certifier.
Waste Water Issues	
Waste water will be created from production of this product over time	The system will operate through the recycling of water through the system





Report of Planning and Economy to the Ordinary Meeting of Council held on Monday 17 October 2016

PE8 – Development Application No.010.2016.00000010.001 – 275 Bargo **Road Bargo**

ATTACHMENT 2 - 010.2016.00000010.001 - 17 OCTOBER 2016

WOLLONDILLY SHIRE COUNCIL

Report of Planning and Economy to the Ordinary Meeting of Council held on Monday 18 July 2016

> PE1 - Development Application No. DA010.2016.00000010.001 - 275 Bargo Road, Bargo - Intensive Plant Horticulture.

Concern

by the overloading of chemical residue and flushing will be required from the tank system as detailed How will this water be treated and where will the waste water be distributed considering the chemical deposits which may remain in the spent water.

This area will need to meet health regulations and will have to be cleaned regularly be hosing down of the area . There is no mention of procedures for this activity within the application. Is this wash-down material collected in a grated system and delivered to a collection tank for removal and if so where will it be distributed considering it may contain contaminates.

Comment

and the ongoing monitoring of the nutrient content of the water Where any nutrient-rich water needs to be discharged, if follows the drainage pathway to the dam, which is effectively a bioretention filter.

It is considered that the cleaning out of the shed will be carried out on a regular basis. A condition is proposed to ensure that the shed and surrounding area is kept clean and tidy. Any materials washed out of the shed would be predominately dirt, plant matter and residues from the hydroponic water containing dissolved nutrients and fertilisers. These materials would not require specific treatment or management. Furthermore, the operation which will employ a total of two (2) employees (both residents) would not be of a scale or intensity that will be producing large amounts or waste and run off from the packing and storage of vegetables. Specific conditions are recommended to limit the operations to three (3) employees. In the applicant's Statement of Environmental Effect the applicant states that the operation will only require two (2) employees due to the extent of the operations. The provision for an extra employee will cover future events which may require an additional employee.

Further expansion of the operations will require a development application and further assessment of the natural. built, social and economic impacts of the proposal.

Landscaping

The landscaping detailed in the

A condition is recommended to

Wollondilly





Report of Planning and Economy to the Ordinary Meeting of Council held on Monday 17 October 2016

PE8 – Development Application No.010.2016.00000010.001 – 275 Bargo Road Bargo

ATTACHMENT 2 - 010.2016.00000010.001 - 17 OCTOBER 2016

WOLLONDILLY SHIRE COUNCIL

Report of Planning and Economy to the Ordinary Meeting of Council held on Monday 18 July 2016

PE1 - Development Application No. DA010.2016.00000010.001 - 275 Bargo Road, Bargo - Intensive Plant Horticulture.

Concern

proposal is inadequate for the site, naming species that will not survive the climatic conditions of the area. Council's DCP part 2 is a good guide and should be abided by The screening nominated does not provide good cover nor long enough to provide adequate protection to the neighbouring properties and should be extended to cover the two boundaries adjacent to the proposal. Much thicker planting should be considered given the toxicity of the chemicals being nominated within the proposal.

Comment

provide three rows of landscaping to the northern and southern boundaries in accordance with the Landscaping controls for Intensive Plant Agriculture. Furthermore, Council's Environment Officer has considered the proposed landscaping species and concluded that the proposed species are satisfactory. The additional row of planting will reduce the potential for views from the adjoining properties into the subject site and may reduce windblown chemical drift to adjoining properties.

Hours of Operation - Noise Issues

The noise issues emanating from the production given the working hours submitted will cause undue stress on adjoining residents .Normal noise abatement should be around 9pm the noise from trucks leaving the property at 2AM could be minimised to a one hour window as pre-loaded trucks should need a small window of time to leave the farm. If this can't be achieved then an alternative forklift system should be considered. There are a number of options available, one of which would be an electric or battery operated forklift with little or no noise generated from the shed area given the times of operation.

I object to the late night hours arid early morning hours when noise will be coming from the packing shed.

The hours of operation, as stated due to the nature of farming operation. The farm will operate 7 days per week:

- The applicant states activities relating to the plants, 6am to 6pm.
- The applicant states packing of the

It is proposed All activities relating to the intensive plant agriculture shall be conducted between the hours of 6am and 10pm Mondays to Sundays. Excluding the movement of one (1) truck from the site outside of the approved hours of operation. Such a truck movement will allow for deliveries to the Sydney markets.

Furthermore, a silenced forklift must be used and only operable between the hours of 6am and 10pm Mondays to Sundays., so as to limit any impacts on the amenity of the adjoining landowners/occupiers.



Report of Planning and Economy to the Ordinary Meeting of Council held on Monday 17 October 2016

PE8 - Development Application No.010.2016.00000010.001 - 275 Bargo **Road Bargo**

ATTACHMENT 2 - 010.2016.00000010.001 - 17 OCTOBER 2016

WOLLONDILLY SHIRE COUNCIL

Report of Planning and Economy to the Ordinary Meeting of Council held on Monday 18 July 2016

PE1 - Development Application No. DA010.2016.00000010.001 - 275 Bargo Road, Bargo - Intensive Plant Horticulture.

6	G
trucks may occur at night 6:30pm to 10:30pm The applicant states - trucks will leave the site to go to market at 2am.	Comment
Noise at packing shed will be an average of 8 hours a night, between 6pm and 2am. 7 days a week.	
Trucks will be coming and going at all hours of the night and early morning to take the produce to market. My sister and her children will be continually subjected to noise: Noise from petrol tractor with forklift attachment, revving its engine, picking up pallets to load trucks. Trucks all hours of the night 7 days a week, reversing beepers sounding during the night, truck headlights shining in windows. People talking early hours in the morning.	
Odour	
There will also be odours coming from the packing shed, drifting into our windows.	The shed has been orientated to face the existing dwelling on the subject site. The opening to the shed is proposed to be located ~78m from the adjoining residence at No. 295 Bargo Road and ~148m from the residence located at No. 265 Bargo Road. These are the closest receptors to potential odours emanating from the shed.
	The assessing officer has consulted with Council's Compliance Officers in relation to the history of complaints associated with intensive plant agriculture and has been informed that there has been extremely limited cases associated with odour associated with intensive plant agriculture. The majority of complaints are associated with the

Wollondilly Shire Council





Report of Planning and Economy to the Ordinary Meeting of Council held on Monday 17 October 2016

PE8 - Development Application No.010.2016.00000010.001 - 275 Bargo **Road Bargo**

ATTACHMENT 2 – 010.2016.00000010.001 – 17 OCTOBER 2016

WOLLONDILLY SHIRE COUNCIL

Report of Planning and Economy to the Ordinary Meeting of Council held on Monday 18 July 2016

PE1 - Development Application No. DA010.2016.00000010.001 - 275 Bargo Road, Bargo - Intensive Plant Horticulture.

Concern	Comment
	potential for spray drift and potential health issues.
Future Expansion	
Given the size of the proposed venture and the massive task that it would be, how likely this is to continue and what measures they will need to take to achieve all that work with just two employees.	A condition is recommended to limit the operation to three (3) employees. This would include the residents of the subject site.
	This will allow the owners to work the property and employ one (1) additional worker should the need arise or circumstances dictate.
	Furthermore, the size of the operations requires limited employees to efficiently run the site.

1.8 THE PUBLIC INTEREST

While there has been opposition to the proposed development, it complies with the provisions of WLEP 2011 and is broadly consistent with WDCP 2011. Subject to conditions of consent, the development is not expected to have any negative impacts on the environment or the amenity of the locality as detailed throughout this report.

FINANCIAL IMPLICATIONS

This matter has no financial impact on Council's adopted budget or forward estimates.

ATTACHMENTS

- Plans of Proposed Development
- 2. Letter from Department of Primary Industries





Report of Planning and Economy to the Ordinary Meeting of Council held on Monday 17 October 2016

PE8 - Development Application No.010.2016.00000010.001 - 275 Bargo **Road Bargo**

ATTACHMENT 2 - 010.2016.00000010.001 - 17 OCTOBER 2016

WOLLONDILLY SHIRE COUNCIL

Report of Planning and Economy to the Ordinary Meeting of Council held on Monday 18 July 2016

> PE1 - Development Application No. DA010.2016.00000010.001 - 275 Bargo Road, Bargo - Intensive Plant Horticulture.

RECOMMENDATION

That Council determine Development Application 010.2016.00000010.001 for Intensive Plant Horticulture, Erection of a Packing Shed, Demolition of an Outbuilding and Enlargement of existing Dam at Lot: 1012 DP: 1067313, No. 275 Bargo Road, Bargo by the granting of development consent subject to the following conditions:

COMPLIANCE

These conditions are imposed to ensure that the development is carried out in accordance with statutory requirements, the conditions of consent and the approved plans to Council's satisfaction.

- Development Consent is granted for Intensive Plant Horticulture, Erection of Hail Net and Packing Shed, Demolition of an Outbuilding and Enlargement of existing Dam at Lot: 1012 DP: 1067313, No. 275 Bargo Road, Bargo.
- Development shall take place in accordance with the following endorsed plans, submitted in respect of Development Application No. 010.2016.00000010.001 except where varied by the following conditions or marked in red on the approved plans:

Plan Title	Author	Date
Site Plan	Technibuild Consulting	As Stamped Approved
Part Site Plan	Technibuild Consulting	As Stamped Approved
Property Access Detail Plan	Technibuild Consulting	As Stamped Approved
Floor Plan, Elevations, Section & Details	Technibuild Consulting	As Stamped Approved
Landscape Plan	HLS Pty Limited	03/01/2015

- Development shall take place in accordance with the recommendations of the following reports:
 - Statement of Environmental Effects prepared by Precise Planning dated December 2015;
 - Environmental Assessment (Flora and Fauna) prepared by Woodlands Environmental Management dated 17 December 2015







Report of Planning and Economy to the Ordinary Meeting of Council held on Monday 17 October 2016

PE8 - Development Application No.010.2016.00000010.001 - 275 Bargo **Road Bargo**

ATTACHMENT 2 - 010.2016.00000010.001 - 17 OCTOBER 2016

WOLLONDILLY SHIRE COUNCIL

Report of Planning and Economy to the Ordinary Meeting of Council held on Monday 18 July 2016

> PE1 - Development Application No. DA010.2016.00000010.001 - 275 Bargo Road, Bargo - Intensive Plant Horticulture.

- In the event of an inconsistency of detail between the relevant plans and elevations the details shown in the elevations shall take precedent.
- (5)The shed shall not be occupied or used until an Occupation Certificate is issued by the Principal Certifying Authority.
- All building work must be carried out in accordance with the provisions of the Building Code of Australia. This condition does not apply to the extent to which an exemption is in force under Clause 187 or 188 of the Environmental Planning & Assessment Regulations, 2000, subject to the terms of any condition or requirement referred to in Clause 187(6) or 188(4).
- The proposal shall be redesigned to achieve the following outcomes:
 - A personal access door(s) shall be provided to the proposed shed in accordance with the Building Code of Australia.

Amended plans demonstrating compliance with this Condition shall be submitted to Council or the nominated Accredited Certifier prior to the issue of a Construction Certificate.

- Unless permitted by another condition of this consent, there shall be no tree clearing unless the vegetation is:
 - Within the footprint of an approved building, access driveway or other structure; or
 - Within three (3) metres of the footprint of an approved building; or (b)
 - preventing the achievement of the minimum asset protection zone requirements under the relevant planning for bushfire protection guidelines.

In this condition Tree Clearing has meaning as described in Clause 5.9(3) of Wollondilly Local Environmental Plan, 2011.

Where any work associated with this consent has the potential to disturb neighbours through the generation of noise, dust, odour, vibration or through deliveries to the site the person with control over the works shall advise the occupants of all adjoining and potentially affected properties of the timing and duration of such works. The land owner has the ultimate responsibility for ensuring that anybody undertaking works under this development consent on their behalf is aware of this requirement and completes the task required by this condition.





Report of Planning and Economy to the Ordinary Meeting of Council held on Monday 17 October 2016

PE8 – Development Application No.010.2016.00000010.001 – 275 Bargo Road Bargo

ATTACHMENT 2 - 010.2016.00000010.001 - 17 OCTOBER 2016

WOLLONDILLY SHIRE COUNCIL

Report of Planning and Economy to the Ordinary Meeting of Council held on Monday 18 July 2016

PE1 – Development Application No. DA010.2016.00000010.001 – 275 Bargo Road, Bargo - Intensive Plant Horticulture.

2. INTEGRATED DEVELOPMENT

These conditions have been imposed to ensure that the development is carried out in accordance with the requirements of other Approval Authorities:

- (1) The attached General Terms of Approval issued by the Department of Primary Industries - Water are included as conditions of this Consent.
- (2) A copy of the Water Access Licence and/or Water Supply Works Approval issued by the Department of Primary Industries - Water is to be provided to Council or the nominated Accredited Certifier prior to the issue of any Occupation Certificate.

3. DEMOLITION

These conditions have been imposed to ensure that the demolition of buildings is carried out with regard to public and environmental safety.

- (1) All demolition works that proposed to demolish (or partially demolish) any building, structure or installation that:
 - Is over 15 metres in height
 - Is a chemical installation
 - Involves a tower crane on site
 - Involves a mobile crane with a rated capacity of more than 100 tonnes
 - Has structural components that are pre-tensioned or posttensioned
 - Involved floor popping
 - Involves explosives
 - Is between four metres and 15 metres in height involving mechanical demolition such as using excavators, bulldozers or cranes
 - Is between 10 metres and 15 metres in height and affects its structural integrity involves the use of load shifting machinery on suspended floors shall be undertaken by a licensed demolisher who is registered with SafeWork NSW (formerly WorkCover Authority of NSW). Details shall be submitted to Council or the nominated Accredited Certifier prior to the commencement of demolition works.







Report of Planning and Economy to the Ordinary Meeting of Council held on Monday 17 October 2016

PE8 – Development Application No.010.2016.00000010.001 – 275 Bargo Road Bargo

ATTACHMENT 2 – 010.2016.00000010.001 – 17 OCTOBER 2016

WOLLONDILLY SHIRE COUNCIL

Report of Planning and Economy to the Ordinary Meeting of Council held on Monday 18 July 2016

PE1 – Development Application No. DA010.2016.00000010.001 – 275 Bargo Road, Bargo - Intensive Plant Horticulture.

- (2) Any demolition works involving asbestos removal must comply with all legislative requirements including the publication How to Safely Remove Asbestos – Code of Practice (December 2011- WorkCover NSW & Safe Work Australia), SafeWork NSW and NSW Environment Protection Agency (EPA) requirements.
- (3) Any work involving lead paint removal must not cause lead contamination of the air or ground.
- (4) All demolition material shall be disposed of in accordance with a waste management plan approved by Wollondilly Shire Council.
- (5) Demolition works shall not create general nuisance by reason of inadequate dust, noise or environmental controls.
- (6) All demolition works should be carried out in a way that ensures that waste is managed in a manner consistent with the "NSW Waste Avoidance and Resource Recovery Strategy 2014-21" (copies can be obtained from the EPA website at http://www.epa.nsw.gov.au/warr/index.htm).
- (7) Demolition shall be carried out to Australian Standard AS2601-2001 The Demolition of Structures and the WorkCover Authority of NSW publication "Demolition work code of practice July 2014" including provision for:
 - Appropriate security fence or builders hoarding shall be installed to prevent public access to the demolition works
 - Induction training for onsite personnel
 - Management of asbestos, contamination and other hazardous materials
 - Dust control
 - Disconnection of gas and electrical supply
 - The demolition shall not hinder pedestrian or vehicle mobility in the locality
 - Control of water pollution and leachate, including the cleaning of vehicle tyres in accordance with the Protection of the Environment Operations Act, 1997.
- (8) The demolition by induced collapse, the use of explosives or onsite burning is not permitted.
- (9) During demolition works all materials and equipment shall be kept entirely within the site and not on adjoining property, footpaths and roads.





Report of Planning and Economy to the Ordinary Meeting of Council held on Monday 17 October 2016

PE8 - Development Application No.010.2016.00000010.001 - 275 Bargo **Road Bargo**

TTACHMENT 2 - 010.2016.00000010.001 - 17 OCTOBER 2016

WOLLONDILLY SHIRE COUNCIL

Report of Planning and Economy to the Ordinary Meeting of Council held on Monday 18 July 2016

> PE1 - Development Application No. DA010.2016.00000010.001 - 275 Bargo Road, Bargo - Intensive Plant Horticulture.

- (10) All demolition work shall be restricted to between the hours of 7.00am and 6.00pm Mondays to Fridays (inclusive), 8.00am to 1.00pm Saturdays, and prohibited on Sundays and Public Holidays.
- (11) Certification is to be provided by the Demolition Contractor that the demolition work has been carried out in accordance with the above conditions. Such certification is to be provided to Council or the nominated Accredited Certifier prior to the issue of any Construction Certificate.

BUILDING DESIGN

These conditions have been imposed to ensure that the appearance/construction of building works complies with the aims and objectives of Council's relevant Development Control Plans, Policies and relevant Statutory Regulations.

- Any external and security lighting installed on the sheds shall be positioned to avoid light spillage to nearby non-agricultural development.
 - A lux diagram is to be submitted to the Principle Certifying Authority prior to the issue of the Occupation Certificate confirming compliance.
- The shed shall incorporate earthy colours. Pale or patterned external finishes or multi-coloured or bright reflective roofs shall not be used.
- Highly contrasting coloured external finishes shall only be used on sills, window heads, string courses etc.
- Any above ground water storage tanks shall be coloured or painted in earthy colours to blend with the natural environment or building immediately adjoining the water tank to reduce their visual impact.

CONSTRUCTION GENERAL

These conditions have been imposed to ensure that all construction work is undertaken to an approved standard and related approvals.

Construction shall not commence on the site, including the placement of temporary buildings, site sheds, earthworks, site excavation, filling or other site preparation works (with the exception of demolition or site survey work), prior to the issue of a Construction Certificate by Council or a nominated Accredited Certifier.





Report of Planning and Economy to the Ordinary Meeting of Council held on Monday 17 October 2016

PE8 - Development Application No.010.2016.00000010.001 - 275 Bargo **Road Bargo**

TTACHMENT 2 – 010.2016.00000010.001 – 17 OCTOBER 2016

WOLLONDILLY SHIRE COUNCIL

Report of Planning and Economy to the Ordinary Meeting of Council held on Monday 18 July 2016

> PE1 - Development Application No. DA010.2016.00000010.001 - 275 Bargo Road, Bargo - Intensive Plant Horticulture.

- All construction and building work shall be restricted to between 7:00am and 5:00pm Mondays to Saturdays (inclusive) and prohibited on Sundays and Public Holidays unless written approval to vary the hours of work is granted by Council.
- Toilet facilities are to be provided, at or in the vicinity of the work site on which work involved in the erection or demolition of a building is being carried out, at the rate of one toilet for every 20 persons or part of 20 persons employed at the site. These facilities are to be provided prior to the commencement of any works and:
 - Must be a standard flushing toilet; and
 - Must be connected: (b)
 - to a public sewer, or
 - if connection to a public sewer is not practicable, to an accredited sewage management facility approved by the Council, or if connection to a public sewer or an accredited sewage management facility is not practicable, to some other sewage management facility approved by the Council.

In this condition:

Accredited sewage management facility means a sewage management facility to which Division 4 of Part 2 of the Local Government (General) Regulation 2005 applies, being a sewage management facility that is installed or constructed to a design or plan the subject of a certificate of accreditation referred to in clause 41 of the Regulation.

Approved by the Council means the subject of an approval in force under Division 4 of Part 2 of the Local Government (General) Regulation 2005.

Sewage Management Facility has the same meaning as it has in the Local Government (General) Regulation 2005.

- Any damage to the Council footway, road or other land shall be restored in accordance with Council's specifications prior to the issue of any Subdivision Certificate for the development.
- An appropriate fence preventing public access to the site shall be erected for the duration of construction works.
- There shall be no burning of builder's rubble, felled trees or other material on site.





Report of Planning and Economy to the Ordinary Meeting of Council held on Monday 17 October 2016

PE8 - Development Application No.010.2016.00000010.001 - 275 Bargo **Road Bargo**

ATTACHMENT 2 – 010.2016.00000010.001 – 17 OCTOBER 2016

WOLLONDILLY SHIRE COUNCIL

Report of Planning and Economy to the Ordinary Meeting of Council held on Monday 18 July 2016

> PE1 - Development Application No. DA010.2016.00000010.001 - 275 Bargo Road, Bargo - Intensive Plant Horticulture.

All excavation and backfilling associated with the erection or demolition of a building must be executed safely and in accordance with appropriate professional standards.

All excavations associated with the erection or demolition of a building must be properly guarded and protected to prevent them from being dangerous to life or property.

- (8) If the soil conditions require it:
 - Retaining walls associated with the erection or demolition of a building or other approved methods of preventing movement of the soil must be provided; and
 - (b) Adequate provision must be made for drainage.
- The hydroponic beds shall not interfere with the existing sewerage (9)disposal system.
- (10) The hydroponic beds shall not be erected within 1.5m from the existing sewerage management system.

ENGINEERING & CONSTRUCTION SPECIFICATIONS

These conditions have been imposed to ensure that developments within the Shire are of a standard which is both safe and acceptable to Council and members of the public.

- All works are to be designed and carried out in accordance with Wollondilly Shire Council's adopted Design and Construction Specification.
- Engineering design plans for the access, truck turning area and stormwater management and dams, shall be submitted to Council with the S138 Consent Certificate application prior to issue of any works associated with this development. Engineering plan checking and inspection fees will be advised for payment prior to the issue of the approved plans and S138 Consent Certificate. All levels are to be reduced to Australian Height Datum. Design parameters shall comply with the requirements of Council's Design Specifications.
- (3) A "Soil and Water Management Plan" (SWMP) that outlines the measures that will be taken to limit and contain sediment laden runoff during construction shall be submitted to Council or the nominated Accredited Certifier.





Report of Planning and Economy to the Ordinary Meeting of Council held on Monday 17 October 2016

PE8 - Development Application No.010.2016.00000010.001 - 275 Bargo **Road Bargo**

WOLLONDILLY SHIRE COUNCIL

Report of Planning and Economy to the Ordinary Meeting of Council held on Monday 18 July 2016

> PE1 - Development Application No. DA010.2016.00000010.001 - 275 Bargo Road, Bargo - Intensive Plant Horticulture.

The measures shall be in accordance with Council's Construction Specification and the Department of Housing's "Blue Book". The plan is to be approved by Council or the nominated Accredited Certifier with the engineering plans.

Upon completion of construction, the works shall be certified by a suitably qualified Civil or Geotechnical Engineer.

A Registered Surveyor shall prepare work as executed plans of all stormwater management and the dam.

Dam capacity volumes are to be provided on the plans. A copy of all documents shall be submitted to Council prior to the issue of an Occupation Certificate for the development.

DRAINAGE/STORMWATER 7.

These conditions have been imposed to ensure drainage/stormwater is appropriately managed.

The person who has the benefit of this consent shall incorporate adequate dissolved pollutant, silt, grass and oil pollutant controls into the stormwater management system.

The pollution control devices shall be located within the property and shall be regularly maintained at the applicant's cost.

Details of the stormwater pollution control system shall be shown on the engineering plans and approved by Council.

- Engineering plans for the required stormwater drainage work must be prepared by a suitably qualified professional in accordance with Council's Design and Construction Specifications. Engineering plan checking and inspection fees will be advised for payment prior to the issue of the approved plans. These plans must be approved by Council before the commencement of construction work.
- Stockpiles and storage bins for any materials shall be located clear of drainage lines and in such a position that they are within the erosion containment boundary. Stormwater diversion drains are to be constructed to intercept and divert runoff away from any stockpiles, bins and composting areas.





Report of Planning and Economy to the Ordinary Meeting of Council held on Monday 17 October 2016

PE8 - Development Application No.010.2016.00000010.001 - 275 Bargo **Road Bargo**

WOLLONDILLY SHIRE COUNCIL

Report of Planning and Economy to the Ordinary Meeting of Council held on Monday 18 July 2016

> PE1 - Development Application No. DA010.2016.00000010.001 - 275 Bargo Road, Bargo - Intensive Plant Horticulture.

- All drainage works shall be carried out in accordance with the Plumbing and Drainage Act 2011 and Australian Standard AS/NZS 3500 except where otherwise provided in the Local Government Act 1993, or the Local Government (General) Regulation, 2005.
- A drainage system shall be provided that ensures appropriate management of stormwater. In this regard the system shall collect and convey runoff from storms up to the 10% AEP to a point suitable for integration with a suitable natural or constructed stormwater drainage system. Defined overland flow paths shall be provided to safely convey runoff from storm events up to the 1% AEP.
- The disposal of any overflow water from any dams, structures and/or the market garden areas is not permitted to be directed to Dogtrap Creek or into any of the riparian/Shale/Sandstone Transitional Forest vegetation.
- The development shall incorporate an integrated approach to water management using alternative water sources (e.g. water tanks, recycled irrigation water etc) wherever possible.
- All drainage swales shall be wide, gently sloping, suitably grassed and maintained at all times to reduce erosion, increase infiltration and act as biological filters.
- Stormwater runoff from the roof of the proposed shed shall be discharged to an on-site water tank. Such a water tank shall be in accordance with State Environmental Planning Policy (Exempt and Complying Development Codes) 2008 and where applicable shall be in accordance with Australian Standard AS/NZS 3500.3.2 - Stormwater Drainage.

Details of the stormwater tank shall be provided on the Building Plans for approval by Council or a nominated Accredited Certifier prior to the release of a Construction Certificate.

CARPARKING/LOADING/ACCESS

These conditions have been imposed to:

- Ensure that adequate provision is made for off street parking, appropriate to the volume and turnover of traffic generated by the development.
- Ensure that adequate manoeuvring space is provided for parking areas, loading bays and entry facilities.





Report of Planning and Economy to the Ordinary Meeting of Council held on Monday 17 October 2016

PE8 – Development Application No.010.2016.00000010.001 – 275 Bargo Road Bargo

ATTACHMENT 2 - 010.2016.00000010.001 - 17 OCTOBER 2016

WOLLONDILLY SHIRE COUNCIL

Report of Planning and Economy to the Ordinary Meeting of Council held on Monday 18 July 2016

PE1 – Development Application No. DA010.2016.00000010.001 – 275 Bargo Road, Bargo - Intensive Plant Horticulture.

- (1) The applicant shall provide and maintain an all-weather standard gravel access from Bargo Road to the proposed truck turning area and shed, as generally shown on the concept plan by Technibuild Consulting. Details shall be included on the Engineering Plans for approval.
- (2) All vehicles shall enter and leave the site in a forward direction.

9. PUBLIC ROADS

These conditions have been imposed to ensure all public works required by the development are provided to an adequate standard.

- (1) Prior to the issue of an Occupation Certificate, the existing vehicular driveway and pipe crossing on Bargo Road shall be upgraded by providing a pipe extension to a minimum 7.32m overall culvert width, sufficient for heavy vehicle access, and increased cover over the pipe culvert to a minimum of 200mm. Details of the driveway upgrade shall be shown on the engineering plans.
 - The driveway is to be inspected to the satisfaction of Council's Development Engineer. An inspection fee, in accordance with Council's Fees and Charges, will be payable prior to issue of S138 consent certificate.
- (2) In accordance with Section 138 of the Roads Act a 138 Consent Certificate must be obtained from Council's Infrastructure Planning Section a minimum 7 days prior to commencement of work. A fee is payable for issue of this Consent Certificate.
- (3) Access gates to the site must be set back no less than 15 metres from the edge of bitumen.

10. EROSION AND SEDIMENT CONTROL

These conditions have been imposed to minimise the impact of the development on the environment and on adjoining properties.

- (1) Erosion and sediment control devices are to be installed prior to any construction activity on the site. These devices are to be maintained for the full period of construction and beyond this period where necessary.
- (2) All disturbed areas are to be stabilised by turfing, mulching, paving or otherwise suitably stabilised within 30 days of completion.
- (3) Topsoil stripped from the construction site is to be stockpiled and protected from erosion until re-used during landscaping.







Report of Planning and Economy to the Ordinary Meeting of Council held on Monday 17 October 2016

PE8 – Development Application No.010.2016.00000010.001 – 275 Bargo Road Bargo

ATTACHMENT 2 - 010,2016,00000010,001 - 17 OCTOBER 2016

WOLLONDILLY SHIRE COUNCIL

Report of Planning and Economy to the Ordinary Meeting of Council held on Monday 18 July 2016

PE1 – Development Application No. DA010.2016.00000010.001 – 275 Bargo Road, Bargo - Intensive Plant Horticulture.

- (4) Vehicle access is to be controlled so as to prevent tracking of sediment onto adjoining roadways, particularly during wet weather or when the site has been affected by wet weather.
- (5) Stockpiles of construction and landscaping materials, and site debris are to be located clear of drainage lines and in such position that they are within the erosion containment boundary or are equivalently protected from erosion and do not encroach upon any footpath, natural strip or roadway.
- (6) The installation of the erosion and sediment control devices identified on the Soil and Water Management Plan shall be completed prior to any construction taking place on the site. These devices are to be maintained so as to prevent the discharge of silt into adjoining water course or table drains.

11. EARTH FILL

These conditions have been imposed to ensure the safe disposal of fill.

- (1) Apart from areas used for growing, all filling on the site shall be compacted to not less than 95% Standard Compaction. A report on the site filling is to be submitted in accordance with Wollondilly Shire Council's Design & Construction Specifications by an appropriately qualified Geotechnical Engineer or Soil Scientist.
 - Such a report shall be supported by a survey plan of the site indicating the areas filled and depth of fill in relation to the lot boundaries.
- (2) There shall be no loss of support or encroachment of fill onto adjoining lands as a result of excavation or filling within the site.
- (3) No landfilling or works shall be carried out within 40 metres of a watercourse, as defined by the Water Management Act, 2000 unless a controlled activity permit has been issued by the Department of Primary Industries – Office of Water.
- (4) Surface stormwater shall be controlled in such a manner that no significant alterations to existing flows onto adjoining properties occur.
- (5) Only fill characterised as VENM or ENM under the guidelines of the NSW Environmental Protection Authority may be used in this development. Copies of validation reports for all fill used shall be retained and presented to Council on request.







Report of Planning and Economy to the Ordinary Meeting of Council held on Monday 17 October 2016

PE8 - Development Application No.010.2016.00000010.001 - 275 Bargo **Road Bargo**

TTACHMENT 2 - 010.2016.00000010.001 - 17 OCTOBER 2016

WOLLONDILLY SHIRE COUNCIL

Report of Planning and Economy to the Ordinary Meeting of Council held on Monday 18 July 2016

> PE1 - Development Application No. DA010.2016.00000010.001 - 275 Bargo Road, Bargo - Intensive Plant Horticulture.

Where Council cannot be satisfied that the fill is suitable for its proposed use with regard to potential contamination the filled area shall not be used and works in that area shall cease until the fill is validated to the satisfaction of a NSW EPA accredited Site Auditor.

INSPECTIONS

These conditions have been imposed to ensure that construction works are undertaken to an approved standard.

- The engineering works shall be inspected by the Principal Certifying Authority at the following stages of construction to ensure they comply with Council's Construction Specification and associated approvals:
 - Prior to commencement of any construction work on the site, after erosion and sediment control and traffic control measures are implemented
 - When drainage lines have been laid, jointed and bedded, prior to backfilling.
 - When roadworks have been excavated to subgrade, prior to placing of pavement.
 - During the roller test, which is to be carried out using a three point roller or approved equivalent.
 - At practical completion of works.

Note: It is the responsibility of the applicant or contractor to notify the Principal Certifying Authority when inspections are required. Failure to notify may lead to additional work being required prior to issue of inspection certificates. A minimum of 24 hours notice is required for inspections where Council is the Principal Certifying Authority.

Building works shall be inspected by the Principal Certifying Authority at critical stages of construction to ensure they comply with the Building Code of Australia and associated approvals. Where Wollondilly Shire Council is nominated as the Principal Certifying Authority these inspections shall include:

Packing Shed

- Pier holes before pouring of concrete
- Steel reinforcing before pouring of concrete
- Wet area damp proofing and flashing before lining
- Structural steel work before covering
- Stormwater drainage before backfilling
- Bearers and joist inspection before flooring is fixed





Report of Planning and Economy to the Ordinary Meeting of Council held on Monday 17 October 2016

PE8 - Development Application No.010.2016.00000010.001 - 275 Bargo **Road Bargo**

ATTACHMENT 2 - 010.2016.00000010.001 - 17 OCTOBER 2016

WOLLONDILLY SHIRE COUNCIL

Report of Planning and Economy to the Ordinary Meeting of Council held on Monday 18 July 2016

> PE1 - Development Application No. DA010.2016.00000010.001 - 275 Bargo Road, Bargo - Intensive Plant Horticulture.

- Frame work before internal cladding or lining is fixed
- Completion of the building work before occupation or use
- Hail Netting and Hydroponic beds
- Pier holes before pouring of concrete
- Stormwater drainage before backfilling
- Completion of the building work before occupation or use.
- If the Principal Certifying Authority notifies the site manager or other contractor that a work or works are unsatisfactory for any reason all works on the site shall cease until the matter is resolved to the satisfaction of the Principal Certifying Authority.

SERVICES

These conditions have been imposed to ensure that an adequate level of services are provided for the development.

A Section 73 Compliance Certificate under the Sydney Water Act 1994 must be obtained.

Application must be made through an authorised Water Servicing Coordinator. Please refer to the Building Developing and Plumbing section of the web site www.sydneywater.com.au then refer to "Water Servicing Co-ordinator" under "Developing Your Land" or telephone 13 20 92 for assistance.

The Section 73 Certificate must be submitted to the Principal Certifying Authority prior to the issue of any Occupation Certificate for the development.

All power and services provided to the development within the site shall be underground.

14. WASTE MANAGEMENT

These conditions have been imposed to enquire that wastes are correctly stored, disposed of and controlled at all times to prevent accidents and to maintain clean and tidy premises.

Disposal of construction and building waste material shall be undertaken in accordance with the Waste Management Plan submitted with the Development Application.





Report of Planning and Economy to the Ordinary Meeting of Council held on Monday 17 October 2016

PE8 – Development Application No.010.2016.00000010.001 – 275 Bargo Road Bargo

ATTACHMENT 2 - 010.2016.00000010.001 - 17 OCTOBER 2016

WOLLONDILLY SHIRE COUNCIL

Report of Planning and Economy to the Ordinary Meeting of Council held on Monday 18 July 2016

PE1 – Development Application No. DA010.2016.00000010.001 – 275 Bargo Road, Bargo - Intensive Plant Horticulture.

- (2) Prior to the issue of any Occupation Certificate the applicant shall submit to Council or the nominated Accredited Certifier details for the collection and disposal of internal waste generated by the intensive plant agriculture and associated shed to be arranged through a licensed authorised contractor.
- (3) Arrangements shall be in place for the regular maintenance and cleaning of the shed.
- (4) A designated general waste/recycling storage area shall be included within the shed in accordance with the requirements of the Building Code of Australia. Details are to be submitted to the Principal Certifying Authority for approval prior to the issue of the Occupation Certificate.

15. OCCUPATION & USE

These conditions have been imposed to ensure the development and associated activities/operation are acceptable in terms of the amenity of the neighbourhood and the public interest whilst maintaining its functional operation.

- (1) The shed shall not be used for habitable purposes.
- (2) The shed shall be used in association with the intensive plant agriculture activities on the site and shall not be separately let or occupied.
- (3) A copy of the Water Access Licence and/or Water Supply Works Approval for the dam and the bore issued by the Department of Primary Industries Water is to be provided to Council or the nominated Accredited Certifier prior to the issue of any Occupation Certificate.
- (4) The disturbed areas surrounding the approved work shall be reinstated to Council's satisfaction upon completion of the work.
- (5) The premises shall be maintained in a clean and tidy state at all times.
- (6) The footpaths shall be kept clear of signs, fixtures and goods at all times.
- (7) The premises shall be constructed and operated in such a manner so as not to interfere with the amenity of the neighbourhood by reason of the emission of discharge of noise, fumes, vapour, steam, soot, ash, dust, waste water, waste water products, grit, oil or other harmful product.







Report of Planning and Economy to the Ordinary Meeting of Council held on Monday 17 October 2016

PE8 - Development Application No.010.2016.00000010.001 - 275 Bargo Road Bargo

ATTACHMENT 2 - 010.2016.00000010.001 - 17 OCTOBER 2016

WOLLONDILLY SHIRE COUNCIL

Report of Planning and Economy to the Ordinary Meeting of Council held on Monday 18 July 2016

PE1 – Development Application No. DA010.2016.00000010.001 – 275 Bargo Road, Bargo - Intensive Plant Horticulture.

- (8) Dust shall be controlled so that it will not leave the site.
- (9) All activities relating to the intensive plant agriculture shall be conducted between the hours of 6am and 10pm Mondays to Sundays.
- (10) The operation shall employ no more than three (3) persons including any current residents of the subject site who may be employed by the intensive plant agriculture business.
- (11) No external flood lighting or the light shall be permitted to be employed to allow field based work outside of daylight hours.
- (12) The development shall be operated so that it does not give rise to an "offensive odour" as defined in the Protection of the Environment Operations Act, 1997.

Offensive odour means an odour:

- that, by reason of its strength, nature, duration, character or quality, or the time at which it is emitted, or any other circumstances:
 - (i) is harmful to (or is likely to be harmful to) a person who is outside the premises from which it is emitted; or
 - (ii) interferes unreasonably with (or is likely to interfere unreasonably with) the comfort or repose of a person who is outside the premises from which it is emitted; or
- (b) that is of a strength, nature, duration, character or quality prescribed by the regulations or that is emitted at a time, or in other circumstances, prescribed by the regulations.
- (13) The applicant is advised that Council reserves the right to restrict the days and hours of operation if considered necessary to prevent the emission of "offensive noise" as defined in the Protection of the Environment Operations Act, 1997.

Offensive noise means noise:

- (a) that, by reason of its level, nature, character or quality, or the time at which it is made, or any other circumstances:
 - is harmful to (or is likely to be harmful to) a person who is outside the premises from which it is emitted; or







Report of Planning and Economy to the Ordinary Meeting of Council held on Monday 17 October 2016

PE8 - Development Application No.010.2016.00000010.001 - 275 Bargo **Road Bargo**

ATTACHMENT 2 – 010.2016.00000010.001 – 17 OCTOBER 2016

WOLLONDILLY SHIRE COUNCIL

Report of Planning and Economy to the Ordinary Meeting of Council held on Monday 18 July 2016

> PE1 - Development Application No. DA010.2016.00000010.001 - 275 Bargo Road, Bargo - Intensive Plant Horticulture.

- interferes unreasonably with (or is likely to interfere unreasonably with) the comfort or repose of a person who is outside the premises from which it is emitted; or
- that is of a level, nature, character or quality prescribed by the regulations or that is made at a time, or in other circumstances, prescribed by the regulations.
- (14) The shed or hydrponic beds shall not be occupied or used until an Occupation Certificate is issued by the nominated Principal Certifying Authority.
- (15) Silenced forklifts must be used and only operable between 6am and 10pm, Mondays to Sundays, so as to limit any impacts on the amenity of the adjoining landowners/occupiers.
- (16) Should any organic fertilisers be used in the operation and use of the Intensive Plant Agriculture (Horticulture) facility, such material shall be spread and watered immediately upon delivery to the site and not stockpiled so as to avoid any opportunity for offensive odours to generate.
- (17) No unprocessed or raw manure shall be utilised in the Intensive Plant Agriculture (Horticulture) facility.
- (18) Trucks servicing the development shall enter and leave the site only between the operating hours, being of 6am and 10pm, Mondays to Sundays. One additional (1) truck movement shall be permitted between 10pm and 3am each day to permit the delivery of vegetables to the markets.
- (19) The use of any pesticide(s) must meet the requirements of any relevant pesticide legislation (currently being the Pesticides Act 1999 (NSW) and associated regulations such as the Pesticides Regulation 2009. Pesticides Amendment (Records) Regulation 2001 and the Pesticides Amendment (User Training) Regulation, administered through the NSW Department of Environment, Climate Change and Water).
- (20) The storage, transport, and keeping of records for all pesticides used in crop production are to be in accordance with any relevant legislation (currently being the Pesticides Regulation 2009).
- (21) The storage and application of fertilisers shall be in accordance with the Fertilisers Act 1985.





Report of Planning and Economy to the Ordinary Meeting of Council held on Monday 17 October 2016

PE8 – Development Application No.010.2016.00000010.001 – 275 Bargo Road Bargo

ATTACHMENT 2 - 010.2016.00000010.001 - 17 OCTOBER 2016

WOLLONDILLY SHIRE COUNCIL

Report of Planning and Economy to the Ordinary Meeting of Council held on Monday 18 July 2016

PE1 - Development Application No. DA010.2016.00000010.001 - 275 Bargo Road, Bargo - Intensive Plant Horticulture.

- (22) The operation of the development shall be such that it complies with the requirements of the Protection of the Environment Operations Act, 1997 at all times.
- (23) All machinery and stationary noise generating equipment shall be located, where practical, away from property boundaries to ensure the protection of the amenity of the adjoining landowners/occupiers.
- (24) Cultivation between hydroponic beds should be minimised and only undertaken for moisture and ground cover retention.
- (25) This consent does not approve the retailing of any products grown and/or produced on-site.
- (26) The hydroponic beds and hail structures are to be maintained to ensure that the structures do not fall into disrepair. The netting shall not be allowed to become detached from the main structure at any time.
- (27) Wastewater generated by the hydroponic beds and any associated watering system shall be assimilated within the property boundaries.
- (28) If Council receives three (3) independent complaints in one (1) month in relation to the emission of noise and/or odour from the subject property and such complaints are verified by Council, then the owners will comply with all such reasonable directions as may be given by Council (after consultation by Council with the owners) with the objective of ameliorating the said impacts.
- (29) All refuse (organic matter) shall be disposed of either into an onsite waste receptacle or ploughed into the site as soon as practical to minimise odour generation from decaying burden.
- (30) Wherever practical, ploughing and the application of fertiliser and pesticides shall be avoided on windy days to minimise dust impacts on adjoining properties.

16. SIGNS

These conditions have been imposed to ensure that signs are properly designed, located and maintained so as not to impact upon the existing streetscape.







Report of Planning and Economy to the Ordinary Meeting of Council held on Monday 17 October 2016

PE8 – Development Application No.010.2016.00000010.001 – 275 Bargo Road Bargo

ATTACHMENT 2 - 010.2016.00000010.001 - 17 OCTOBER 2016

WOLLONDILLY SHIRE COUNCIL

Report of Planning and Economy to the Ordinary Meeting of Council held on Monday 18 July 2016

PE1 – Development Application No. DA010.2016.00000010.001 – 275 Bargo Road, Bargo - Intensive Plant Horticulture.

- (1) An application under the provisions of the Environmental Planning & Assessment Act, shall be submitted to and approved by Council prior to the erection and/or display of any advertising signs unless the sign is exempt development as defined by that Act and in accordance with State Environmental Planning Policy (Exempt and Complying Development Codes) 2008 or Schedule 2 of Wollondilly Local Environmental Plan 2011.
- (2) No advertising flags or banners or the like are to be erected on or attached to Council's footpaths, street lights or telegraph poles.

17. HERITAGE

These conditions have been imposed to ensure that development is carried out in a manner sensitive to the heritage values in the locality.

- (1) Should any historical relics be unexpectedly discovered in any areas of the site not subject to an excavation permit, then all excavation or disturbance to the area is to stop immediately and the Heritage Council of NSW should be informed in accordance with Section 146 of the Heritage Act 1977.
- (2) Should any Aboriginal relics be unexpectedly discovered in any areas of the site not subject to an excavation permit, then all excavation or disturbance to the area is to stop immediately and the National Parks and Wildlife Service (NPWS) should be informed in accordance with Section 91 of the National Parks and Wildlife Act, 1974.

18. LANDSCAPING

These conditions have been imposed to reduce the impact of any development activity on the landscape/scenic quality through vegetation works and maintenance.

- (1) The development shall be undertaken in accordance with the provisions of Clause 5.9 of Wollondilly Local Environmental Plan 2011 (WLEP 2011) and Section 2.3 of Volume 1 of Wollondilly Development Control Plan 2011 (DCP 2011). Under these provisions a person shall not, except with the consent of Council, ringbark, cut down, top, lop or wilfully destroy any tree or vegetation without a permit unless it is exempted under WLEP 2011 or DCP 2011.
- (2) Landscaping is to be installed in accordance with the approved Plan prior to the release of the Occupation Certificate, except for the following amendments, prior to the release of the Occupation Certificate:







Report of Planning and Economy to the Ordinary Meeting of Council held on Monday 17 October 2016

PE8 - Development Application No.010.2016.00000010.001 - 275 Bargo **Road Bargo**

WOLLONDILLY SHIRE COUNCIL

Report of Planning and Economy to the Ordinary Meeting of Council held on Monday 18 July 2016

> PE1 - Development Application No. DA010.2016.00000010.001 - 275 Bargo Road, Bargo - Intensive Plant Horticulture.

- three (3) rows of Sweet Bay (Laurus Nobilis) shall be planted to the north-eastern boundary to the extent as marked on the approved Landscape Plan prepared by HLS Pty Limited. The hydroponic tables shall be adjusted to permit the plantings and sufficient room for manoeuvring and maintenance of the landscaping, hydroponic tables and hail netting.
- all plantings are to be in groups and consist of advanced stock, (b)
- landscaping shall not impede solar access to growing crops, and
- (d) all plantings are to be in groups and consist of advanced stock, and
- fire retardant species must be used, and
- tree species used to screen farm buildings must have a height at maturity that is above the highest roof ridgeline of the building,
- landscaping must be maintained in accordance with the details provided on that Plan at all times, and
- when mature, such landscaping shall be sufficient to intercept a direct line of sight from the public road.

The landscaping must be maintained in accordance with the details provided on that Plan at all times.

Prior to the issue of any Occupation Certificate, all exposed earth areas throughout the site, all existing and any drainage swales constructed in association with this consent and all areas between the sheds shall be seeded and grassed. Such areas shall be maintained for the life of the development.

19. VEGETATION MANAGEMENT

These conditions have been imposed to protect significant vegetation that has been identified on the subject land.

- No works are to be undertaken within 5m radius of the drip zone of the tree(s) or vegetation nominated for retention.
- Earthworks are not permitted within a 5 metre radius of the drip zone of nominated or significant trees.

WEED MANAGEMENT 20.

These conditions have been imposed to ensure that noxious and environmental weeds on the subject land are appropriately managed.





Report of Planning and Economy to the Ordinary Meeting of Council held on Monday 17 October 2016

PE8 - Development Application No.010.2016.00000010.001 - 275 Bargo **Road Bargo**

ATTACHMENT 2 – 010.2016.00000010.001 – 17 OCTOBER 2016

WOLLONDILLY SHIRE COUNCIL

Report of Planning and Economy to the Ordinary Meeting of Council held on Monday 18 July 2016

> PE1 - Development Application No. DA010.2016.00000010.001 - 275 Bargo Road, Bargo - Intensive Plant Horticulture.

- A Weed Eradication and Management Plan shall be prepared by a suitable qualified and experienced person(s) and shall be submitted to the Council or a nominated accredited certifier for approval prior to the release of any Construction Certificate and shall include:
 - An inventory of all Noxious and Environmental weeds on the development site and a site plan indicating the weed infestations with reference to the species and degree of infestation (ie., low, medium, high).
 - A treatment schedule in tabulated form, specifying for each species:
 - The method of treatment (mechanical, herbicide use or (i) cultural such as pasture improvement or grazing);
 - The rates of application methods of all herbicide treatments;
 - The primary control treatment to achieve a minimum 70% kill and a secondary control treatment to achieve a minimum 90% kill; and
 - The timing of treatments.
 - An annual weed maintenance program indicating the methods to be implemented to maintain a weed-free site.
 - Details of any methods of disposal of weed material.

NOTE: If the suitably qualified and experienced person provides evidence to the satisfaction of Principal Certifying Authority that the site is free of noxious or environmental weeds that evidence will be taken to satisfy this condition.

All preliminary weed treatment measures identified in the weed eradication and management plan shall be carried out prior to the release of the Occupation Certificate.

21. EARTH DAMS

These conditions have been imposed to ensure all works are carried out in accordance with Wollondilly Development Control Plan 2016 – Volume 8 Section 3.6 Earth Dams.

The proposed earth dam works shall be constructed generally as shown in the approved plans by Technibuild Consulting.





Report of Planning and Economy to the Ordinary Meeting of Council held on Monday 17 October 2016

PE8 - Development Application No.010.2016.00000010.001 - 275 Bargo **Road Bargo**

ATTACHMENT 2 - 010.2016.00000010.001 - 17 OCTOBER 2016

WOLLONDILLY SHIRE COUNCIL

Report of Planning and Economy to the Ordinary Meeting of Council held on Monday 18 July 2016

> PE1 - Development Application No. DA010.2016.00000010.001 - 275 Bargo Road, Bargo - Intensive Plant Horticulture.

- The earth dam is to have a cut off trench constructed along the entire length of the embankment. The trench shall be taken down at least 0.3 metre into impervious soil and backfilled with impervious material.
- The slope of the embankment batter is to conform with the ratio of 3H: 1V for both the upstream and downstream slopes.
- Any excess water from the dam is not to have an adverse effect on neighbouring properties. All excess water is to be contained on the property which contains the dam, before meeting with a downstream watercourse
- A minimum of 1.0 metre is to be established for freeboard (the height from the water level to the top of the dam wall). This must increase by 10% for every metre over a 3 metre high wall.
- The bywash is to be excavated 200mm below the top water level and backfilled with compacted topsoil and planted with a suitable holding grass such as kikuyu or couch. No trees or shrubs are to be planted in the bywash area.
- The bywash cut batter is to have a minimum steepness of 1.5:1.
- The earth dam is to have a cut off trench which is to be taken down a minimum of 300mm into impervious soil and backfilled with suitable impervious material.
- The dam bywash is not to direct flows onto the downstream toe.
- (10) Certification from a Registered Surveyor is to be submitted to Council verifying that capacity of the dam does not exceed 1069 cubic metres.
- (11) The width of a dam crest must be a minimum of 3 metres for a 3 metre high dam wall. The crest must increase in width 500mm from every metre above a 3 metre high dam.
- (12) Soils predominantly consisting of gravels; organic soils or peat must not be used for dam construction or batters. The material used to construct an embankment should be sufficiently impervious to keep seepage low and to be stable. A soil with 25% clay content is ideal to form an impervious barrier.
- (13) Notice shall be provided to Council one or two business days prior to the commencement of land filling works and within two business days of the completion of such works.





Report of Planning and Economy to the Ordinary Meeting of Council held on Monday 17 October 2016

PE8 - Development Application No.010.2016.00000010.001 - 275 Bargo **Road Bargo**

ATTACHMENT 2 - 010.2016.00000010.001 - 17 OCTOBER 2016

WOLLONDILLY SHIRE COUNCIL

Report of Planning and Economy to the Ordinary Meeting of Council held on Monday 18 July 2016

> PE1 - Development Application No. DA010.2016.00000010.001 - 275 Bargo Road, Bargo - Intensive Plant Horticulture.

- (14) To avoid erosion cracking of soil around spillway pipes and movement of water along the pipe line, gypsum should be applied below, above and around the pipe for a minimum distance of 2 metres. The trench for the pipe is to be cut into the natural ground under the earth bank or through a compacted section of bank. The base width of the pipe trench is generally about 300mm wider than the diameter of the pipe. The trench should be cut and the pipe installed as early as possible in the construction process to allow the excavation time to settle and compact as cutting through the completed embankment creates a point of weakness which may result in failure.
- (15) Upon completion of construction, the works shall be certified by an appropriately qualified professional Engineer or a Registered Surveyor shall prepare work as executed plans, with a copy of all documents submitted to Council for its records.

TREE REMOVAL

These conditions are imposed to ensure that the removal of trees is undertaken in a safe and environmentally sensitive manner.

- All trees greater than 3 metres in height or with a branch spread greater than 3 metres are to be clearly marked on the Engineering Plans.
- Prior to the commencement of any work all mature trees shall be inspected by a qualified arborist/bush regenerator. Those trees that are considered are to be clearly marked and are to be inspected by a Council Officer prior to work commencing.

SECTION 94 CONTRIBUTIONS

These conditions have been imposed to ensure the adequate provision of public facilities required as a result of the development.

A Section 94A Development Contribution of \$5,595.00 shall be paid to Council. This contribution is calculated from Wollondilly Section 94 Contributions Plan, 2011 based on a 1% levy for non-residential development with a value exceeding \$200,000 and an estimated construction cost of \$559,500.00.

The amount to be paid is to be adjusted at the time of actual payment, in accordance with the provisions of the Wollondilly Development Contributions Plan 2011. The contribution is to be paid prior to the release of the Construction Certificate.





Report of Planning and Economy to the Ordinary Meeting of Council held on Monday 17 October 2016

PE8 - Development Application No.010.2016.00000010.001 - 275 Bargo **Road Bargo**

ATTACHMENT 2 - 010.2016.00000010.001 - 17 OCTOBER 2016

WOLLONDILLY SHIRE COUNCIL

Report of Planning and Economy to the Ordinary Meeting of Council held on Monday 18 July 2016

> PE1 - Development Application No. DA010.2016.00000010.001 - 275 Bargo Road, Bargo - Intensive Plant Horticulture.

PRESCRIBED CONDITIONS UNDER THE ENVIRONMENTAL PLANNING & ASSESSMENT ACT, 1979.

These conditions are imposed as they are mandatory under the Act.

- COMPLIANCE WITH BUILDING CODE OF AUSTRALIA AND INSURANCE REQUIREMENTS UNDER THE HOME BUILDING ACT
 - For the purposes of section 80A (11) of the Act, the following (a) conditions are prescribed in relation to a development consent for development that involves any building work:
 - (i) that the work must be carried out in accordance with the requirements of the Building Code of Australia,
 - in the case of residential building work for which the Home Building Act 1989 requires there to be a contract of insurance in force in accordance with Part 6 of that Act, that such a contract of insurance is in force before any building work authorised to be carried out by the consent commences.
 - For the purposes of section 80A (11) of the Act, it is prescribed as a condition of a development consent for a temporary structure that is used as an entertainment venue, that the temporary structure must comply with Part B1 and NSW Part H102 of Volume One of the Building Code of Australia.
 - (c) This clause does not apply:
 - to the extent to which an exemption is in force under clause 187 or 188, subject to the terms of any condition or requirement referred to in clause 187 (6) or 188 (4), or
 - to the erection of a temporary building, other than a (ii) temporary structure to which subclause (b) applies.
 - In this clause, a reference to the Building Code of Australia is a reference to that Code as in force on the date the application is made for the relevant:
 - development consent, in the case of a temporary structure that is an entertainment venue, or
 - construction certificate, in every other case.

Note: There are no relevant provisions in the Building Code of Australia in respect of temporary structures that are not entertainment venues.





Report of Planning and Economy to the Ordinary Meeting of Council held on Monday 17 October 2016

PE8 - Development Application No.010.2016.00000010.001 - 275 Bargo **Road Bargo**

TTACHMENT 2 – 010.2016.00000010.001 – 17 OCTOBER 2016

WOLLONDILLY SHIRE COUNCIL

Report of Planning and Economy to the Ordinary Meeting of Council held on Monday 18 July 2016

> PE1 - Development Application No. DA010.2016.00000010.001 - 275 Bargo Road, Bargo - Intensive Plant Horticulture.

ERECTION OF SIGNS

- For the purposes of section 80A (11) of the Act, the requirements of subclauses (b) and (c) are prescribed as conditions of a development consent for development that involves any building work, subdivision work or demolition work.
- A sign must be erected in a prominent position on any site on which building work, subdivision work or demolition work is being carried out:
 - showing the name, address and telephone number of the (i) principal certifying authority for the work, and
 - showing the name of the principal contractor (if any) for any building work and a telephone number on which that person may be contacted outside working hours, and
 - stating that unauthorised entry to the work site is prohibited.
- Any such sign is to be maintained while the building work, subdivision work or demolition work is being carried out, but must be removed when the work has been completed.
- This clause does not apply in relation to building work, subdivision work or demolition work that is carried out inside an existing building that does not affect the external walls of the building.
- This clause does not apply in relation to Crown building work that is certified, in accordance with section 109R of the Act, to comply with the technical provisions of the State's building laws.
- This clause applies to a development consent granted before 1 July 2004 only if the building work, subdivision work or demolition work involved had not been commenced by that date.

Note. Principal Certifying Authorities and principal contractors must also ensure that signs required by this clause are erected and maintained (see clause 227A of the Environmental Planning and Assessment Regulation 2000 which currently imposes a maximum penalty of \$1,100).

ADVICES 25.

At all times work is being undertaken within the public road, adequate precautions shall be taken to warn, instruct and guide road users safely around the work site with a minimum of disruption.





Report of Planning and Economy to the Ordinary Meeting of Council held on Monday 17 October 2016

PE8 – Development Application No.010.2016.00000010.001 – 275 Bargo Road Bargo

ATTACHMENT 2 - 010.2016.00000010.001 - 17 OCTOBER 2016

WOLLONDILLY SHIRE COUNCIL

Report of Planning and Economy to the Ordinary Meeting of Council held on Monday 18 July 2016

PE1 – Development Application No. DA010.2016.00000010.001 – 275 Bargo Road, Bargo - Intensive Plant Horticulture.

- (2) During the course of construction, care must be taken to prevent damage to any public utility or other service and the applicant will be held responsible for any damage caused by him or his agents, either directly or indirectly. Any mains, services, poles, surface fittings etc., that require alterations shall be altered at the applicants expense and to the satisfaction of Council and the authority concerned.
- (3) The developer and any contractor or sub-contractor used to carry out any work authorised by or out of this approval on Council owned or controlled land, is to carry the following insurance, copies of which are to be produced to Council upon request:
 - Motor Vehicle Insurance (comprehensive or property damage) for all self propelled plant, as well as valid registration or RMS permit (Including CTP insurance). Primary producer's registration is not registration for use on Public Road construction work.
 - Workers Compensation Insurance.
 - Twenty Million Dollar Public Liability Insurance.
- (4) The following service providers should be contacted before commencement of construction to establish their requirements:
 - Dial before you dig (various services)1100
 - Telstra (telephone) 1 800 810 443
 - Endeavour Energy (electricity) 131 081
 - AGL (gas) 131 245
 - Sydney Water (water & sewer) 132 092.
- (5) This Consent does not permit the commencement of construction unless a Construction Certificate has been issued. For details about obtaining a Construction Certificate contact Council's Building Services Section for building works or Council's Infrastructure Planning Section for subdivision works.
- (6) A defects liability period of twelve (12) months will apply from the date of the issue of the certificate of practical completion by Council or, in the case of a public road, twelve (12) month from the registration of the road as a public road. A 10% maintenance bond or a minimum of \$1,000, whichever is greater, is to be lodged in accordance with Council's construction specification for work that is to become the property of Council.





Report of Planning and Economy to the Ordinary Meeting of Council held on Monday 17 October 2016

PE8 – Development Application No.010.2016.00000010.001 – 275 Bargo Road Bargo

ATTACHMENT 2 - 010.2016.00000010.001 - 17 OCTOBER 2016

WOLLONDILLY SHIRE COUNCIL

Report of Planning and Economy to the Ordinary Meeting of Council held on Monday 18 July 2016

PE1 - Development Application No. DA010.2016.00000010.001 - 275 Bargo Road, Bargo - Intensive Plant Horticulture.



Wollondilly Shire Council

Report of Planning and Economy to the Ordinary Meeting of Council held on Monday 17 October 2016

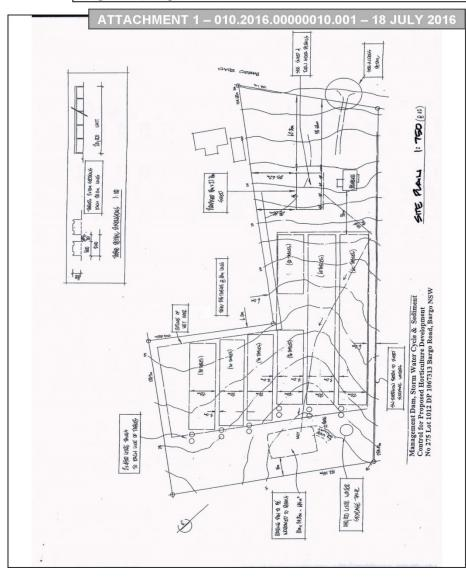
PE8 - Development Application No.010.2016.00000010.001 - 275 Bargo Road Bargo

ATTACHMENT 2 - 010.2016.00000010.001 - 17 OCTOBER 2016

WOLLONDILLY SHIRE COUNCIL

Report of Planning and Economy to the Ordinary Meeting of Council held on Monday 18 July 2016

PE1 - Development Application No. DA010.2016.00000010.001 - 275 Bargo Road, Bargo - Intensive Plant Horticulture.



Wollondilly Shire Council

Report of Planning and Economy to the Ordinary Meeting of Council held on Monday 17 October 2016

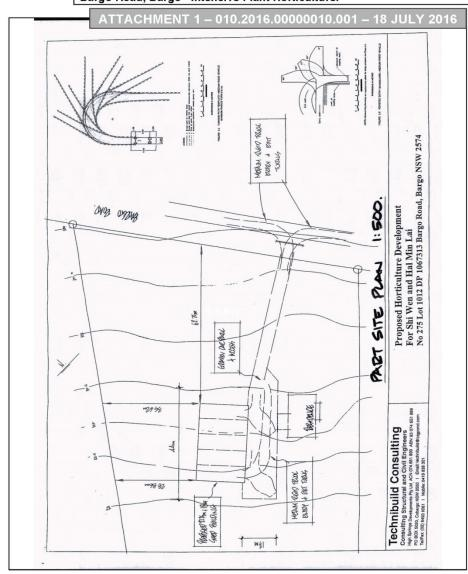
PE8 – Development Application No.010.2016.00000010.001 – 275 Bargo Road Bargo

ATTACHMENT 2 - 010.2016.00000010.001 - 17 OCTOBER 2016

WOLLONDILLY SHIRE COUNCIL

Report of Planning and Economy to the Ordinary Meeting of Council held on Monday 18 July 2016

PE1 - Development Application No. DA010.2016.00000010.001 - 275 Bargo Road, Bargo - Intensive Plant Horticulture.





Report of Planning and Economy to the Ordinary Meeting of Council held on Monday 17 October 2016

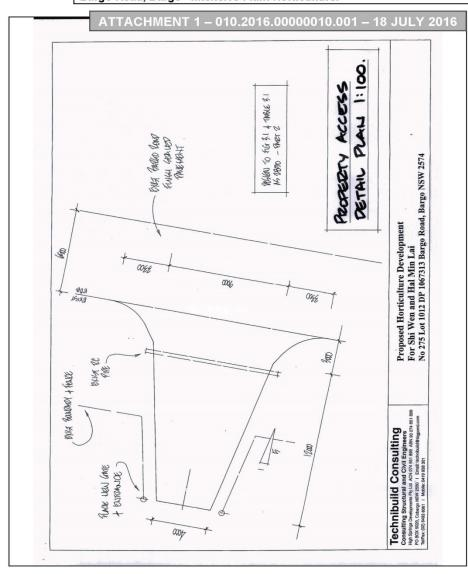
PE8 – Development Application No.010.2016.00000010.001 – 275 Bargo Road Bargo

ATTACHMENT 2 - 010.2016.00000010.001 - 17 OCTOBER 2016

WOLLONDILLY SHIRE COUNCIL

Report of Planning and Economy to the Ordinary Meeting of Council held on Monday 18 July 2016

PE1 - Development Application No. DA010.2016.00000010.001 - 275 Bargo Road, Bargo - Intensive Plant Horticulture.





Report of Planning and Economy to the Ordinary Meeting of Council held on Monday 17 October 2016

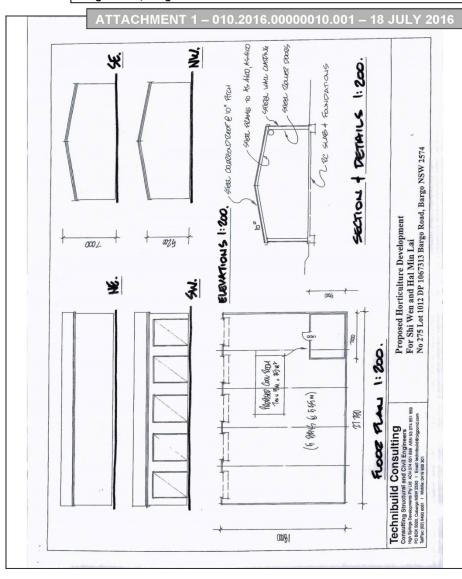
PE8 – Development Application No.010.2016.00000010.001 – 275 Bargo Road Bargo

ATTACHMENT 2 - 010.2016.00000010.001 - 17 OCTOBER 2016

WOLLONDILLY SHIRE COUNCIL

Report of Planning and Economy to the Ordinary Meeting of Council held on Monday 18 July 2016

PE1 - Development Application No. DA010.2016.00000010.001 - 275 Bargo Road, Bargo - Intensive Plant Horticulture.



Wollondilly Shire Council



Report of Planning and Economy to the Ordinary Meeting of Council held on Monday 17 October 2016

PE8 – Development Application No.010.2016.00000010.001 – 275 Bargo Road Bargo

ATTACHMENT 2 - 010.2016.00000010.001 - 17 OCTOBER 2016

WOLLONDILLY SHIRE COUNCIL

Report of Planning and Economy to the Ordinary Meeting of Council held on Monday 18 July 2016

PE1 – Development Application No. DA010.2016.00000010.001 – 275 Bargo Road, Bargo - Intensive Plant Horticulture.

ATTACHMENT 2 - 010.2016.00000010.001 - 18 JULY 2016 Department of **Primary Industries** Water Richard Meares 02 8838 7527 Phone: 02 8838 7527 Email: richard.meares@dpi.nsw.gov.au 10ERM2016/0132 Development Assessment Planter WOLLONDII IV SHIRE COUNZILApril 2016 NO DD 10.2016 10 Wollondilly Shire Council PROF IN PO Box 21 PICTON NSW 2571 Attention: Mr Elliot Western - 2 MAY 7115 AUTH. No. ASSIGNED TO: E. W Dear Elliot,

Re:Integrated Development Referral – General Terms of Approval Development Application 10.2016.10.1
Description of proposed activity: Intensive Plant Horticulture, Erect Packing Shed, Demolish Outbuilding, Enlarge Dam

Site location: Lot 1012 DP1067313, 275 Bargo Road, Bargo NSW 2574

I refer to your recent letter regarding an Integrated Development Application (DA) proposed for the subject property. Attached, please find the DPI Water's General Terms of Approval (GTA) for the water supply options as detailed in the subject DA.

DPI Water has reviewed the DA, which involves the enlargement of an existing dam and has determined that a water supply work and/or use approval and a Water Access Licence (WAL) are required for the proposed dam enlargement.

To correctly authorise the existing and proposed works, the proponent will be required to purchase an entitlement (WAL) from another WAL holder within the Maldon Weir Management Zone of the Upper Nepean and Upstream Warragamba Water Source as outlined in the trading rules within the Water Sharing Plan for the 2011 Greater Metropolitan Region Unregulated Water Sources (attached).

Please note Council's statutory obligations under section 91A(3) of the *Environmental Planning and Assessment Act, 1979* (EPA Act) which requires a consent, granted by a consent authority, to be consistent with the GTA proposed to be granted by the approval body.

If the proposed development is approved by Council, the DPI Water requests that these GTA also be included (in their entirety) in Council's development consent. Please also note the following:

 DPI Water should be notified if any plans or documents are amended and these amendments result in more than minimal change to the proposed development, or any requirements under WMA.

Once notified, DPI Water will ascertain if the amended plans require review or variation/s to the GTA. This requirement applies even if the proposed works are part of Council's proposed consent conditions and do not appear in the original documentation.

Level 11, 10 Valentine Avenue, PARRAMATTA NSW 2150 | Locked Bag 5123, PARRAMATTA NSW 2124 | e water.enquiries@dpi.nsw.gov.au | www.water.nsw.gov.au





Report of Planning and Economy to the Ordinary Meeting of Council held on Monday 17 October 2016

PE8 - Development Application No.010.2016.00000010.001 - 275 Bargo **Road Bargo**

TTACHMENT 2 - 010.2016.00000010.001 - 17 OCTOBER 2016

WOLLONDILLY SHIRE COUNCIL

Report of Planning and Economy to the Ordinary Meeting of Council held on Monday 18 July 2016

> PE1 - Development Application No. DA010.2016.00000010.001 - 275 Bargo Road, Bargo - Intensive Plant Horticulture.

ATTACHMENT 2 - 010.2016.00000010.001



- DPI Water should be notified if Council receives an application to modify the development consent if the modification relates to a matter covered by our GTA. Failure to notify may render the consent invalid.
- DPI Water requests notification of any legal challenge to the consent.

Under section 91A(6) of the EPA Act, Council must provide DPI Water with a copy of any determination/s including refusals.

The attached GTA are not the Water Supply Works Approval, and/or Water Access License. The applicant must apply (to DPI Water) for a Water Supply Works Approval, and/or Water Access Licence after consent has been issued by Council and before the commencement of any works.

Finalisation of any approvals can take up to eight (8) weeks from the date the DPI Water receives all documentation (to its satisfaction). Applicants must complete and submit (to the undersigned) an application form together with any required plans, documents, the appropriate fee and proof of Council's development consent.

For further assistance regarding Water Supply Works Approval and Water Access Licence, please contact Richard Meares on (02) 8838 7527 or richard.meares@dpi.nsw.qov.au

Any potential environmental risks associated with the proposed use and application of pesticides as outlined in the development application would need to be assessed either by the EPA (contact 131 555) or by the Department of Primary Industries Agriculture (contact 1800 808 095) as appropriate.

It should be noted that the Maldon Weir Management Zone has 23 access licences with a combined total volume of 819.0 ML. The proponent will need to demonstrate to DPI Water on how they propose to obtain water entitlement in this management zone.

Yours Sincerely

Wayne Conners

Wayne Conners Senior Water Regulation Officer DPI Water – Hunter Sydney and South Coast

Level 11, 10 Valentine Avenue, PARRAMATTA NSW 2150 | Locked Bag 5123, PARRAMATTA NSW 2124 |







Report of Planning and Economy to the Ordinary Meeting of Council held on Monday 17 October 2016

PE8 - Development Application No.010.2016.00000010.001 - 275 Bargo **Road Bargo**

WOLLONDILLY SHIRE COUNCIL

Report of Planning and Economy to the Ordinary Meeting of Council held on Monday 18 July 2016

> PE1 - Development Application No. DA010.2016.00000010.001 - 275 Bargo Road, Bargo - Intensive Plant Horticulture.

ATTACHMENT 2 - 010.2016.00000010.001 - 18 JUNE 2016



DPI WATER

Our Ref:10 ERM2016/0132 Your Ref: DA10.2016.10.1

Integrated Development Assessment

DPI Water provides the following comments on the above proposal:

Dam Licensing

The proposal includes works subject to the DPI Water's Farm Dams Policy, which became effective on 1/1/99.

Under the policy the Maximum Harvestable Right Dam Capacity (MHRDC) for a particular property is determined by:

Property Area (hectares) X MHRDC Factor = MHRDC (megalitres).

The property area is estimated to be 3.586 hectares.

The property location Lot 1012 DP1067313, 275 Bargo Road, Bargo 2574 corresponds to a MHRDC factor of 0.095 ML/ha.

In this instance therefore the MHRDC = 3.586 x 0.095 =0.34 megalitres.

Any property subdivided prior to 1999 has a harvestable right of 1.0 megalitre

The proposed enlarged dam will have a capacity of 1.069 megalitres. The proposed dam with a capacity of 1.069 megalitres will require licensing as it is above the 0.34 megalitre harvestable right.

As the proposed ponds, together with the existing pond, will exceed the MHRDC by 0.729 ML (Rounded up to 1.0 ML) a Water Supply Works Approval, and Water Access Licence will be required to authorise storage capacity in excess of the Harvestable Right.

The applicant will be required to purchase a WAL to enable them to extract water out of the proposed dam.

Level 11, 10 Valentine Avenue, PARRAMATTA NSW 2150 | Locked Bag 5123, PARRAMATTA NSW 2124 | e water.enquiries@dpl.nsw.gov.au | www.water.nsw.gov.au







Report of Planning and Economy to the Ordinary Meeting of Council held on Monday 17 October 2016

PE8 - Development Application No.010.2016.00000010.001 - 275 Bargo **Road Bargo**

ATTACHMENT 2 - 010.2016.00000010.001 - 17 OCTOBER 2016

WOLLONDILLY SHIRE COUNCIL

Report of Planning and Economy to the Ordinary Meeting of Council held on Monday 18 July 2016

> PE1 - Development Application No. DA010.2016.00000010.001 - 275 Bargo Road, Bargo - Intensive Plant Horticulture.

TTACHMENT 2 – 010.2016.00000010.001 – 18 JUL\

General Terms of Approval

for work requiring a water supply works approval under the Water Management Act 2000

Our Reference:

10ERM2016/0132

File No:

Planning & Economy

Site Address:

Lot 1012 DP1067313 - 275 Bargo Road Bargo 2574

DA Number:

DA-10.2016.10.1 Wollondilly Shire Council

LGA:

- 1. The General Terms of Approval (GTAs) relate to the above development within the proposed development site.
 2. The GTAs do not constitute an approval under the 11.
 3. If the consent authority.
- The GTAs do not constitute an approval under the Water Management Act 2000 (WMA).

- The GTAs do not constitute an approval under the Water Management Act 2000 (WMA).
 If the consent authority determines to grant consent, the GTAs are to form part of the development consent.
 Any amendments to the development application may void these GTAs.
 The consent holder must submit to the DPI Water, a completed application form for a water supply works approval prior to the commencement of any development / works for new or modified dams or ponds that propose to capture more rainfall runoff than the harvestable right associated with the development.
 The application for a water supply works approval is subject to the assessment.
- right associated with the development.

 6. The application for a water supply works approval is subject to the assessment provisions of the Water Management Act 2000, which may take up to 6 months to assess, including public advertisement of the proposal. The consent holder must not construct any water supply works until approval is obtained by DPI Water.

 7. The consent holder must obtain a water access licence to extract water from a water source if the volume of water to be extracted is in excess of the harvestable rights provisions for the development prior to extracting any water from a water source.

 8. Works Approval applications are required to be in accordance with the GTAs.

- Works Approval Application
 9. The consent holder must provide the following with the works approval application:
 (a) A copy of the development consent
- (b) Appropriate fee (to be determined once DA is granted)

Relevant Plans and Documents

- Relevant Plans and Documents

 10. The approval holder must ensure that development / works are completed in accordance with the following drawings and / or documents:

 (a) Jeff Bulfin, Precise Planning. Planning Report. Use of Land for Intensive Plant Agriculture (Horticulture) 275 Bargo Road, Bargo. Prepared December 2015.

 (b) Technibuild Consulting, Consulting Structural and Civil Engineers. High Springs Development Pty Ltd. Proposed Horticulture Development for Shi Wen and Hal Min Lai. No 275 Lot 1012 DP 1067313 Bargo Road, Bargo NSW 2574.

 (c) Technibuild Consulting, Consulting Structural and Civil Engineers. High Springs Development Pty Ltd. Management Dam, Stormwater Cycle & Sediment. Control for Proposed Horticulture Development. Section and Details Scale 1:100. No 275 Lot 1012 DP 1067313 Bargo Road, Bargo NSW 2574.

 (d) Sidney Land Surveyors. Consulting Surveyors. Detail and Topographic Survey. No 275 Bargo Road, Bargo NSW. Drawing No. 150906 Detail. Prepared 1 November 2015.

 (e) Lindy Lean Landscape Architect. HI S Pty Limited Proposed Hydroponic Development Bargo Road, Bargo NSW No 275 Lot 1012 DP 1067313. Landscape Plan L 01 for S & C Hydro Lettuce. Prepared 3 January 2015.

Landscape Plan L 01 for S & C Hydro Lettuce. Prepared 3 January 2015.

Level 11, 10 Valentine Avenue, PARRAMATTA NSW 2150 | Locked Bag 5123, PARRAMATTA NSW 2124 | e water.enquiries@dpi.nsw.gov.au | www.water.nsw.gov.au





Report of Planning and Economy to the Ordinary Meeting of Council held on Monday 17 October 2016

PE8 - Development Application No.010.2016.00000010.001 - 275 Bargo **Road Bargo**

ATTACHMENT 2 - 010.2016.00000010.001 - 17 OCTOBER 2016

WOLLONDILLY SHIRE COUNCIL

Report of Planning and Economy to the Ordinary Meeting of Council held on Monday 18 July 2016

> PE1 - Development Application No. DA010.2016.00000010.001 - 275 Bargo Road, Bargo - Intensive Plant Horticulture.

ATTACHMENT 2 - 010.2016.00000010.001 - 18 JULY 2016

5

- Mandatory conditions

 11. A logbook must be kept and maintained at the authorised work site or on the property for each water supply work authorised by this approval, unless the work is metered and fitted with a data logger.

 12. Any water supply work authorised by this approval must take water in compliance with the conditions of the access licence under which water is being taken.

 13. When a water supply work authorised by this approval is to be abandoned or replaced, the approval holder must contact DPI Water in writing to verify whether the work must be decommissioned. The work is to be decommissioned, unless the approval holder receives notice from the Minister not to do so. Within sixty (60) days of decommissioning, the approval holder must notify DPI Water in writing that the work has been decommissioned.

 14. The completed logbook must be retained for five (5) years from the last date recorded in the logbook.

 15. Once the approval holder becomes aware of a breach of any condition on this approval, the approval holder must notify the Minister as soon as practicable. The Minister must be notified by: A. email: water.enquiries@dpi.nsw.gov.au, or B. telephone: 1800 353 104. Any notification by telephone must also be confirmed in writing within seven (7) business days of the telephone call.

 16. Where a water meter is installed on a water supply work authorised by this approval, the meter reading must be recorded in the logbook before taking water. This reading must be recorded every time water is to be taken.

- Discretionary conditions
 17. The approval holder must make all reasonable efforts not to allow any used water to discharge, by any means including surface or subsurface drains or pipes, into or onto: any adjoining public or crown road; any other person's land; any Crown land; any river, creek
- adjoining public or crown road; any other person's land; any Crown land; any river, creel or watercourse or aquifer.

 18. Any water supply work authorised by this approval used for the purpose of conveying, diverting or storing water must be constructed or installed to allow free passage of floodwaters flowing into or from a river or lake.

 19. The water supply work authorised by this approval must be constructed and maintained in a way that will: A. ensure the work's safe construction and operation, and B. prevent the possibility of damage being caused by the work, or resulting from the work, to any public or private interest.

 20. A. The construction, installation or use of the water supply work authorised by this approval must not cause or increase erosion to the channel or bank of the watercourse. B. If
- approval must not cause or increase erosion to the channel or bank of the watercourse. B. If erosion is observed, the area must be stabilised with grass cover, stone pitching or any other material that will prevent any further occurrence of erosion.

 21. The location of the dam as shown on a plan retained in the office of DPI Water shall not
- be altered. Please be advised that any installation of an additional dam and/or enlargement of an existing dam may require further local council approval and/or an amended licence from DPI Water.

- Advisory Notes

 1. For the purpose of the GTAs, the term 'consent holder' refers to the applicant for the integrated development application.

 2. A works approval will not give the holder the right to use and occupy any land without
- the consent of the registered owner/s of the property.

 3. A works approval will not relieve the approval holder of any obligations or requirements of any other acts, regulations, planning instruments or Australian standard.

Level 11, 10 Valentine Avenue, PARRAMATTA NSW 2150 | Locked Bag 5123, PARRAMATTA NSW 2124 |





